







GENERAL DESCRIPTION

OF THE

SEVERAL DISTRICTS, &c.,

LN

MALWA,

SURVEYED IN YEARS 1860 TO 1864,

BY

MAJOR R. BAIGRIE,

ASSIST. QUARTERMASTER GENERAL,

AND

THE ESTABLISHMENT OF GUIDES UNDER HIM.

(26)

Bomban:

PRINTED AT THE
EDUCATION SOCIETY'S PRESS, BYCULLA

1868.



SE

INDEX TO THROUGH ROUTES.

Dhar to Soosne	er								No.	7
Mhow to Alote		**					и •			4
A						• • •		,,,	22	3
, Bursu									17	5
A 4 1 1 1 1 1 1 1 1 1 1 1 1 1 1 1 1 1 1	poor (Raipoor								23	6
Samuel					1				12	1
" Sindw							-11		2.5	2
,,			100	delin	Sell 1		414		2.0	~
		1	1		111					
	INDE	X TO	CI	SUCC	DO	TITE	2			00
		X I.	<i>y</i> C1	CODS	110	UIL	Β.			
Agra-Burkhera	47								No.	110
Alote to Augur				**					11	65
Ashta to Burnug	, ,			24	**	**			5 2	51
,, Bursud	1 - 1				**		**		**	67
,, Nimaw			* *					• •	91	12
,, Shajap				**	2 0		* *		37	59
,, Tullain		# 7	• •						23	66
Asseergurh to M				• •		* *	4.5	4 +	2.2	31
Augur to Mehidi						**			27	40
" Sarung		• •							23	63
" Shajapo		* *	• •	• •		• •		**	22	58
Bhilsa to Barkut		**	• •	• •	* *	**	* *		-34	6
.,	um Ford	• •	••				**	100	- 12	5
77	ria Amedpoor				• •		• •	**	10	102
	gabad Ford of the	a. Vonles	ه ه م آم آم	• •					29	8
31	via Khurwae					* *	* *	••	9,9	4
Bhilwannie to Se			• •		* *		**	* *	33	95
Bhopal to Barree		rpar			* *			* *	33	96 7
	ngabad				• •	* *	• •	• •	11	9
	npoor					• •	**		**	10
767	gurh				**	4.4			10	71
,, Tullain							**		27	70
"	ra via Bairse						1		30	92
Bhopawur to Bur		. 4							10	45
	culda							**	10	19
	ota Oodeypoo								30	29
**	lam .								22	42
Boorhanpoor to									22	32
Bundraota to Gu		Oode						4.1	73	106
	rrispoor viâ I								27	109
Burnuggur to Oo									27	49
Bursad to Sindor	,								,,	75
Chapeyra to Saru	ngpoor			4.1					"	64
Chopra (Khande	ish) to Mund	leisir							,,	33
Dehgaum to Sew	ass viâ Ghurr	ee							,,	87
Dhar to Burnugg	ur					14		4.0	2)	43
" Khull "					4+					17
" Munnaw	ar ,.								7	18



iv

INDEX TO CROSS ROUTES.

~	
COT	
	1

Dilatoona to oanj	**	• •	4.5		110.	27
Donad to Diopartal state and a	> 4	* *	* *		71	26
11 Indianate and and	• •	• •		• •	91	25
37			**	* *	57	23
	150	• •	, .	••	37	91
Doorana to Disastoria to Designation	* *		- 11		23	90
Garrispoor to Bilwaunie	8.5	**	**	• •	27	94
" Gurree via Sehode,	1.5	* *	* *		57	103
Outil Daggood to Court to bear		15	**	**	11	113
			**	* *	22	108
,, Raatgurh via Teonda	• •	10	**		37	112
" Seronge via Hurgunakheree		• •	••		39	-57
Hatka Peeplia to Soojawulpoor	**				"	15
Indore to Bukkutgurh	**	• •	* *		21	46
" Deypalpoor	* 1				21	24
Jabbooa to Banswarra via Thaundla and Khooshalg		• •			99	28
SHAHORE TO TERRITIE CHE INCOME	 Ja		• •		11	39
Julgoond (in Khandeish) to Bowtee on the Nerbud		••			,,,	48
antecarroac to trojem		4.4			. 11	107
Korwace (near Seronge) to Oodeypoor	••	**			22	81
Mohotee to Donegurh vid Tukhraoda	••	• •			"	44
Mhow to Bhopawur	• •	• •			25	16
" Mundlesir		**				76
Mogul Suraye to Bursad	47	* *	11		33	116
" " Mullahargurh	**				22	93
Moogahleea to Bhilsa via Goonga and Khamkhera		11			37	30
Mohta Ghaut (Meil Ghaut) to Burwaunie	**	**			23	35
Newallee Ghaut to Burwaunie	**	**			2)	34
, Rajpoor					53	74
Nursingurh to Agra-Burkhera					29	72
Beowra	• •				21	20
Oodeypoor (Rajpootana) to Doongurpoor	**				22	84
, (near Seronge) to Raatgurh					3.3	21
,, (Rajpootina) to Satounian	6.4				22	117
, (near Seronge) to Seronge	* 1				17	85
,, (near Seronge) to Sewass via Teonda	**				"	41
Oojein to Soojawulpoor	4.0				22	105
Peepulkhera to Gunj Bassoda					39	13
C : '					"	52
7					27	14
Raiseen to Gunj Bassoda viá Audia					71	101
C 11 14 N					22	104
C1 1 1 24 D1.3					,,,	100
			. 1		33	50
Rangoor to Agra-Burkhera via Lehteri					33	83
Rutlam to Mehidpoor					22	47
Saloombur to Khairwarra					37	22
Sarungpoor to Nursingurh					22	69
Damagunh					33	50
Saugor to Hoosungabad		11.79			33	13
Seermow to Petrora					,,,	1 2
T'					97	
Dant-unh	4.1				,,	.98
C 1 . D					,,	65
D .1					94	61
Populithons and the Narhudda				22	-	1)
" reeparatione and the Herbadda						



SIL

INDEX TO CROSS	BOTTTES

Schore to Shajapoor	4.4			No.	60
Seronge to Bhabsone	100	4.4		19	114
Bursud vid Anundpoor		8774.		33	77
" Bursad vid Issurwass and Jamnair				23	80
Jeerapoor		4 +		22	111
" Nyakilla (Muxoodungurh) viâ Issurwass.				27	79
" Mullahargurh viá Deypunakhera	4 =			39	115
Sindora via Lehteri	2.4			99	73
" , via Jooker and Kotra				12	78
Rampoor via Dewpoor		* *		59	82
Sewass to Bandraota vid Jheella	* *		* *	12	86
" Schode vid Goonota	* *			39	89
Seermow				,,,	97
Shajapoor to Mehidpoor		4.6		31	54
" Oojein via Turrana				9.9	53
Sonekutch		4.4		39	55
Sodhurpoor to Raatguth via Sewass				22	88
Soojawulpoor to Sarungpoor	* *			19	61
Toorun Mull to Burwaunie viá Badul				37	36
Burwaunie viá Bocrat				2.3	38
4 3/1 7/ 1		4.1		7.1	37



REPORT

ON THE

PORTIONS OF CENTRAL INDIA AND RAJPOOTANA. Surveyed during the Seasons 1860-64.

From Major Baigrie,
Assistant Quarter Master General,
To the Quarter Master General

of the Army,

Sm,—I have the honour to submit the following notes on the portions of Central India and Rajpootana surveyed under my superintendence, by the Guides of the Quarter Master General's Department, during the seasons 1860-64. They are accompanied by a Map, Tables of Routes, Schedule of Passes through the Vindya Range, Tables of Fords across the "Nerbudda," "Taptee," "Mhye," "Chumbul," "Sipra," "Kalee Sind," "Parbuttee," "and "Betwa" Rivers, &c.

Such plans as I was able to obtain of each Fort in that country, with a short description of each, also accompanies the Report.

The map, which is on a scale of four miles to an inch, is compiled from the Field Books of the different Guides employed, and is corrected on points of the Trigonometrical Survey of India.

As this map is composed of thirty-six separate portions of survey joined together, those portions being executed with prismatic compass and chain, (seven of them with perambulator,) and without any triangulation, there is necessarily a certain amount of error, but I have corrected it as much as possible on the trigonometrical points, and have distributed the different errors in such a manner, that I trust the map will be found sufficiently accurate for



the Military purposes for which the survey was undertaken.

I have attached to the plan a memorandum of the several places where such distribution of error has taken place, &c.

I have endeavoured in my Report to give all such general information regarding the country as could be required for Military purposes, and I would here note one or two points which might be found useful.

- 1. As a rule, all towns and villages in Rajpootana and Central India are connected with one another by a cart-track of some sort, passable for Artillery.
- 2. As a rule, such cart-tracks are impassable in wet weather, either on account of the deep black soil of which the country is generally composed, or on account of the swollen torrents which all rivers and streams become after heavy rain.
- 3. The river "Nerbudda" is never pass able except by boat between the setting in of the rains and the middle of October; none of the other rivers, so far as they come into this Report, can be laid down as impassable in the rainy season,—all depending on the weather.
- 4. No boats are procurable, as a rule, for crossing rivers in the rains, except on the "Nerbudda;" at some few fords on the other rivers one boat of some sort exists. (Vide Routes.)
- 5. Cart and pack bullock carriage is procurable in most places; camels are procurable only at Indore, and there only in limited quantity.
- 6. Supplies are generally abundant in the plains, and scarce in the hilly tracts.
- 7. Should more minute information be required on any of the subjects embodied in this Report and its accompaniments, I am able to supply it from my personal acquaintance with the country reported on.

I have the honour to be, &c.

R. BAIGRIE, Major,

Assist, Quarter Master General, M. D. A.



REPORT.

The tract of Country under report lies between "Oodeyfoor," "Saloombur," "Mundesore," "Augur," "Bursud," and "Malargurh," on the North; "Raatgurh," "Seermow," and "Timmerown" on the East; "Hooshungabad," "Chandgurh," "Meilghat," "Edlabad," and "Toorun Mull," on the South; and "Haump," "Jallode," and "Kairwarra," on the West.

This portion of India is so large and irregular in shape, its nature so varied, consisting as it does, alternately, of wastes of thickly wooded mountains, and vast cultivated plains, and the different Native States are so mixed up together, that it would be difficult to give a description of it, as a whole, with sufficient clearness to be of much service to a General Officer unacquainted with the country, undertaking field operations in it.

I therefore purpose, after making a few remarks on the general military features of the country, to give a more detailed description of each section, between points noted on the margin, and referring, should more minute information be required, to the schedules and tables attached to this Report.

The chief features of interest, in a military point of view, in the country enclosed by the places above mentioned are the 'VINDYA" and "SAATPOORA" Ranges of Mountains, the Rivers "Nerbudda," Taptee," "Chumbul," "Mhye," "Kalee Sind," and "Parbuttee," and the wild jungles of "Banswarha," "Saloombur," "Seronge," and "Burwaunie," with the Hill Forts which are thinly scattered over that country.

The "Vindyas" form part of a Range which runs from the Ganges at Mirzapoor to Baroda. The portion of the Range with which we have now to deal is for the most part merely the edge of the Malwa Plateau (Malwa meaning upper).

VINDYA RANGE.



The north side is very slightly elevated above the adjoining plain, except where a few detached peaks occur, whilst the south side is a continuous, steep, and generally rocky descent into the Nerbudda Valley, varying from three or four hundred to over a thousand feet.

The southern face is, in all its length, covered with thick jungle, which extends often for long distances into the lower plain, the north side is generally more open and in some places cultivated quite up to the edge.

Commencing at "Tanda" near "Saugor," and proceeding west as far "Barree," the Range varies from five to eight hundred feet above the "Nerbudda" Valley, it is for the most part rocky, and covered with thick jungle. The Range is crossed from "Tanda" to "Barree" by Passes, as in Nos. 1 to 15 of Schedule attached; the three best of those are the "Rajgattee" Pass from "Degaum" to "Bumoree," the Pass leading from "Chinepoor" to "Mehilpoor," and the "Barree" l'ass leading to "Bhopal" and "Bhilsa."

Tantia Topee chose the foremost of these Passes in his flight southwards in 1858, both on account of its being easy, and its leading directly to the carliest ford of the "Nerbudda" at "Patrora."

At "Barree" there is an opening in the "Vindya" Range, through which flows the "Barna" River, and roads lead through it to "Bhopal," "Bhilsa," and the Hill Forts of "Raiseen" and "Chokigurh."

. There is a very large grain traffic from "Barree" to "Bhopal," &c., by this Pass.

From "Barree" to "Hooshungabad" the Range is high, and on the south side very steep, with a continuous ridge of basaltic rock at the top. In this distance it is crossed by several paths (15 to 20 of Schedule), but none of them are passable for wheeled carriages or laden camels. The "Hooshungabad" Ghaut is a long winding ascent of easy gradient, but rocky and

FROM "TANDA" TO "BARREE."

From "Barree" to "Hooshungabad."



difficult for carts and guns; the 2nd Brigade Central India Field Force had much difficulty with their baggage on this Ghaut in 1857. To the north of this portion of the Range is a wild and hilly district, thinly inhabited.

On the south side of the Range from "Seermow" to "Hooshungabad" the country is generally a rich plain of cultivation with numerous villages and good fair weather roads across it, leading to the different fords of the "Nerbudda."

From "Hooshungabad" to the "Koolar' River the hills are about 500 to 600 feet above the valley, not so steep as to the east of "Hooshungabad," but they are covered with very thick jungle, which extends nearly to the "Nerbudda."

About 12 miles from "Hooshungabad," and situated on a precipitons spur jutting out from the main range, is the hill fort of "Goonoorgurh." The spur is cut across at its narrowest part by a deep ditch, and this part is very strongly defended. Some of the walls and inside buildings are now in a ruinous condition, but, as is the case with most Indian hill forts, the position is strong in its height over the surrounding country, and the several tiers of scarp rock which encircle the hill, and it is well supplied with water. A Garrison of "Bhopai" troops is always kept in "Goonoorgurh." (Vide Forts.)

A cross range of hills breaks off from "Goonoorgurh" to "Bhopal," which has only one practicable cart track across it (from "Shumsgurh" to "Dheep").

The River "Betwa" takes its rise in this cross Range, near "Shumsgurh."

Between "Hooshungabad" and the "Koolar" River the Range is crossed by roads and paths, as from 20 to 25 of Schedule.

The best pass is one leading from "Goonoorgurh" to "Bhopal" vid "Dheep."

From the "Koolar" River to "Rolagaum" the Range becomes much lower, and is broken up into easy spurs which run for

FROM "HOOSHUNGARAD" TO THE "KOOLAR" RIVER.

"GOONDORGURH" FORT.

FROM THE "KOOLAR" RIVER TO



some distance into the lower plain, it is crossed in the above distance by Nos. 25 to 34 of Schedule. The best Roads are Nos. 25, 27, 28, and 29, and lead from "Sehore" and "Bhopal" to "Hurda" and "Sewnee," these would, with slight repairs, serve as valuable feeders to the "Jubbulpoor" Railway.

The country on both the north and south sides of the Range is alternately cultivation and scrub jungle.

From "Rolagaum" to "Simrole" the hills are rugged and steep, with a height of about 500 to 600 feet, and covered with thick jungle. Betweenthe hills and the "Nerbudda" there lies a wild waste of hill and ungle, thinly inhabited, and very unhealthy, except during the months of Apriland May. This portion of jungle is traversed by three pretty fair Roads, from "Oonchod" to "Nimawur," from "Baugly" to Jogeegurh, and "Peepulda" to "Bukkutgurh."

The north side of the Range is generally open and cultivated.

From "Rolagaum" to "Simrole" the "Vindyas" are crossed by Passes 35 to 48 of Schedule. The best are the "Duntalao" and "Peepulda" Ghauts; by the former there is a large traffic in grain and wood from "Hurda" and "Hooshungabad" towards Indore.

Between these marginal points the Ghauts attain their greatest height (1,000 to 1,200 feet). They are very steep and rocky, and broken ground and thick jungle extend into both the upper and lower plain for several miles.

Three good made Ghauts cross the Range

- 1. The "Simrole" or "Baighaut" on the "Mhow" and "Asseergurh" Road.
 - 2. The "Jam Ghaut" on the "Mund-laisir" Road.
- 3. The "Goojree" or "Kilner's" Ghaut on the Bombay and Agra Road.

Since this survey has been made, a new Ghaut has been constructed, leading from "Goojree" to "Dhar." From "Rolagaum" to "Simrole" Ohaut.

FROM "SIMROLE" TO "GOOJREE."



FROM "GODJREE" TO "TANDA."

MANDOO.

Besides these four made roads there are several cattle tracks. (Vide Schedule 48 to 55.)

From "Goojree" to "Tanda" the hills are steep, intricate, and covered with junglee. Immediately to the west of the "Agra" and "Bombay" Road, and on an extensive plateau jutting out from the main Range, stand the ruins of the ancient City of "Mandoo."

This plateau is 5 or 6 miles long and 1½ to 2 broad, and is separated from the Range of the Vindyas by deep and precipitous valleys, except at one point, which is strongly defended by a massive gateway and bastions.

The hill is also fortified at all points where there is any break in the line of scarp rock by which the plateau is surmounted.

"Mandoo" abounds with tanks and reservoirs of water, and is in every way a strong position.

In the days of Mahomedan power this was the seat of the Government of "Malwa," and "Mandoo" was then a place of so much importance that an Ambassador from the Court of King James the 1st of England visited it.

The ruins are now fast crumbling away and but a small portion is inhabited.

From "Goojree" to "Tanda" the Range is crossed by Passes 56 to 62 of Schedule.

The only good Ghauts are that from "Munuawar" to "Dhar" and "Amjeerah" and the "Tanda" Pass, the others are all foot or cattle tracks.

From "Tanda" the Vindyas become lower, and almost cease to bear the character of a Range, but at "Banbra" they resume their rugged character in the mass of tangled and thickly wooded hills known as the "Rutton Mull" mountain. From this point the "Vindyas" break into the mass of intricate and densely wooded hills known as the "Barrea" jungles, of bad repute, both as to the deadly nature of their climate and the lawless "Naikra" Bheels who inhabit



them The "Vindya" range finally terminates in the coble mountain of "Powagurh" near "Baroda.

The "Saatpoora" Range forms the water shed between the Valleys of the "Nerbudda" and "Taptee," as well as the Northern boundary of "Khaudeish," and extends from "Rajpeepla," near "Surat," to "Baitool," in the Madras Presidency, but it is only west of "Assecrgurh" that the hills are of any great height.

The portion of the Range from "Akvani" to the "Sindwa" Road varies from 2,000 to 600 feet above the "Khandeish" plain, and it is in most parts very steep and precipitous.

The country on the north side of this portion is a singularly wild and desolate waste of unhealthy jungle and hills, with few inhabitants, and those of a very lawless type. On the south side is a belt of jungle from 10 to 20 miles wide, gradually becoming more open towards the River "Taptee"; this latter tract was at one time populous and cultivated, but from the harrassing incursions of Bheels, and other plunderers during the Pindarce war, and from a succession of famine years soon afterwards, it became deserted, overgrown with jungle, and very unhealthy, but of late years settlers are encouraged by Government, and the tract is gradually being cleared and re-peopled.

About 30 miles north of the town of "Shada," and situated amongst the "Saat-poora" hills, lies the elevated platean of "Toorun Mull," which, from its extent, its fine climate, height above the sea (3,500 to 4,000 feet), its abundant supply of water, and many other advantages, seems admirably suited for a sanitary station.

In the days of the Shepherd Kings, this plateau was strongly fortified, and must have been considered a place of much importance, judging from the extent of ruined fortifications which cover the hill.

In the distance between "Akrani" and "Sindwah" the "Newalice" Ghaut is the

THE "SAATPOORA" RANGE.

FROM "ARRANI" TO THE "SINDWAH"

"TOORUN MULL."





only one by which guns and carts can be taken across the Range, and it is stony and bad.

There are several bullock tracks, but all difficult for laden camels, both on account of their steepness, and the thick bamboo which interlaces itself over the Road. (Victe 1 to 7 of Schedule of Passes.)

The "Sindwah" Ghaut is a well constructed pass over the "Saatpooras," on the "Bombay" and "Agra" Road.

This road is dangerous for Europeans from July to the end of January, owing to extreme unhealthiness of the jungles between "Seerpoor" and the "Nerbudda,"

"Palusnair" at the foot of the Ghaut ought especially to be avoided, as at all seasons sickness of epidemic or other form prevails there.

From the "Sindwah" Ghaut to the "Dow-lee" Pass, north of "Chopra," the Range is high and steep, and the country both to the north and south wild, thickly wooded and unhealthy.

From the "Dowlee" Pass the "Saatpooras" throw out two smaller Ranges, one of which runs in a northwesterly direction to the "Nurbudda" at "Burwaunie," the other runs in a direction parallel to the main Range towards "Seerpoor."

The space between the "Scerpoor" Range and the "Saatpooras" is a deserted waste of jungle and low hills.

The "Burwaunie" Range encloses the wild country along the "Goi" River. Situated on a commanding position in this Range lies the Fort of 'Beejagurh." In the days of Mahommedan power this was a strong and important Fortress, overawing "Khandeish" and "Nimar."

Though in ruins, Beejagurh is still strong from position, and abundance of good water.

Between "Sindwah" and the "Dowlee" Pass there are several foot-paths, but only passable for lightly laden bullocks, and, with difficulty, led horses.

"SINDWAH" GRAUT TO THE "DOWLEE"



"Dowlee" Pass is a rough and worn out cart track, practicable, with slight repairs, for guns and cart carriage.

Before the construction of the "Agra" Roas this was the main traffic line from "Khan deish" to "Indore" and "Malwa" via "Kurgoond," but the road has now become much worn and cut up, chiefly by dragging wood for Railway purposes.

From the "Dowlee Ghaut" to "Asseer-gurh" the "Saatpoora" Hills are high and steep, and are crossed by no road fit for any thing but lightly laden bullocks.

North of this portion of the Range the country is very wild and hilly. On the south side is the open and cultivated plain of "Khandeish."

The Hill Fort of "Poonalagurh" lies about 16 miles to the north of "Yawul It is placed on the summit of a very incacessible peak, and must have been very stroing in its day, but the water tanks are now in ruins, and the place is quite untenable.

Inside the "Saatpoora" hills, opposite "Ravere" is the "Paltuppa," once populous, but now a waste of jungle, too unhealthy even for Bheels to live in.

East of "Asseergurh," as far as the place marked in most maps, as the "Meil Ghaut," the hills are lower and more undulating, but are covered with thick jungle, which extends as far as the "Taptee" on the south, and for a considerable distance into the plain on the north side.

Between "Asseergurh" and "MeilGhaut" the Range is crossed by roads, 10 to 16 of Schedule, besides numerous foot paths. Tantia Topce's army crossed the Range at "Sendwal" on its march from "Baitool" to "Burwannie" in 1858.

The "Scndwal" road is repaired annually by the Political authorities of "Nimar," and leads from the timber country along the "Taptee" to "Peeplode" and "Khundwah." "DOWLER" PASS TO "ASSEERGURH."

"Asseercura" to "Meil Guart."





THE "NERBUDDA" RIVER.

FROM "TIMMEROWN" TO "CHEECHLY."

East of "Meil Ghaut" the Range breaks up into a mass of wild and thickly wooded

The "Nerbudda" River rises about 100 miles east of "Jubbulpoor," and falls into the Gulf of "Cambay" after running a course of about 700 miles. The "Nerbudda," except here and there for a few miles, is quite unnavigable for any description of boat or vessel, owing to its numerous rapids and rocky bed; nor could, as far as I can see, any amount of labour ever render it navigable. In the fair season the "Nerbudda" is fordable at every few miles according to the season of the year, but after the 15th of June it is only passable by boat.

From "Timmerown" (south of "Saugor") to "Cheechly," the bed of the "Nerbudda" is generally sandy, with steep clay banks; it flows through an open and highly cultivated plain, the chief grain country of Central India, and there are numerous villages along its banks.

There are a few boats procurable for crossing during the rains, and fords are numerous during the dry season. (Vide Schedule of Fords 1 to 40.)

The earliest ford east of "Hoosungabad" is at "Patrora," and is known by that name on both sides ; it is on the road from "Futtehpoor" to Upper India, and is passable for camels and horses in the end of October. It was much used by the Pindarries in their day; and in October 1858, it being the only ford passable at the time, was chosen by Tantia Topce in his rapid flight to Baitool. In the above mentioned portion of the river, the bed is liable to change, as the sand is shifting, and I found a considerable difference between the present state of some of the fords, and that when the Madras Route Book was framed.

From Cheechly to "Nimawur" River retains much the same character. but the fords are not so numerous, and the country on both sides is not so open. (Vide Schedule 41 to 63.)

" CHERCHLY" TO "NIMAWUR."



From "Nimawur" to "Burwaye" the character of the "Nerbudda" completely changes. The bed becomes rocky, with alternate rapids, and long deep reaches. The country along both sides changes from plain to wild and thickly wooded hills. In this distance the River is crossed by fords and ferries as in 64 to 80 of Schedule. Boats are numerous.

At "Burwaye" ("Kheir Ghaut") there is a steam ferry in the rains, and a trestle bridge is erected annually by the Political authorities of "Nimar" about the beginning of December, and removed again by the 3rd or 4th of June.

From "Burwaye" to "Khull" ("Ackbarpoor") the "Nerbudda" flows through a flat plain, more or less cultivated, but good fords are not numerous. (Vide 81 to 88.)

At "Khull" ("Acbarpoor") there is a trestle bridge erected, similar to that at "Burwaye," and for the same period annually.

From "Khull" to "Burwaunie" the fords are not numerous, but ferries exist every mile or two, generally provided with one good boat, and several canoes. (Vide 88 to 103.)

There is a good ford at "Burwaunie," passable in March for wheeled carriage, and in December for horses and camels.

Tantia Topee recrossed the "Nerbudda" by this ford in December 1858.

Proceeding west from "Burwaunie," as far as "Haump," the "Nerbudda" rushes along amidst rocks and mountains of savage wildness. There are no fords fit for any thing but foot passengers or laden mules, but this does not much matter, owing to the wild and impracticable nature of the country along both banks, which seldom admits of any approach to the river.

Fifteen miles west of "Burwaume" the "Nerbudda" appears to have cut a passage through one of the cross spurs of the "Saatpooras," and the River tosses itself along between high basaltic rock, and in the hot season the stream is so narrow as quite to

"NIMAWUR" TO "BURWAYF."

"BURWAYE" TO "KHULL"

"KHULL" 10 "BURWAUNIE."

"BURWAUNIE" TO "HAUMP."





justify the name given to the place—the "Hurrun Pal" or Decr's leap.

West of "Hamp" the river retains its wild character for many miles.

The portion of the River Taptee with which we have to deal at present is that between "Edulabad" and the "Mohta" Ghaut (6 miles to the cast of the place marked on most maps as the "Meil Ghaut").

From "Edulabad" to "Boorhanpoor" the river flows through a flat and richly cultivated plain. The banks are generally high and cut up into ravines.

Fords exist as in Schedule 19 to 8.

East of "Boorhanpoor" the "Taptee" runs through a wild and thinly peopled district. The general character of the river here is rocky, with long and deep reaches.

The country for 20 to 30 miles on either side of the river is hilly, with very thick jungle and extremely unhealthy.

In the fair season the "Taptee" can be crossed by foot passengers at very many places, but fords suitable to cart carriage are not num rous, owing more to the badness of the approaches to the river, than to the depth of the stream.

The Tapteeis, as a rule, unfordable in the rainy season, but it cannot be laid down as impassable in the rains from "Edulabad" upwards. (Vide Schedule of Fords No. 1 to 19.)

Tantia Topee crossed the river at the "Mohta" Ghant in his march from "Baitool" to "Burwaunie" in 1858.

The River "Mhye" rises near the edge of the "Vindya" Range at "Bhopawur," flows in a northerly direction to some distance beyond "Banswarra," and then sweeps round in a south-westerly direction, and falls into the Gulf of "Cambay."

In the dry season there is no great flow of water in the "Mhyc," and it can be crossed almost at any point by foot passen-

THE " TAPTEE " RIVER.

THE "MHYE" RIVER

are pretty numerous, in the rainy season the river is subject to very heavy floods, and has always a considerable body of water.

It is, however, at this season, frequently fordable when little rain has fallen.

There are no boats procurable for crossing in the monsoon, as there is little or no traffic on the roads in this part of the country, at that season.

The River "Chumbul," with its tributaries the "Sipra," the "Kalee Sind," the "Newaj," and "Parbuttee" all take their rise near the edge of the "Vindya" Range, and flow in a north-easterly direction. The "Chumbul" is not, as far as I have to report on it, of any size, but further down, after it has been joined by several of its tributaries, it is a large and formidable stream.

The portion of Rajpootana lying between the points noted in the margin is singularly wild and mountainous, and, except in the larger towns, it is inhabited by a very lawless and turbulent race of Bheels, who are barely nuder the control of their Feudatory Chiefs, and are, from their extreme poverty, driven to a life of plunder.

The chief mountain ranges in the above district are, a wild mass of steep detached peaks running from "Doongurpoor" to "Oodeypoor," and a high continuous range running from Oodeypoor by the "Dabur" lake to "Saloombur" and "Duryawud."

Both these Ranges are steep, intricate, and very thickly wooded.

Besides these, there are innumerable smaller detached Ranges and Peaks, particularly to the north and east of "Saloombur," which, combined with the want of roads, make this a particularly difficult country for military operations.

A remarkable feature in this country is the "Dabur" Lake, which is of great size, and picturesque beauty. It is formed by THE "CHUMBUL" RIVER.

TRACT OF COUNTRY LAING BETWEEN THE "MEYE," "DOORGUEFOOR," "KAIR-WARRA," "COOLEYPOOR," AND "DURVA-WUD,"

MOUNTAINS.

" DABUR" LAKE.



building a handsome marble bund across a narrow gorge in the "Saloombur" and "Oodeypoor" Range; thus forming a lake about 30 miles in circumference in the dry season.

There is a high, and precipitous range of hills on the south side, and cultivation on the west, north, and east sides.

The chief cities and towns in the tract under report are "Oodeypoor," "Doongurpoor," "Saloombur," "Saugwarra," "Korabur," and "Duryawud."

Oodeypoor is a large and populous city, built on a lake of the same name; the town which has the Rana's palace inside, is defended by a high and strong wall, and by a system of detached forts, several hundred yards beyond the walls. The city is commanded by a steep hill on the south-east side.

The British Residency is about a mile to the north of the city.

"Oodeypoor" is approached by cart tracks from "Neemuch," "Guzerat," "Kairwarra," "Korabur," and "Saloombur." (Vide Table of Routes.)

There is a strong fortified pass on the Neemuch Road, which would require looking after in event of field operations near Oodeypoor.

Doongurpoor is a considerable town, and the capital of the "Doongurpoor" Rajah. It is surrounded by hills, all of which are more or less fortified, and command the town on every side; on the south side of the town, and rising over it about 500 feet, there is a very steep hill, strongly fortified, and mounting a few guns. I was not permitted to make a survey of this Fort, but the most assailable part is the south-east corner, where the walls are old and crumbling away, and they can be approached from the neighbouring hills.

There is a lake on the north side of "Doongurpoor," from which the town is supplied with water, and the encamping ground is to the north west, on the "Kairwarra" road.

CITIES AND TOWN.

" CODEYPOOR"

" Doonge RPOOR!

dabad and Deesa, by good cart tracks, vid "Morassa," "Eedur" and also from Banswarra via Saugwarra. From "Oodeypoor," vid "Kairwarra," and from "Saloombur" vid Bunkora" by an indifferent cart track.

"Saloombur" is a walled town of considerable size, with a well supplied bazaar. There is a high peak on the north side of the town which is fortified, and completely commands it, and the "Oodcypoor" and "Neemuch" road. (Vide Forts.)

There are confined eventping grounds both on the north and south sides of "Salcombur," that on the south is the better one, but would not be easily reached from "Neemuch" were the "Salcombur" people inclined to resist.

"Saloombur" is surrounded by a very difficult country, composed of numerous ranges of hills all covered with thick jungle.

One of the chief causes of the defiant attitude assumed by the "Saloombur" Chiefs of late years, is their belief in the strength of the surrounding country, and the difficulty of approach.

The roads leading to "Saloombur" are all bad, but there are three by which guns and wheeled carriages can be taken with a little assistance from working parties:—

- 1. From Oodeypoor or "Neemuch," vii "Korabur."
- From "Banswarra" viá "Saugwarra."
- 3. From Doongurpoor or "Kairwarra," nia "Bunkora."

There are numerous cattle tracks through the hills, from Oodeypoor, from "Kairwarra," from "Bauswarra," and from "Duryaward,"

"Saugvarra" is a small town on the "Bauswarra" and "Doongurpoor" road. It has only 20 shops, but supplies are procurable to a considerable extent.

SALOOMBUR

"SAUGWARRA."



"KORABUR"

"DURYAWUD"

RIVERS "MHYE" AND "SONE"

ROUTES.



"Korabur" is a small town on the "Oodcypoor" and "Saloombur" road, important only because it is the residence of a Chief who is generally of one mind with the Thakoor of "Saloombur," and in its being a halting place on the "Oodeypoor" and "Saloombur" road.

"Korabur" is embedded amongst low hills, has a small fort or "Gurree," and is supplied from 15 shops.

"Duryawud" is a small town, the residence of the Rajah or Thakoor of that name. It is surrounded by a wild and hilly country, and is not approachable for wheeled carriages from any side.

There are 80 shops, and a fair amount of supplies.

The "Mhye" and its chief tributary the "Sone" are the only rivers of any size in the country now being described. In the dry season they are fordable for horsemen or camel carriage at many points, a crossing place being more dependent on the nature of the road leading to the rivers than on the depth of water. In the rains they are both formidable streams. (Vide Routes.)

The following is a list of the principal roads which traverse the country enclosed between the "Mhye" and "Oodeypoor," simply stating the nature of road and country through which it passes. Full particulars of the more important lines are given in the Table of Routes attached to this Report.

1. "OODEYPOOR" TO "KAIRWARRA" AND "DOONGURPOOR."

A cleared and partially constructed cart road, through very hilly and thickly wooded country.

2. "OODEYPOOR" TO NEFMUCH."

A cart track through opencountry. There is a strong and easily defended pass on this road a few miles from Oodeypoor. A metalled and bridged road is now near completion. OGDEYPOOR ' TO "AND "SA-

A cart track, much out of repair,—runs through a difficult country, and crosses the deep sandy bad of a river several times, which would cause much delay in a march; country covered with thin serub jungle.

4. "OODEYPOOR" TO "SALOOMBUR," VIA "JAROWL."

Cattle track through a hilly and wooded country.

5. SALOOMBUR" TO "BUBRANA"

Cart track, through prarty open country. From Bubrana there are cattle tracks to "Duryawud" and "Banswarra."

6. Saloombur" to "Bunkora" and "Doungurpoor."

A cart track through jungle and plain. This is an important road, it being the only one by which gans or cart carciage could be taken from "Guzerat" to "Saloombur."

7. KAIRWARRA" TO "SALOOMBUR," VIA "KULLIANPOOR."

Cattle track through a hilly and thickly wooded country.

Do. do.

8. Doongurpoor to "Saloombur," via "Khunpoor."

A cart track through hilly country as far as the "Mhye;" thence to "Banswarra" the country is open; the "Mhye" is crossed by a stoney ford with steep banks. There is a difficult stream to cross near "Gurhi." with deep mud.

9. "DOONGURPOOR"
TO "BANSWARRA," VIA
"GURHI."

10. SALOOMBUR"

TO "DURYAWUD"

(DIRECT).

A cattle track, through wild hills and jungle.

11. "SALOOMBUR"

TO "NEEMUCH"
(DIRECT).

Do. do

To the east of "Saloombur," and between "Duryawud," Pertabgurh," "Raipoor, and the "Mhye" River there is a wild and hilly bit of country known as the "Mowrakairee" District. Owing to the natural difficulties of this country, its near neighbourhood to the "Saloombur" and "Banswarra" jungles, and the very lawless character of the Bheels who inhabit

"THE "MOWRAKAIREL" DISTRICT.

GL





it, this District has always proved a tempting asylum to rebels and outlaws. There is no road in the district fit for cart carriage, but there are several cattle roads, the principal of which are:—

- 1. "Raipoor" to "Pertabgurh" through "Soodalpoora."
- 2. "Pertabgurh" to "Boongra" and "Banswarra" through "Soodulpoora."
- 3. From "Patolee" to "Pertabgurh" through "Peepulkote" and "Lambadabra."

The few Bheel villages which are scattered over this district are quite incapable of giving any supplies.

The tract of country marginally noted is generally of a billy and wooded character, but with better roads, more plentiful supplies, and more cultivation than the country further north.

There are two rather intricate ranges of hills running north and south; one is thrown out from the "Vindya" Range near "Sirdarpoor," and runs north along the "Mhye" by "Banswarra" the other range leaves the "Vindyas" at the "Rutton Mull" Mountain, runs a few miles west of "Dolud," towards "Jhallode," and along the Anass River. Neither of these ranges are high, but they are intricate and covered with thick jungle.

The "Mhye" and the "Anass" are the only two rivers of importance in this tract.

The "Mhye" is fordable as in "Schedule of Fords."

The "Anass" is fordable in the fair season at any place where a road can be found to the river; in the rains it is only occasionally fordable. (Vide Routes.)

The only town of any size in the country under report is "Banswarra," but we have the smaller ones of "Taundla," "Kooshalgurh," "Dohud," and "Jabbooa."

SECTION LYING BETWEEN THE "MUYE"
RIVER, "JHALLODE," THE "RUTTON
MULL MOUNTAIN, "AND SIRDARFOOR
CANTONMENT."

MOUNTAINS.

RIVERS.

Towns,

Banswarra" is a large walled town, the capital of the "Banswarra" State, and the residence of the Rajah. It is surrounded by a high and pretty strong wall.

The town is commanded by high hills on the south side, and thick jungle runs quite up to the walls at this point. There are several low hills on the north side, which approach to within 3 or 400 yards of the wall.

The country immediately to the north and west of "Banswarra" is rather open; encamping ground is to the west.

Supplies are obtained in abundance at "Banswarra," and three fair weather cart tracks lead from the town to "Rutlam," to "Doongurpoor," and to "Jhallode."

"Kooshalgurh" is a small place with 50 shops, but important as lying on the "Jhallode" and "Banswarra" road, and being able to afford a fair quantity of supplies.

"Taundla" is a considerable place on the "Guzerat" and "Rutlam" road, with a fair amount of supplies.

"Dohnd" is a British Cantonment, and the head quarters of the "Guzerat" Bheel Corpe.

There is also a small fort and town; "Dohud" lies on the principal road from "Guzerat" to "Malwa."

"Jabbooa" is a small town ill provided with supplies, but is the residing place of the "Jabbooa" Chief, and is on the "Guzerat" and "Mhow" road.

The principal lines of road intersecting the country between the "Mhye" and "Vindya" Range are:—

1. Banswarra" to Cart track through wild
"RUTLAM." jungle, and low hills by
"Chota Surwun," and
"Seylana." (No supplies
"at Chota Surwun.")

2. "BANSWARRA" TO "JOWRA" BY "SUB-LUTGURH" AND "NO-WABGUNGE."

Cart track through low hills and jungle.

"BANSWARRA."

"Kooshalgurh."

"TAUNDLA."

" Донив."

"JABBOOA."

Roures





- " LOHARREE "
 - 3. "Banswarra" To Cart road through proffy open country. (No ford, fit for carts at " Loharree .")
- 4. "BANSWARRA" TO "MAITWALLA."
- 5. "BANSWARRA" TO "Doongurgoon," via "GTRIII AND "SAUG-WARRA."
- Cart track ; country open
- Cart road, through coinparatively open country; the "Mhye" is crossed by a stoney ford with steep banks; there is a rath or difficult nullah to cros's on the east side c,f " Gurhi."
- 6. "BANSWARRA" TO "KOOSHALGURH" AND "TAUNDLA."
- Cart track, partly through jungle.
- 7. "BANSWARRA" TO "RUTLAM," VIA "BAUJ-117 A."
- Cart track, through hills and jungle.
- 8. BANSWARRA" TO "BOONGRA" AND "MOWRAHAIREE."
- Cattle track, through hilly country covered with thick jungle.
- 9. "LOHARREE" TO " BOONGRA."
- Rough eattle track.
- 10. "Kooshalguru" TO "GURHL"
- Cart track, through scrub jungle.
- 11. "KOOSHALGURH" TO "JUNLIODE" AND "GUZERAT."
- Cart track; country protty open.
- 12. "KOOSHALGURB TO " HUTLAM."
- Cart track, through hills and low jungle.
- 13. " Dонир то "RUTLAM, VIA "TAUN-DLA
- A much frequented care track, through pretty open country.
- 14. " Понил " то SIRDARPOOR." VIA " Јаввоол."
- Cart track, over a rather open country (thick jungle to the east of "Jabboos").
- 15 "Donun" To-WARDS "MHOW," YIA "RANAPOOR."
- Cart track ; country open.
- 16. " SIRDARPOOR " TO "PITLAWUD"
 - Cart track, through open cultivated country.
- 17. " Донир" то "BAUDRA" AND " AL-LEE RAJPOOR."
- Cart road ; country chiefly open.
- 18. " Јаввооа" то "ALLEE RAIPOOR."
- Cart road; country open.

TRACT OF COUNTRY LYING BETWEEN THE "MHYE" HITTER "JOWRA," "MEHID-FOOR, "MHOW," AND THE VINDYA RANGE.

The portion of "Malwa" enclosed by these marginal points may be described as a vast uninterrupted plain of black soil, the few scattered hills that occur not being of sufficient importance to require descrip-



tion, is open, and has an imperceptible slope towards the north.

There are numerous towns and villages scattered over "Malwa," all of which are connected together by roads which are good enough for military purposes in the dry season, but in wet weather they are quite impassable for wheeled carriage, and very difficult for camels or bullocks, owing to the deep adhesive black soil over which they invariably run.

The chief places in this portion of Malwa" are the British Cantonments of Mhow," "Indore," "Mehidpoor," and "Sirdarpoor," and the large cities of "Jowra," "Rutlam," "Oogein," "Indore," and "Dhar."

"Mhow" is a large Cantonment, about 1850 feet above the sea, with a fortified Arsenal and Barracks for one English Cavalry Regiment, one Infantry Regiment, several Batteries of Artillery, and two Native Regiments, and has an extensive and well supplied Bazaar. At present the 'Agra" and "Bombay" Road and the 'Simrole" Road are the only ways by which troops can move from "Mhow" in wet weather.

In the rains "Mhow" is, at present, practically cut off from the other Stations of "Saugor," "Schore," "Augur," "Mehidpoor," "Neemuch," and "Sirdarpoor," owing to the state of the roads, the present tracks being quite impassable for troops in wet weather on account of the deep black soil.

Made roads are, however, now in contemplation to connect "Mhow" with those places.

"Indore" Cantonment is an outpost from "Mhow", there are Barracks for one Company of European Infantry, a Division of Artillery, and a Wing of a Native Regiment. The Cantonment is situated a mile to the east of the city of "Indore," with a fine open plain on the north, east, and southsides.

"MHOW" CANTONMENT.

"INDORE" CASTONMENT



"MEHIDPOOR" CANTONMENT.

"SIRDARPOOR" CANTONMENT.

"Jowns."

"RUTLAM."

It is connected with "Mhow" and "Agra" by a good made road, and there is also a made road to the "Simrole Ghaut"; all the other roads leading to the Cantonment are at present of the usual black soil type,

"Mchidpoor" is a British Cantonment, with lines for one Native Regiment. It is situated on the "Sipra" River, which occasionally overflows it. (In 1857 the Cantonment was quite under water for two days.)

The cart tracks at present connecting "Mehidpoor" with "Augur," "Neemach," and "Indore" are very bad, and quite impassable in the rains.

"Sirdarpoor" Cantonment is the headquarters of the "Malwa" Bheel Corps, and the residence of the Political Agent of the District. It is situated on the "Mhye" River, w'h open country all round, and is connected with all the chief places in the neighbourhood by fine weather roads, over black soil.

"Jowra" is an open town of considerable size, the residence and capital of the Jowra" "Nawab." It is situated on an open and cultivated plain, and supplies and cart carriage are abundant. It is approached by roads over black soil from all places of importance, but at present there are no made roads.

"Jowra" lies on the "Mhow" and "Neemuch" Road, and there is a British post office and a telegraph office.

"Rutlam" is a large open city, the residence of the "Rutlam" Rajah, and is surrounded all on sides by open cultivated plain.

Roads over black soil lead to "Rutlam" from all quarters. The best encamping ground is to the north side.

There is a post office and telegraph office at Rutlam, Supplies and cart carriage are in abundance,

"Oogein" is a large and ancient city, situated on the "Sipra" River. It is surrounded by a high wall, but of no particular strength.

The "Sipra" River runs close to the walls on the north-west and west sides; on all other sides it is surrounded by a cultivated plain.

The city appears to be falling into decay, but it is capable of furnishing abundant supplies and carriage. Fair weather cart tracks lead from "Oogein" to "Mchidpoor," "Augur," "Dewass," "Indore," &c.

The "Sipra" River is bridged two miles on the "Indore" road. One of "Scindia's" District Governors (Sursoobas) resides at "Oogein," and there is a post office in the city.

"Indore" (Holkar's capital) is a large and rich city, situated on a plain on the Bombay and Agra Road, 14 miles from "Mhow," and one mile from the Cantonment of Indore.

The city is capable of furnishing abundant supplies and a large amount of camel and cart carriage.

A Bullock Train has been established between Indore and Agra, but none yet exists between the Railway at Kundwah and Indore.

Dhar is a considerable town, and the residence of the "Dhar" Rajah. The town is open, but there is a Fort of some strength on the north-east side. (Vide Forts.)

There is a made road now being completed from "Dhar" to "Goojree," where it joins the Agra Road: another road is being constructed to "Ruflam," and one to "Mhow" is being contemplated. Besides those, numerous fair weather tracks radiate from "Dhar" in all directions.

The country round "Dhar" is open, with several low hills on the south-east side.

"Indone."

OOGEIN.

" DHAR."



BIVERS.

ROADS



The rivers which intersect the country under report are the "Chumbla," "Chumbul," "Gumbeer," "Kaan," and "Sipra."

The "Chumbul" and "Sipra" are the most important, and are crossed by fords as in Schedule; the others are passable at almost any point in the dry season, but difficult in the rains. (Vide Routes.)

There are no boats procurable for crossing in the rains (except at "Mehidpoor"), nor is there timber easily procurable to construct rafts.

All towns and villages in "Malwa" are connected with one another by cart tracks over black soil, easily travelled in the dry season, but very difficult in wet weather.

During the opium season in Malwa" (from December to March) the cultivators are in the habit of damming up the streams for the purpose of watering their fields, and a useful precaution on a march would be to ascertain before hand whether those dams exist, and have them removed, 1, from the level nature of the country the roads are often impassable from this cause, and the delay and annovance caused is excessive.

The principal lines of road traversing the country between the points above mentioned are-

I. "Mnow" TO "NEEMUCH," VIA "IN-DORE" AND "MEHID-POOR,"

Made road as far as "Indore," thence to "Necmuch"; eart track in bad repair: at present the road crosses the "Sipra" thrice by fords-

2. "MHOW" TO " NEEMUCH," VIA "BURNUGGUR."

A cart track over black soil; country open.

3. "Мном" то "SIRDARPOOR," VIA "BETMA" AND "DHAR."

do. Do.

4. "Мном" то "DHAR," VIA "SA-GORE .

Do. do.

5. "INDORE" TO

do. Do.

"RUTLAM."

6. "INDORE" TO "DHAR," VIA "BETMA" do.

OOGEIN TO VIA "KACHRODE."

A cart track over black soil; country open.

6 "OOGEIN" TO "RUTLAM."

Do. do

9. "OOGEIN" TO
"GUZERAT," VIA "BURNUGGUR" AND "RAJODE."

A cart track over black soil; country open. Jungle after Rajode.

10. "OOGEIN" TO
"SIRDARPOOR," VIA
"BURNUGGUR."

Cart track; black soil.

11. "OGGEIN" TO
"DEAR," VIA "DEYPALPOOR."

Cart track over black soil; country open.

12. "MEHIDDOOR"
TO "MUNDESORE," VIA
"ALOTE" AND "SEETAMOW."

Do. do.

13. "Mehiddoor"
to "Mundesore," via
"Kussary" and
"Hernia."

, Do. do,

14. "Mehidroor" ro "Jowra."

Do. do.

"MEHIDPOOR"

Do. do.

TO "RUTLAM."

16. "Memidpoor"

TO "Sirdarpoor."

Do. do.

17. "RUTLAM" TO

Cart track over black soild country open. (A maderoad is in course of construction.)

18. "SIRDARPOOR"
TO "RUTLAM."

Cart track over black soil; country open.

19. "RUTLAM" TO
"DEWASS," VIA "BURNUGGUR" AND "SAMEER."

Do. do.

20. "DHAR" TO

Do. do.

The portion of Central India enclosed by these points is more diversified in its character than the parts just described, as the plain is more broken by low ranges of hills, which are generally covered with thick thorny jungle, and the plain itself is covered with scrub jungle in many places.

The places of importance in this tract are the Cantonment of "Augur" and the

COUNTRY ENCLOSED BETWEEN "INDORE."
"MEHIDPOOR," "AUGUR," "BROWEA."
AND THE "AGRA and BOMBAY" HOAD.



"Augur" Cantonment.

" Dewass."

"SHAJAPOOR."

native towns of "Dewass," "Shajapoor," "Sarungpoor," and "Beowra."

"Augur" Cantonment has the Head Quarters of one Regiment of Central India Horse, and the wing of a Native Regiment quartered in it.

The climate is cool and very healthy, and the place enjoys the advantage of being placed on a hard red iron soil, which is dry and hard in wet weather, when all the surrounding country is a mass of adhesive mud.

The native town of "Augur" is small and poor, and not capable of giving supplies or carriage in any quantity.

There are fair weather roads from "Augur" to "Mehidpoor," "Oogein," "Muksi," "Shajapoor," "Sarungpoor," "Beowra," and "Soosneer," but they are chiefly over black soil, which renders them useless except in dry weather.

Lines of road to "Shajapoor" and "Sarungpoor were surveyed this season, and good hopes are entertained of their being carried out.

Supplies for the "Augur" Force are generally procured from the grain country of "Bhopal."

"Dewass" is a considerable town on the "Agra" and "Bombay" Road, and is the residing place of the two Rajahs of "Dewass." The surrounding country is rich, and is capable of affording abundant supplies and cart carriage.

There is a Government Post Office at Dewass, and fair weather roads lead to all places of any importance in the neighbourhood.

"Shajapoor" is a good sized town on the "Agra" and "Bombay" Road. It belongs to "Scindia," and is the Head Quarters of one of his "Soobahs" or 2nd Class Governors of Provinces.

The town is overlooked by a high peak, which can be seen from a great distance on every side, and there are low bare hills on the south, west, and north-west sides.

"Shajapoor" is connected by the usual cart tracks with "Augur," "Mehidpoor," "Oogein," "Sonekutch," "Ashta," "Sehore," "Bhopal," &c.

"Sarungpoor" is a small town on the "Kalee Sind" River, and belongs to the Rajahs of "Dewass." It is surrounded by an open and cultivated plain, and is capable of affording supplies and cart carriage in abundance.

There are fair weather roads leading from "Surungpoor" to "Schore," "Ashta," "Bhopal," " Nursinggurh," "Sonekutch, &c.

"Beowra" is a small town, important only in having a Telegraph Office, and a Post Office. The town belongs to the "Rajgurh" Rajah, and is capable of supplying only a small force.

Roads to "Nursinghur," "Bhopal," "Sehore," "Jalra Patun," &c.

The portion lying between the "Chota Kalee Sind" and "Lukoonda" Rivers is hilly and generally covered with thorny scrub jungle, but none of the hills are of any height.

These hills extend from "Shajapoor" to "Soosneer."

The "Chota Kalee Sind," "Lukoonda," "Kalee Sind," and "Newnj" Rivers occur in the tract now under report. They are all formidable in the rainy season, but practicable fords occur on all roads in the fair season. Their banks are generally high, broken up into ravines, with thick thorny jungle. (Vide Routes.)

1. "AGRA" AND "BOMBAY" ROAD.

poor" River is the only one bridged at present.

2 "MEHIDPOOR" TO "AUGUR."

" MEHIDPOOR" open; descend short steep TO "SHAJAPOOR" Ghant near " Agra" Road.

Cart track over black soil; country open. Crosses

Made rond; the "Shaja-

by a rocky ford. Cart track; country

"Chota Kalee Sind" River,

"SARUNGPOOR."

"BEOWRA."

HILLS.

Rivens.

ROUTES.





4.	61	MEHIDPOOR
TO "	Me	KSI.

5. "OUGEIN" TO "AUGUR."

Cart track over black soil: country onen. Cart track; country gener-

ally open. Crosses some difficult streams near " Oogein." Cart track; country open:

6. "OOGEIN" TO " SHAJAFOOR

Do.

7. "OGGEIN" TO "DEWASS." 8. "AUGUR" TO

Cart track; country rather Hilly, but open.

black soil.

"SHAJAPOOR." 9. "AUGUR" TO

Cart track ; country open.

"SARUNGPOOR." 10. "AUGUR" TO "BEOWRA" VIA "KUJ-NEIH."

Cart track ; country pretty

II. "AUGUR" TO "SOOSNEER."

Cart track ; over low hills, generally hard soil.

COUNTRY LYING BETWEEN THE "AGRA" AND BOMBAY ROAD, AND THE "VINDYA" RANGE, FROM "MHOW" TO THE LINE "BUR-SUD" AND "BHOPAL"

This tract bears the general character of plain under cultivation, with numerous roads and abundant supplies, but there are several ranges of low hills, generally covered with jungle, running out from the " Vindya" Range.

One runs from "Ragoogurh" along the left bank of the "Kalee Sind" River, to Shajapoor and "Augur;" a second leaves the "Vindyas" at "Tuppa," and runs along the right bank of the "Kalee Sind," gradually losing itself in the plain as it approaches "Sarungpoor," the third runs from Goonoorgurh Fort, by "Bhopal," to "Nursingurh," and along the left bank of the Parbuttee.

The first, from Ragoogurh to "Sonekutch" is high, steep, and covered with thick wood; thence to "Shajapoor" the hills become lower, with less jungle.

The second Range, from "Tuppa" to "Sonekutch," is covered with very thick jungle; from thence the hills gradually become lower, and less wooded.

The third Range, from "Goonoorgurh" to "Bopal," is high, steep, and crossed by only one cart road (at "Shumsgurh"); thence to "Nursingurh" it is more broken and along the "Parbuttee" to the "Agra"

HILLS.





Road it is low, with lines of scarp rock and jungle extending to the "Parbuttee" River.

Between those Ranges the country is a rich cultivated plain.

The rivers intersecting this part of the country are the "Kalee Sind," the "Ne wuj," and the Parbuttee. (Vide Schedule of Fords.)

Crossing in the rains is wholly dependent on the state of the weather; in the dry season there are pretty good fords on all lines of road, few or no boats.

The "Agra" and "Bombay" Road is a "AGRA" AND "BOMBAY" ROAD. good, broad, metalled road. All the smaller streams and nullahs are bridged, but the larger rivers have at present only causeways for crossing in the fair season, and generally one small ferry-boat in the rains. The rivers on the "Agra" Road, over which there are at present no bridges, are the "Sipra," the "Lukoonda," the "Kalee Sind," the "Newuj," the "Doodee" River, the "Beowra" River, and the "Gorapachar" River: over those there are causeways.

The Telegraph wire runs along this road, with Stations at "Indore," and "Beowra." There are Post Offices at " Indore," "Dewas," "Shajapoor," "Beowra," and " Goonah,"and Dawk Bungalowsatall stages along the road.

The "Indore," "Schore," and "Saugor" Road is, except in one or two places, a mere cart track over deep black soil. Even in the dry season there are several bad bits, and in the rains it may be said to be quite impassable for any kind of carriage. I would earnestly beg to call attention to the state of this road, being as it is the only line connecting the important Arsenals and Cantonments of "Mhow" and "Saugor."

From "Indore" to "Ashta" the road is a simple cart track, over black soil, with none of the nullahs or rivers bridged.

"MROW" AND "SAUGOR" ROAD.





From "Ashta" to "Schore" there has been an attempt to construct the road, but, either from want of funds, or from neglect, it has almost relapsed to its primitive state, and little remains but a few rudely built bridges. From "Schore" to "Bhopal" the road is somewhat better. but is not passable for wheeled carriage in wet weather. From "Bhopal" to "Raatgurh" Fort, the road is a simple track, over black soil, with bridges over the "Baitwa" River at Bhilsa," and the "Beena" River at "Raatgurh." From "Raatgurh" to Saugor" the road is made, and passable in all weathers, and is bridged throughout. When Tinspected the road in 1864 it was in rather bad condition for two miles out of "Raatgurh" towards "Saugor," but it has doubtless been improved since then. There is postal communication along the "Indore" and "Saugor" Road, with Post Offices at "Schore," "Bhopal," and "Bhilsa." There are Dawk Bungalows at "Ragoogurh," "Tappa," Ashta," "Bhopal," "Bhilsa," "Garrispoor," and "Raatgurh."

Besides the two main lines above-mentioned, numerous fair weather cart 1 25ks intersect the black soil plain lying Joetween the "Vindyas" and the "Agra" Road. The principal of which fire—

1. "Mnow" to
"Jam Ghat" AND
"MUNDLAISIR."

2. " w" no "Simroff Chat."

3. y Mnow" to Ragoogunu."

4. "INDORE" TO

5. INDORE" TO "PEEPULDA" AND THE "NURBUDDA."

6. "INDORE" TO
"RAGOOGURH" AND
THE "DUNTALAO
GHAUT."

Cart track, chiefly over black soil; several difficult nullahs to cross. Jungle towardsthe 'Jara Ghaut.''

Good made road, bridged throughout; country open.

Cart track, over black soil; country open.

Good made road, bridged; country open.

Cart track; country open, and flat to "Feepulda; thence hilly and covered with jungle.

Cart track; country open, except two miles near "Ragoogurh," and a few miles near the "Duntalao Ghaut."



7. "INDORE"	TO
"Sonekutch,"	VIA
BUROTA.	

8. "DEWASS" TO

9. "Dewass" to
"Sonehutch" and
"Aehta.

10 "TONK" TO
"SONERUTCH" AND
"TUPPA."

11. "Muksi" to "Sonekutch" and "Tuppa."

12. "Микаг" то "Азпта."

13. "Muksi" to "Soojawulpoor."

14. "Sajapoor" to "Sonekutch"

15. "Sajapoor" to "Ashta."

16. "Sajapoor" to "Soojawulpoor" and "Sehore."

17. "SARUNGFOOR"
TO "SONEKUTCH."

15 "SARUNGE"OOR"

19. "SARUNGPOOR"
TO BHOPAL, VIA
"TULLAIN" AND
"DOORAHA."

20. "Sarangpoor" to "Nussinghur" via "Tullain."

21. "PACHORE" TO "ASHTA," VIA "SQUIA-WULFOOR."

22. "PACHORE" TO "SEHORE," VIA "EKL-

AIRA."
23. "PACHORE" TO

"BHOPAL," VIA
"DOORAHA."

24. "PACHORE" TO "NURSINGHUR."

C5 "BEAGWRA" TO
"NURSINGHUR" AND
"BEIGPAL."

Cart track over black soil; country open, until within a few miles of "Sonekutch."

Cart track, over black soil; eountry open.

Cart track; country open to "Bhowrossa," thence jungle to "Sonekutch" and "Ashta."

Cart track, principally over country covered with scrub jungle.

Do. do. do.

A cart track; country chiefly open.

Cart track over black soil; country open.

Cart track; country open until near Sonekutch;" thence scrub jungle.

Cart track; country chiefly open.

Cart track ; country open.

Cart track over black soil; country open, except near the "Kalee Sind" River. Cart track; country open; black soil.

Cart track over black soil; country open.

Cart track o ver black soil; country open.

Cart track as above:

Cart track as above.

Cart track as above.

Cart track as above.

Cart track : country chiefly open; hilly from "Devipoora" to "Bhopal."



26. "Beaowra" to Cart track; country open. "Sehone" via "Koo-rawud."

27. "Braowra" to Cart track as above. "Ashta" via "Kur-DOND."

28. "Bursup" To Cart track; country covered "Nursinguic." with thin jungle.

"Ashta" is a considerable town of the "Bhopal" State, on the "Schore" road. capable of furnishing a large quantity of supplies; it is situated on an open plain, with roads connecting it with all places of any importance in the neighbourhood. From "Ashta" there are numerous passes leading to the "Nerbudda," the best of which is the "Bhowra" Ghat leading to "Hurrungaum" and "Ninawur."

"Soojawulpoor" is a considerable town, having two thousand five hundred houses and fifty shops, and capable of furnishing considerable supplies. Country open in the neighbourhood, and traversed by numerous roads.

"Schore" is a British Cantonment; the Head Quarters of the "Bhopal" Levy and the Residence of the Political Agent of "Bhopal." There is a small town close by the Cantonment, and a well-furnished Bazaar, with plentiful supplies. "Schore" is situated on an open plain with a few bare detached hills, two to three miles to the south and south-west. It is connected with all places in the neighbourhood by fair-weather cart roads. There are several easy passes leading to the "Nerbudda" valley; the best are the "Peepultone" and "Mundelgurh" Passes.

"Bhopal" is a large walled town, situated at the east end of a lake, three to four miles long. The Begun of "Bhopal's" palace is inside the town, which is commanded from the north-west side by the small Fort of Futtehgurh. The city is surrounded on the north-west, north, and south sides by low rocky hills. There are fair weather roads leading from "Bhopal" to "Hoosungabad," "Barree," "Saugor," "Scronge,"

Towns.

SOOJAWULFOOR."

SECORE.

"BHOPAL"



"Bairsea," "Nursingurh," &c.; supplies and water in abundance.

"Nursingurh" is a small town embedded amongst rocky and thickly-wooded hills, and overlooked by a small but strong fort. The town is not capable of furnishing supplies in any quantity. There are cart tracks leading from "Nursingurh" to "Bhopal," "Sehore," "Bairsea," and all places of any importance. There is very little encamping ground inside the hills.

The general character of this portion is

hilly, with thick jungle, but there are two tracts of open cultivated plam, viz., the Valley of the "Betwa" River from "Bhilsa", to "Koorwaye," and the more clevated plain from "Seronge" to "Goonah." The portion between "Bhopal," "Gurhi" and "Hoosungabad" is very hilly, and mostly covered with jungle; it is traversed by several important roads. "Bhopal" to "Heosungabad," "Bhopal" to "Barree," Raiscen to Barree, and "Bhilsa" to "Barree" vid "Mehulpoor" and "Nurwin." There are also two broken hilly tracts running out from the "Vindya" Range, which are very intricate and thickly wooded, but not of any height; one is a succession of hills running from the neighbourhood of "Raiseen" by "Bhilsa," and "Bairsea" towards "Bursud." These are low hills covered with jungle, but there are roads running through them to and from each place of importance. The other Range runs from "Dehgaum" and "Gurree" to "Raatgurh," though not high, it is steep, and covered with very thick jungle, and is not passable at many points. The chief roads running

There is another branch Range running from "Nawab Bassoda" by "Garrispoor. to "Oodeypoor" of much the same type

"Nawab Bassoda" to "Sewass."

through the "Gurree" and "Raatgurh" Range are "Dehgaum" to "Bilwannie"; "Dehgaum" to "Gurree"; "Bhilsa" to "Gurree"; Nawab Bassoda" to "Gurree".

"Nursingurh."

TRACT BETWEEN "BHOPAL," "BERSON,"
"MALARGURH," "RAATGURH," "SECRMON," AND THE "VINDYA" RANGE.

HILLY TRACTS.



'SER ONGE" JUNGLES.

The portions of plain in the neighbourhood of the abovementioned Ranges are about one-third under cultivation, and the remaining two thirds scrub jungle.

From "Mungrowiee" by "Mogulserai," "Seronge," "Agra-Burkaira," "Mux oodungurh" ("Nya Killa") to "Bursud," there is a continuous range of hills, or more properly speaking a drop from the higher plain to the Valleys of the "Betwa" and "Parbuttee" Rivers. This belt of broken thickly wooded ravines is known as the "Seronge" Jungles. This part of the country was during the latter part of the Pindarrie war, and at the close of the Campaign of 1857-58 and 1859, the refuge, as well as rallying point, for all rebels when hard pressed.

Towards the end of the late campaign it threatened to be the centre of a serious gathering. Its attractions are the denseness of the jungles, the intricate nature of the ravines, its being the frontier between several Native States, and its having comparatively easy roads of escape, whether down the "Parbuttee" to the "Nahargurh," and "Parone" Jungles, down the "Betwa." to the strong country in the neighbourhood of "Chandairee," across the "Betwa" to the "Jacklone" and "Malthone" Jungles north of "Saugor," or its vicinity to the kindred country of "Nursingurh," where rebels always had a place of concealment and a welcome. Those who took refuge here in 1859 found no difficulty in obtaining information and supplies from the several Chiefs in the neighbourhood, whose loyalty was at least questionable. Those netty States continued, either from fear or affection, to supply the rebels with all they required, either in supplies or information, and to baffle the schemes of the British Officers who were in pursuit.

The principal part of this jungle is a continuous strip of 8 to 10 miles wide, from "Ragoogurh" to "Gurrah," and "Agra-Burkaira." This strip is crossed by numerous cart tracks, but they are now



much worn out, and in very bad order. Nearly all villages are deserted, and the caltivated country below the hills and towards the "Parbuttee" is fast being overgrown by jungle. The chief tracks running through this strip are-

Cattle track; thick jungle. 1 "Bursto" " OONARSI."

2. "Bursup" To Cart track ; thick jungle. "KARADEO."

Cart track : thick jungle. 3. " Bunst D " MAHOTEE."

Cart track; thick jungle. 4. " DONEGURE " TO

"MAHOTEE."

Cart track : thick jungle. 5. "DONEGURE" TO BUNARSI."

Cart track ; thick jungle. 6. "DONEGURH" TO ISSURWASS."

Cart track; thick jungle.

Cart track; thick jungle.

7. "MEXOUDEN-GURH" ("NYAKILLA")

TO "ISSURWASS." Cart track ; thick jungle. 8. " MUXOODUN-

GURH" ("NYAKTLLA") TO "LEHTERI."

Cart track ; thick jungle. 9. "BURODE" TO,

" LEHTERI." 10. "BREELKAIREL"

Cart track; thick jungle. AND "BUROOTA" TO

"AGRA." 11. "SINDHORA" TO

Cart track ; thick jungle. "LEITTEUL.

12. "LEHTERI" TO

Cart track ; thick jungle. "BAIRSEA."

13, "BURODA" AND

"Kotra" to "Agra." Cart track; thick jungle.

14. "LEHTERI" TO

"AGRA."

15. " AGRA" Cart track; partly jungle.

"SERONGE" VIA BURKAIRA."

16. "AGRA" TO Cart track; partly jungle.

"SERONGE" VIA

"MROW."

Cart track; partly open-17. " LI HTERI" TO

"SERONGE" VIA

"I)nunga."

All these are cart tracks. Besides the above, there are numerous foot paths leading from the upper plain to the Valley of the "Parbuttee." (Vide plan attached to this Report)

ROUTES.



Bayres.

lowns.

"BANNEA"

BRILSA.

" RAISEEN

10 cir

East of "Seronge" the range of hills is not so intricate or thickly wooded until near "Chandairee," which does not come within the limits of this Report. There are easy roads leading from "Scronge" to "Arone," and "Mogulserai," and from "Mogulserai" to "Malargurh" and "koorwaye."

The Rivers of importance in the piece of country under report are the "Parbuttee," "Betwa," and "Beena" Rivers. These are fordable during the fair season at any point where a road exists, but in the rains they are generally impassable, and there are no boats. (Vide Tables of Fords and Routes.)

The chief towns in the portion of country lying between "Bhopal," "Seronge," Raatgurh" and ""Bairsea" are—

" Bairsea."

" Bhilsa."

"Raiseen."

"Seronge."

"Gunj Bussoda."

" Raatgurh."

"Bairsea" is a small town, surrounded by open country; it has been on one or two occasions a small British Cantonment, but is now given up as such. It is capable of affording considerable supplies, and is connected with all other places of any importance by cart tracks. Encamping ground open and extensive on the west side.

"Bhilsa" is a considerable town on the "Bhopal" and "Saugor" Road, and on the "Betwa" River. The country immediately in the neighbourhood is open and cultivated, and supplies abundant. Fair weather roads connect "Bhilsa" with each place of any importance in the neighbourhood. Travellers' Bungalow and Post Office. Best encamping ground to the east side.

"Raiseen," a small town of the "Bhopal" State, is situated under the east end of a strong hill fort. Supplies are procurable



for a small force. Water in abundance. (Vide Forts.)

"Seronge" is a considerable town of the "Tonk State. On the north and west sides the hills approach close to the town and completely command it; on the east and south sides the country is flat and cultivated, with numerous trees and gardens near the town.

"Seronge" is capable of furnishing supplies for a considerable force, and is approached from all sides by fair weather roads of the usual character.

Since 1859, until last year, there has been a detachment cantoned at "Deopoor," four miles from "Seronge," but it has now been withdrawn.

"Guni Bussoda" is a small town situated on a plain near the "Betwa" River, capable of affording a fair amount of supplies, and roads run to it from all sides.

"Raatgurh," a small town on the "Saugor" road, under the "Raatgurh" Fort, and on the "Beena" River, is a poor place, and cannot afford many supplies. It is surrounded by hills and jungle on all sides. Encamping ground to the north side near Travellers' Bungalow. The "Beena" River is spanned by a fine bridge at " Raatgurh." (Vide Forts.)

Numerous roads traverse the Section now being reported on, the chief of which are-

" HOOSUNGABAD."

2. "Вноры." то "BARREE." 3. "BHOPAL" TO "RAISEEN," "NUR-WIR." "GURREE," & " RAATGURH."

4. "Впорац" то "BHILSA," "GARRIS-POOR," AND "RAAT-GURH."

5. "BROPAL" TO "BAIRSEA," "SHUMSH-ABAD." "SERONGE," AND "MALARGURH."

1. "Buopau" to Cart track; open as far as " Ukulpoor," thence jungle and hills and a duficuit Ghat.

Cart track, principally through jungle and hills. Cart track, through jungle, cross a steep range.

Cart track ; partly open and part jungle; ascend a Ghat into "Gurree."

Cart track. (Vide Sauger Road.)

Cart track, over a varied country; a good deal of jungle between "Bairs a" and "Seronge."

"SERONGE."

"GUNJ BUSSOBA.

"RAATGURIL"

ROADS.





6. Виорак" то
BATESEA," "GUR-
REE," "MUXOODUN-
GURH," AND "BARSUD."

Cart track, chiefly through jungle.

7. "RAISEEN" TO HOOSUNGABAD."

Cart track as above.

8. "RAISEEN" TO

Cart track as above.

9. "Raiseen" to

Cart track ; country open.

10. "Ratseen" TO
"BHILSA," "GUNJ
BUSSODA," "KOORWALE," AND "MCLLARGURE."

Cart track : country open.

11. "RAISEEN" TO "BAIRSEA."

Cart track, as above.

12. "BRILSA" TO "GURREE."

Cart track us above. A small Ghat near "Gurree." Cart track; country open-

13. "Bhilsa" to "Seronge"via"Siew

Cart track as above.

14. "Впика" то ""Ѕприкнавар."

15. "BRILSA" TO
"BAYRSEA" AND "NUR-

n "Nur- as far as Bairsea, Thomas jungle.

16. "Bairsea" to

Cart track; country open-

Cart track; country open

17. "BAIRSEA" TO LEHTERL"

Cart track; partly through jungle. Cart track; partly through

18. "BAIRSEA TO DEVIPOOR"

Cart track; partly through jungle.
Cart track; country onen to

19. "Seronge" to "Norsingurh" yia "Lehteri"

Cart track; country open to Lehteri, thence jungle to "Nursingurh."

20. Seronge" to
"Muxoodungur via
"Lehteri."

Cart track; country open to Lehteri, thick jungle to Muxoodungur:

21. SERONGE" TO "BURSUD."

22. SERONGE" TO

Carl track; open country to "Issurwass," thence jungle.

"GOONAH."
23. "SERONGE" TO

Cart track; open country.

" Mogulseral."

Cart track; thin jungle.

Cart track; country chiefly

24. "Seronge" TO "MULHARGURH."
25. "Scronge" TO

open and cultivated.

Cart track; country open and cultivated.

"Koorwaye."

26. "Seronge" to
"Oddeypogr" and

Cattle track; country open to Oudeypoor, thence jungle.

"RANTGURH"
27. "SEBONGE" TO

Cart track : country open.

"GUNI BUSSODA" AND

"GARRISPOOR."



TO "AGRA."

28. "Gund Bussona" Cart track; country open

29. "Guns Bussoda" TO "RIATGURH!

Cart track; a good deal of jungle both near "Toonda" and "Raatgurh."

39 RAATGURH " TO "SEERMOW" AND THE "NERBUDDA."

Cart track; jungle for the first 6 miles, thence pretty open-

31. "RATGURR" TO SEWASS" AND THE

Cart track, as above.

" NERBUDDA" VIA"SIL-WANNIE."

GURRER " AND

32. " RAATGURH TO Cart track, as above.

"CHUNDPOORA."

Cart track : vin Sewass.

33. "RAATGURE" TO "NAWAB BUSSODA."

34. "RAATGURH" TO "ODDEYPOOR."

Cart tract; jungle for 3 miles, thence chiefly open.

35. "RAATGORH" TO "KOORWAYE" AND Cart track, over partly open, and part wooded country.

". Mogetsensi."

From "Seermow" to "Hoosungabad" the country lying between the "Nerbudda" and the bills is a singularly fertile and richly cultivated plain of wheat fields-the grain country of the Bhopal State. There are numerous villages studded over it, all of which are connected with one another by fair weather cart tracks, impassable in the rains.

The best Passes through the "Vindya" Range are the "Rajgatty" and the "Barree". Passes, leading to "Bhilsa" and "Bhopal" respectively.

The best and earliest ford of the "Nerbudda " is at " Patrora, " but there are numerous others. (Vide Schedules of Fords and Passes.)

Barree is the only town of any importance. It is situated between the "Barna" River and the high steep cliffs of the "Vindaya" Range. It is a large depot for grain. and is capable of giving abundant supplies. There is a large traffic from "Barree" to "Bhopal." Besides this town there are the large villages of "Silwannie," "Choonaitia," "Deoree," "Chatair," "Bumori," "Jamgurh," "Chinepoor," "Buggulwarra," and Kamthone Barreilly," all capable of giving

DESCRIPTION OF COUNTRY LYING BE-TWEEN THE VINDYA" RANGE, AND THE "RUTTONMULL" MOUNTAIN AND "CHOTA OODEYPOOR

TOWNS AND LARGER VILLAGES





"Hooshungarab" to "Hurrengaem" and "Nimawer"

supplies, and are connected with one another by the usual black soil road.

At "Hoosungabad" the hills approach close to the "Nerbudda." From "Hoosungabad" to "Hurrungaum," and "Nimawur," the general character of this portion of the "Nerbudda Valley "is more wooded, with scanty cultivation around the villages; there are many good easy passes leading to "Bhopal," "Sehore," and "Ashta." The best fords of the "Nerbudda" are at "Durra Mow," "Ganject" and "Deint," all fordable for wheeled carriage in November and December. Numerous other fords and ferries exist. (Vide Schedules of Fords and Passes.)

There are no large towns in this portion, but there are some considerable villages, capable of affording supplies in reasonable quantities, "viz" "Raitee" "Murdanpoor," "Larkoee," "Chepancer," "Minawur" and "Sundlepoor." There are several important roads intersecting this part of the country.

- 1. "Ashta" to "Hoosungabad" viii "Peepultone."
- 2. "Ashta" to "Minawur" and.
 "Hurda."
- 3. "Schore" to "Hurda,"
- 4. "Sehore" to "Sewnee."
- 5. "Bhopal" to "Hurda."
- 6. "Bhopal" to "Sewnce."

All the above are good cart tracks, with casy passes over the "Vindya" Range, and would form valuable feeders to the "Jubbulpoor" Railway, which passes through "Hurda" and "Sownee."

From "Nimawur" to "Burwaye" the country between the "Nerbudda" and the "Vindvas" is a savage waste of hilly jungle, barely inhabited, and with few roads. There is only one cart ford across the "Nerbudda" in this distance (at "Chandgurh") passable for carts in March. There are only three roads of any consequence, from the "Duntallao" Ghat to "Nimawur," from "Baughi" to "Jooja" or "Goojagurh" (a ruined fort in the "Nerbudda"),



from "Indore" to the sacred shrine of "Mundatta" vid "Peepulda." "Sutwas," "Kataphor," and "Mundatta" are the only villages of importance, Supplies very scarce.

From "Burwaye" to "Khull," the portion of "Nimar" lying between the "Vindvas" and "Nerbudda" bears the character of open plain, gradually becoming more wooded towards the hills. The places of importance in this tract are "Burwaye," "Mundlaisir" and "Meheysir." "Burwaye is a large village on the "Mhow" and "Bombay" Road, two miles from the "Nerbudda." "Mundlaisir" has for many years been a British Station with a large Jail, but it has recently been abandoned. "Meheysir is a small fort on the "Nerbudda," surrounded by a considerable town, and is the favourite residence of Holkar.

The chief roads running through this portion are the "Mhow" and "Kundwa" road. The "Mundlaisir" and "Mhow" road, and the "Agra" and "Bombay" road, all of these cross the "Vindya Rauge" by good made Ghats.

From the "Agra" road to "Kooksee" the plain lying between the Hills and "Nerbudda" is open and cultivated near the river, becoming more wooded towards the hills. "Kooksee," "Munnawur" and "Durrumpoorie" are the only places of importance, they and all other villages are connected by good fair weather roads, and supplies are easily procurable. The prucipal Roads are from "Sirdarpoor" to "Burwannie," "Sirdarpoor" to "Durrumpoorie," "Amjheera" and "Dhar" to "Burwannie," and "Kooksee" to "Durrumpoorie" and "Meheysir." All those are fair weather cart tracks.

From "Kooksie" to "Chota Oodeypoor" the country changes, and near the "Nerbudda" the hills are very high, steep and wooded, becoming lower towards "Allee Rajpoor" and "Chota Aodeypoor," and all this portion is covered with jungle except in the

"BURWAYE TO "KHULL."

TOWNS

BOADS.

" KHULL TO "KOOKEES"

Towns

linss

KOOKSE, TO CHETA OMEYCOOR.



LINES OF ROAD.

NIMAR.

immediate neighbourhood of villages. Supplies are not abundant, even at the more important places, viz. "Allee Rajpoor," "Dhi," or "Chota Oodeypoor." Roads exist between each village. The principal lines running through the above tract are the roads from "Chota Oodeypoor" to "Sirdarpoor" vid "Allee Rajpoor, "Allee Rajpoor," to "Koosee" and "Burwannie," "Dohud" to "Allee Rajpoor," and "Jabbooa" to "Allee Rajpoor."

Nimar.-The country known as Nimar is about one half British territory under the Government of the Central Provinces. and the other half belongs to Holkar. It is bounded on the north by the "Nerbudga" and "Vindya" Range, on the east by a line from the mouth of the "Towah" River to "Meilghaut," on the south by the "Taptee" River, the "Chiculdi" Range, and the "Satpooras," and on the west by a line nearly parallel to the "Agra" and "Bombay" Road. The chief military features of this Province are the "Saatpoora" Range, the "Chiculdi" Range, the strong Fortress of "Asseergurh," and the Rivers "Nerbudda and Taptee."

The general character of "Nimar" is hilly and thickly wooded, but there are some open cultivated tracts round "Boorhanpoor," between "Boregaum," "Khundwah," and "Sirwuli," and in the neighbourhood of "Kurgoond." All the rest is more or less covered with jungle, except in the immediate neighbourhood of villages.

Save the "Nerbudda" and "Taptee" described elsewhere, there are no rivers which require description.

"Nimar" is intersected by numerous roads. Besides the "Jubbulpoor" Railway, which is now open to "Khundwa," with stations for "Boorhanpoor, "Asseergurh" and "Khundwa," and the two made roads from "Boorhanpoor" and "Sindwa" to "Mhow." There are innumerable cart tracks of the usual character, which connect each village with another. The chief lines of road are:—





I	" BOORHANPOO	n 33
TO	" CHARWA"	VIA
" Sr	wur."	

2. "BOORHANTOOR' TO "DHAR MANJ-RODE."

3. "ASSERBURH" TO "PEEPLODE" AND THE UPPER "TAPTEE."

4. "Assernguru" TO "KURGOOND" VIA " METAWEL."

5. "ASSERRGURH" TO "MUNDLAISIR" VIA METAWUL AND BEEK-UNGAUM.

6. "KRUNDWA" TO " MELGHAUT."

7. "KHUNDWA" TO "CHARWA" AND " HOOSUNGABAD."

8. "KHUNDWA" TO " MOONDEE" AND " BASNIA."

9. "Khundwa" to "MUNDLAISIR" "Burekungaum."

10 " KHUNDWA" TO "KURGOOND TEE-KREE" AND "BAMUN" GAUM."

II. "KURGOOND" "MUNDLAISIR."

12. "Kurgoond" TO "KHANDEISH" VIA "DHOOLCOTE."

13. "KURGOOND" TO "SUNNAWUD" AND "BURWAYE."

TO "SINDWAH."

"BURWANNIE."

Besides the above, numerous other cart tracks exist, as will be seen in the Map attached.

The "Saatpooras" are passable for wheeled carriage at only one point between "Sindwa" and "Assecrgurh," viz. by the "Dowlce" Pass at "Dhoolcote." (Vide "Saatpoora" Range.)

The chief towns of "Nimar" are "Boorhanpoor," " Khundwa," and " Kurgoond."

Cart track over gravelly soil, almost entirely through jungle.

Cart track, chiefly through jungle.

Cart track, chiefly through jungle.

Cart track as above

Cart track as above.

Cart track, through thick jungle.

Cart track; open after " ('harwa."

Cart track, chiefly through low hills and jungle.

Cart track as above.

Cart track as above.

Cart track; country chiefly open.

Cart track; thick jungle, except immediately round "Kurgoond."

Cart track; chiefly jungle.

14. "Kungoond" Cart track, chiefly through jungle.

15. "KURGOOND TO Cart track, through pretty open country.

Towns





"Boorhanpoor" is a large walled town, situated on the River "Taptee," 12 miles from "Asseergurh." Encamping ground one mile to the north, and is very confined. Supplies are abundant.

"Khundwa" is a small town, not capable of affording many supplies. It is of importance as being the "Mhow" and "Indore" Terminus of the "Bombay" Railway, and is the residing place of the local Government of the Province.

"Kurgoond" is a considerable town, the Head Quarters of "Holkar's" Head Native Authority. It has abundant supplies, and is connected by cart tracks with all other places in "Nimar."

To the west of the "Sindwa" Road, and lying between the "Saatpoora" Range and the "Nerbudda" lies the "Burwannie" country, which, with exception of a small cultivated bit between "Rajpoor," "Unjur," and "Burwannie," is one of the wildest and most thinly peopled tracts in India. The country consists of a mass of hills. There are the "Saatpooras" and a parallel range running to the "Nerbudda" by "Burwannie," and between these is a network of rugged spurs and cross ranges, with the "Goi" River between. Many of the hills attain a height of 2,000, and several peaks approach to 4000 feet above the sea.

Inside the hills there are only a few villages, consisting each of a few wretched hovels, and quite incapable of giving any supplies, save grass and wood, and in many cases merely a spring of water is denominated a village.

The "Burwannie" country has always afforded a refuge to out-laws and desperadoes of every kind, owing to the natural strength of the country, the extreme weakness of the Native Government, the lawless character of the Bheel inhabitants, who live entirely on plunder and the levy of black mail, and who are always ready to join any leader, who holds out to them the prospect of a raid on the country outside the hills.

BUBWANNIE COUNTRY



Within the last few years the country has been much more frequented, and much knowledge has been acquired of this hitherto unknown tract, both as to the roads and paths through the hills, and the different concealed fastnesses in which the Bheels so much confided.

Two fortified posts have been established on the "Goi" River, at "Sullawud" and "Patlee," both of which are connected with "Burwannie" and the outside world by cart tracks which are kept in tolerable repair.

The Roads in the "Burwannie" country are generally very bad, and as a rule only mule or bullock carriage should be employed in it. There is one road leading from "Burwannie" to "Khandeish," by which guns and carts can move, by "Newallee" and the "Newallee" Ghat. There are also bad cart tracks from "Sindwa" to "Newallee," from "Rajpoor" to "Newallee," and from "Burwannie" to "Patlee." All other roads are mere cattle or foot tracks, difficult for camels. Most of them are simply the beds of mountain torrents.

The principal of these cattle tracks are those leading from "Patlee" to "Toorun Mull" by "Bocrat;" "Patlee" to the "Bysalal Ghat," "Kooshia" to "Sindee" by "Taragatta."

To the west of the "Burwannie" country, and forming part of its boundary with "Khandeish," is the elevated plateau of Toorun Mull.

Too much cannot be said of its cool climate, its beautiful scenery, and its general adaptability for a Sanitarium. The chief objection to "Toorun Mull" is its distance from "Mhow" (over 100 miles), and the badness of the road from "Sullawud."

The road can never be made passable for wheeled carriage, but a few thousand Rupees would render it fit for camels and elephants.

R. BAIGRIE, Major, Assistant Quartermaster General "TOORIN MULL"





SCHEDULE of PASSES leading from "MALWA" to the VALLEY of the "NERBUDDA" through the "VINDHYA RANGE," proceeding West from "Saugor."

	The second secon		The state of the s
No.	Names.	Distance between Passes.	Remarks.
1	"Tanda" Ghaut, via "Kuckroowa"		Practicable with difficulty for carts and guns, but steep, and very stony in some parts. The Pass is bordered by thick jungle throughout. Could not easily be defended, as the hills are intricate and not too steep for lufantivy. No water on the Ghaut after Pebruary; up to that time from nulla below. Leads from "Saugor" to the "Nerbudda" via "Deorie." Practicable with some difficulty for siege guns with elephant draught. There is a good bullock track, practicable for camels, &c., four miles to the north-west of this Pass.
2	"SEERMOW" TO "JAITHAR- RIE" VIA "HASSNAPOOR."	8 miles, W	A bullock track, impassable for guns or carts, and even very difficult for camels, being steep and stony; dense jungle on either side. Water on the Ghaut from July to January, from nullas.
3	"Serhnow" via "Sil- wannie."	3 miles, W	Passable for guns and carts with difficulty, one small portion, near the top, a little too narrow for Artillery, but a few men could cender it passable in a few hours, as the banks are of loose soil; thick and high jungle. Cannot easily be defended, as the hills are undulating and inticate. No water on the Ghaut after November; water in nulla up to that time. Passable for siege guns with elephant draught, and assistance from working parties.
4	"Shorapoor" to Silwan- nir."	8 miles, W	Passable for Field Artillery and carts with some difficulty, labour would be required to clear the loose stones which are washed down by the rains. Jungle very thick on the Ghaut, but gets thinner towards "Silwannie." Pass connot easily be defended by a small force, as it can be turned by Infantry at any point. The "Shorapoor" Pass leads from "Raatgurh" and "Sewass" to the "Nerbudda." Passable for siege guns with elephant draught and drag ropes. Water from nulla at the foot up to December.
5	"Boregurh" to "Sile- Wannie."	4 miles, W	Foot-path; practicable only for horses and bullocks; leads from "Gyrutghur" to the "Nerbudda" Valley. Water from nulla up to December.
6	"BILWANNIE" TO "SIL- WANNIE."	6 miles, W	Practicable with difficulty for carts and light guns; one very steep part near the bottom. Thick jungle on the Ghaut, and no water after January; up to that time from nulla half way up. Cannot easily be blocked by a small force against an army. Not practicable for siege guns.



No.	Names.	Distance between Passes.	. Remarks.
7	"Katora" to "Ram- gunn.".	2 miles, W	Footspath; passable for horses and bullocks with difficulty. Passes through very thick jungle. Water all the year from nulla at the foot.
8	"BILWANNIE" TO "RAM- GURIL"	3 miles, W	A path quite impracticable for guns, and passable for camels with very light loads; best place to defend the Pass is at the top Water at the foot of the Ghaut, up to February.
9	"Indiarrie" to "Ram- guert"	3 miles, W	Foot path; practicable for horses and laden bullocks with difficulty. Passes, through very thick jungle. Water at the foot up to February from a stream.
10.	"Rajgattee" Pass	4 miles, W	A good made Ghant, and is the principal line of traffic to and from the rich Valley of the "Nerbudda," in this direction. Tantia Topee passed by this road in his flight southwards in November 1858; jungle thin in most places near the Pass; could easily be defended at the top, but water is scarce after November, none being mearer than two miles, either in the village of "Rajgattee" above, or from a well two miles from the foot. There is a fair weather road leading from "Bhilsa" and "Bhopal," through "Debguum," and another from the foot of the Pass to "Bumori" and the "Patrora" and other fords of the "Nerbudda." Both these roads are impassable in wet weather, being principally over black cotton soil.
11	"Santha" Pass	6 miles, S. W	Leads from "Mchilpoor" to "Jamgurh" is very bad, and is only passable for very lightly laden bullocks, and foot passengers. Water from nulla up to January."
12	"Burtipoor" Pass	7 miles, S	Leads from "Narwar" and "Mehilpoor" to "Chainpoor," and the "Nerbudda" is a short easy Ghaut, with a fair weather road leading to it through thick jungle, both above and below. There is not over 100 feet descent by this Pass. Cannot easily be defended by a small against a large force. Pass itself gravelly soil, but black soil above and below. No water after January; water from stream at the foot up to that time; passable for siege guns.
13	"Chokinerh" and "Ban- rie."	8 miles, S.W	Bad rugged path, leading from "Chokigurh" to "Barrie;" very easily defended by a few men one mile from "Barrie," where a wall with strong gateway connects a ridge of inaccessible cliffs with the deep river "Barna." Water from river all the year.
14	"Barrie" Pass	2 miles, S. W	The principal road from "Bhopal" to the rich country below. The Pass itself is only 300 yards long, rather stony, but passable for guns of all calibres. Can be turned by the "Foortulla" Pass, which would require a considerable force to defend. Several dry weather roads lead to the "Nerbudda" from this Pass. "Bhopal" road is bad in many parts, but passable throughout for







Distance between No. Names. REMARKS. Passen. carts; near the Ghaut it passes through a wild and thinly peopled district. Is a branch of the "Bhopal" and "Barree" Pass, "FOORTULLA" PASS..... 4 miles, S. W... is very easy, and with very little descent, It passes through thick jungle, and cannot be defended by a small force. There is no water in the Pass. Fair weather roads lead to the "Nerbudda" at several points, but they are over cotton soil, and quite impassable in wet weather. Ghaut passable for heavy guns. 16 "DUNWANNIE" AND "AM- 2 miles, W Very bad, being steep and stony; passable for RAWUD" PASS. horses and laden bullocks, but nearly impassable for camels. There is no water. Thick jungle. "DUNWANNIE" TO "Ko- 6 miles, W Very bad, as above; good spring of water at the LAJIR. foot- Inaccessible scarp rock on either side. 18 "KULIAKAIREE" to " Do- 8 miles, W Very steep and difficult cattle track, almost im-DEE." passable for horses or camels. Can easily be defended by a small force. Water from a spring at the foot. Fair weather road leads to the Pass from "Kuliakairee," and from the Ghaut to "Dobee" and the "Nerbudda" Inaccessible cliffs on either side of the Pass for many miles. "CHEECHLY" PASS..... 12 miles, W... Bad rocky cattle track across the Range; only passable for lightly laden bullocks and foot passengers. A spring of water a mile and a half from the foot (east side). No water for six or seven miles above the Ghant. A ridge of scarp rock on either side of the Pass-"Hooshungabad" Pass. 5 miles, W.... Steep rocky Pass, but practicable for carts and guns, both field and siege. Water on the Ghant up to February; at the foot water all the year. Cannot easily be defended by a small post of Infantry. A road branches off to the westward from "Chowka" and leads to "Goonoorgurh" Fort. This road is practicable for carts and guns, but is stony and difficult in many places, and runs through dense jungle. "MOHRUM GHAUT" 10 miles, W... Near the east end of "Goonoorgurh" Fort is a made road over the Range. A fair weather road leads to it from "Bhopal," and a good cart track to "Hooshungabad." The Pass is easy for guns of all calibres. Best place to defend is a gorge between high cliffs one mile from foot of Pass; but no water for three miles. " DRLAWARREE" PASS ... 5 miles, W .. Is a good made road, fit for guns of all calibres. A very bad road leads to it from the "Ner-budda," but a good fair weather road to "Bhobudda," but a good fair weather road to "Duo-pal." A good spring of water at the foot. A branch road, called the "Amko" Pass, diverges to the eastward from the foot; is practicable for carts and guns of light calibre with diffi-culty. The "Delawarree" Ghaut cannot be defended by a small post of Infantry.

iii)

1/2	UNE GO	100
MINISTRY OF		AT OF INDIA
MIMIS	Mil	NDIA
1.1		1:1
13/19	मानय . मार	Marie I

76.7		Distance between	
No.	Names.	Passes	Remarks,
23	" Конст" Разз	6 miles; W	A long, winding, and stony pathway, passable for laden bullocks only; difficult for horses or camels. One small spring at the foot of the Ghaut, otherwise no water for five miles. This Pass leads from "Bhopal" to "Raithee." Cannot easily be defended, as the hills are intricate, and the slopes easy.
24	"Koojooria" Ghaut	7 miles, W	A stony bullock track, unfit for camels, and difficult for Cavalry. Is a branch of the "Lowa- kurrie" Pass. Water from "Koolar" river all the year.
25	"Lowakurrie" Pass	3 miles, W	A good easy Pass, leading from "Sehore" and "Bhopal" to the "Nerbudda" Valley. Ghaut about four miles long; crosses the "Koolar" river. From the low, undulating nature of the hills, it could very easily be turned. A good fair weather road leads from the Pass below towards the "Nerbudda" via "Larknove," another via "Raithee." Water from "Koolar" river.
26	"Sarus" Ghaut	10 miles, W	Leads from "Bhopal" towards the "Nerbudda" viā "Larkooee." The Pass is too steep for guns or carts. Light guns, however, could be brought down on an emergency with a good deal of labour. No water after November within two miles of the Glaut in any direction; up to that time from stream below. Could not be held by a small post against an army.
27	" Dabree" Ghaut	5 miles, W	Very good casy cart track, leading from "Schore" and "Peepulthone" to the "Nerbudda" Valley. Much traffic on this road. No water nearer than three miles after November; up to that time from nulla below. Cannot be defended by a small post of Infantry. Hills only 300 feet above the plain, intricate, and of easy slope. Thin jungle and gravelly soil.
28	"PEEPULTHONE" GHAUT.	5 miles, W	An easy and important Ghaut, leading from "Peepulthone" and "Schore" to the "Nerbudda;" practicable for guns at all seasons, as the soil on the Ghaut is hard and gravetly. No water to be procured nearer than three or four miles after November; up to that time water in several nullas on the Ghaut. Hills low, and covered with thick jungle. Cannot be held by a small post of Infantry.
29			A good and important Pass, and with exception of a small place about half way up, which could be refaired in a few hours by a few Suppers or coolies, passable for field or siege guns. Water in "Cheep" river, a quarter of a mile from foot of Ghaut, all the year; jungle thin; not easily defended by a small post; as the hills are passable on all sides for Infantry in loose order. Road from the Pass to "Ashta;" roads also to "Cheepaneer" and "Larkooec.





No.	Names.	Distance between Passes.	Remarks.
30	"Peeplange" Pass	8 miles, W	Of not much importance, being steep and worn out. Guns of light calibre can be brought up or down on an emergency with difficulty; could be defended by a few Infantry for a short time, but the hills round the Pass are so easily crossed by Infantry, that this post could be cut off from water, and which is procured from a well 200 yards from the foot of the Pass.
31	"KATAMOW" GHAUT	5 miles, W	Good road, but rather steep. Guns of all sizes can pass the Ghaut with assistance from working parties. Cannot easily be defended by a small post, as the hills are low and easy. Water all the year from a stream near the foot. Jungle thin. Road from the top leading to "Schore" and "Ashta;" from the foot, catt track to "Nimawur" viā "Hurrungaum."
32	" Newurdie" Ghaut	ô miles, W	Very steep, and only passable for Cavalry and pack bullocks. No water near the Ghaut, which is bordered by thin tree jungle. Hills low and easy. Pass can be turned at any point. Fair weather road to "Hurfungaum."
33	"Keonie" od "Buowba" Ghaut.	3 miles, W	Practicable for field or siege guns, but the road below will require to be cleared of large stones washed down by the rains, as the road crosses the bed of a torrent four or five times. Water up to October from nulla 'Thick jungle-Pass cannot easily be defended by a small force; leads from "Ashta" to "Ninawur." There are two branches of this Ghaut; both passable for carts.
34	"Oenkarra" Ghaut	6 miles, W	Very difficult for guns and carts, owing to its stepness. Siege guns, with elephant draught, might be taken up or down, with assistance from working parties. Water, up to May, three quarters of a mile from the foot. Fair weather road to "Rolagaum" above, and "Hurrungaum" below. Cannot easily be defended. The old Mahommedan road to the "Dèccan" crossed the Range by this Pass. The hills are covered with tree jungle. Very little traffic by this Ghaut, owing to its steepness.
35	"Serva" or "Koosma- nia" Pass.	8 miles, W	Impracticable for guns or carts, owing to its steepness; but laden bullocks and Cavalry can easily pass. Water below the Ghaut up to December. Cannot be defended by a small post, as the hills are not high, and the slopes easy for Infautry. Severai foot-paths descend the Range in the neighbourhood, all leading, towards "Kunnode." Good cart track from the Pass to "Magurda" and "Ashta."
36	"Bookkairee" Ghaut	12 miles, W	Too steep for guns or carts. No water near the Ghaut. Road from above to "Magurda;" from below to the "Nerbudda." Hills steep near the Ghaut.



SL

No.	Names.	Distance between Passes.	Remarks.
37	" Duntalao" Ghaut		Good easy Ghaut, but at present much worn, is the chief Pass leading from "Indore" to the "Nerbudda" in this direction. Water to be procured at the village of "Duntalao," half mile from the top. The Pass cannot easily be blocked by a small force. A foot-path branches off to the south-west, from the village of "Duntalao" to "Sutwass." Fair-weather road from the Ghaut to "Indore" viā "Oonchode."
38	"Baughi" Ghaut	12 miles, S	Two Ghauts leading from "Baueli" to the "Nerbudda" via "Sutwass." There are two branches of this Pass, neither passable for carts. Water procurable one mile from the top, in village. Cannot easily be defended. Thin tree jungle on either side of the Passes. Fair weather roads from the "Baugli Ghauts" to all parts of "Malwa."
39	"Burjay" Ghaut	3 miles, S. W	Too steep for carts or guns; pack bullocks drag up wood with difficulty. Carreasily be defended by a small post of Infantry, about half way up. Water from village at the top, and from stream below, up to February. Thin tree jungle covers the hills. Fair-weather road to "Baugli."
40	" Коор" Сначт	4 miles, S. W	A timber road, fit for the passage of pack bullocks and Cavalry only. No water
41	"Chowra" Gaaut	6 miles, W	A foot-path, practicable for horses and pack bullocks with difficulty. Of no importance, but can be very easily defended at the top by a few Infantry. Water in village half a mile from the top. Hills very steep and precipitous. Country below the Ghaut dense jungle for many miles.
42	"Mohara" Ghaut	10 miles, W	Quite impracticable for guns or carts, and very difficult for baggage animals or Cavalry. There is a strong gateway over the top of the Pass, by means of which it could be defended by a small post of Infantry. Water from a tank five hundred yards from gateway. Cart tracks lead to "Bagoogurh" and "Peepukla" above, and to the "Nerbudda" viā "Kautcote" below, the latter very bad. Hills here are very intricate and steep.
43	"Byroo" Ghaut	8 miles, W	Too steep for guns without great assistance from working parties; passable with ease for baggage animals. Spring of water one mile from the foot. Leads from "Peepulda" to the "Nerbudda" via "Kundoopoora" and "Kantcote." Cannot be defended by a small post. Hills run down in long spurs.
44	"PEEPULDA" GHAUT	4 miles, S	Very good made Ghaut, leading from Indore to the "Nerbudda" at "Burwai" and "Bukkut-gurh." Easily defended near the top by a small force. No water at the top for three miles after December, up to that time water in a tank half a mile above the Ghaut. Water in village at the foot all the year. Hills precipitous, and covered with thin tree jungle.





1	The state of the s		
No.	Names.	Distance between Passes.	Remarks,
45	" Nowakaira" Ghaut	5 miles, S. W	Practicable for Cavalry and pack bullocks, difficult for laden camels. Cannot be defended by a small force. Lends from "Indore" to "Bukkutgurh; another branch of this Ghaut two miles to the south-west. Water from river all the year.
46	"CHEEKLY" GHAUT	6 miles, S	Difficult for laden camels, and quite impassable for guns of any size. Leads from "Indore" to "Bukkutgurh." No water near the Ghaut after December, up to that time in nulla below.
47	"Kejliko" Guaut	5 miles, W	Light guns and carts can ascend the Ghaut, but the road below is very bad for five miles, being the bed of a torrent with large loose stones. Pass is completely commanded by the "Kujli- gurh" fort. No water on the Pass after No- vember; up to that time in nulla below. Fair- weather road leads to "Mhow" and to the "Nerbudda" via "Kautcote."
48	"Simrole" Ghaut	4 miles, W	A good made Ghaut, on the "Mhow" and "Asseergher" road. There is a fort lately reconstructed by Holkar within two and a half miles of the top of the Pass. Best places to defend this Ghaut is at the top, but it cannot be blocked without a considerable force, as the Pass is 14 miles long, and the hills intricate and easy of ascent for Infantry. There is a good made road to "Mhow" and "Burwai." Water from "Chorul" river all the year. Vide Table of Routes.
49	" Kogthana" Pass	6 miles, W	A foot-path practicable for pack bullocks and horses with difficulty. No water, and thick jungle. Foot path leads to "Mhow."
50	"MOTEE JAM" GHAUT		Passable for Cavalry and laden bullocks at present; but large repairs would render it practicable for guns and carts. Thick jungle. Cart tracks lead to "Mundlaisir" and "Mhow." Water near the Ghaut up to January. Difficult to defend, but best place is near the top.
51	"Jam" Ghaut	8 miles, W	Good made Ghaut. A strong gateway over the top, from which 100 men could block the Pass against an army. The rocks might be scaled and the gateway turned by skirmishers, but the post at the gate could not be dislodged without heavy guns. The gateway is double, and of great strength, with a spring of water close by. Scarp rock on either side. A stream of water all the year, half way up the Ghaut. Good cart track into "Mhow," also to "Mundlaisir" and "Mheysir." Thick jungle.
1	"Goragoonda" Ghaut	6 miles, W	A foot-path, passable for laden bullocks and horses. Water all the year from a spring a quarter of a mile from the foot. Curt track to "Maunpoor" and "Mhow," also to "Muudlaisir." Thick jungle.



Who			
No.	Names.	Distance between Passes.	Remarks.
53	"Gora" Ghaut	6 miles, W	Practicable for horses, bullocks, and camels, with difficulty; leads from "Maunpoor" to "Mheysir." No water near the Ghaut after February, up to February water from stream below. Can be turned by Infantry, Thick jungle.
54	"BHYROO" GHAUT	5 miles, W	Practicable for horses and bullocks, but difficult for camels. Water a quarter of a mile from foot of Ghaut up to March. Can be turned by several foot-paths to the westward. Leads from "Maunpoor" to "Mheysir." Dense jungle for eight miles below the Ghaut.
55	"GOOJREE," OR "KIL- NER'S" GHAUT.	5 miles,*W	Very good made Ghaut, with easy slope, and about 12 miles long. Best place to defend is at the "travellers' bungalow" at the top. Several wells on the Ghaut.
56	"NALCHA" GHAUT	7 miles, W	Good Ghaut. Leads from "Dhar" to the "Bombay" goad at "Goojree." Cannot easily be stopped by a small force, as the hills are low and very intricate, and the Pass ten miles long, and covered with thick jungle. No water on the Ghaut. Road into "Nalcha" good, and soil gravelly: road to "Goojree" stony. Since the above was surveyed a made road has been constructed from "Dhar" to "Goojree."
57	"Nalcha" to "Mandoo."	6 miles, W	Cart track, rocky and bad. Pass leads up to "Mandoo," quarter of a mile long. Can be easily defended at the gateway of "Mandoo," and cannot be turned. From the plateau on which "Mandoo" is built, three paths lead to the plain below from the east, south, and west faces; all impracticable for wheeled carriages or guns, and difficult for baggage animals. Each path goes underneath a gateway at the top, where it can easily be defended, and cannot be turned. The hills here are very steep. Water from a spring one mile from "Mandoo" gate.
58	"AMKO" GHAUT, FROM "DHAR" TO "TARRA- POORA."	3 miles, W	Steep path, only practicable for horses and cattle. Cannot easily be turned, as the hills are precipitous. Leads from "Dhar" to the "Nerbudda" at "Durrumpoorie." Water up to February in ravine below.
59	" Oonkala" Ghaut	10 miles, W	Horse and bullock track. Leads from "Dhar" to "Durrumpoorie" and "Munawur." Cannot be defended for want of water after January. Thick jungle. Another road branches off from "Oonkala" to "Dhar," through "Neemkairee." Practicable for horses and baggage animals. Up to January water in ravine on the Ghaut.
60	"Dhar" to "Munawur" via "Sangwee."		Good casy Ghaut, fit for the passage of guns of all calibres at any season. No water near the Pass, which cannot easily be blocked as the hills are passable for Infantry at any point. Thin jungle.





No.	Names.	Distance between Passes.	Remarks.
61	"Byroo" Ghaut	12 miles, W	Passable for carts and guns. Thick jungle. Leads from "Amjeerah" to the "Nerbudda." Foot-paths cross the Range in many places in this neighbourhood, which would render it difficult to block the Pass against an army. No water on the Ghaut.
62	"Tanda" Ghaut	10 miles, W	Leads from "Bhopawur" and the Cantonment of "Sirdarpoor" to the "Nerbudda." Is passable for guns, both field and siege. The latter would require elephant draught. Cannot easily be stopped owing to the undulating and intricate nature of the hills. Foot-paths cross the Range in many places in this neighbourhood. Water from nulla up to January,





FORDS and FERRIES of the "NERBUDDA" RIVER, from "TIMMEROWN," near "SAUGOR," to "HAUMP."

No.	o. Names known by on either side.		nediate ance.	Remarks.
110.			Furlong.	
1	"TIMMBROWN," both sides			Ferry. One large boat and three small canoes.
2.	"JOOIARIE," both sides		6	Fordable in May for foot passengers, camels, and horses only; never fordable for carts. Bed sandy.
3	"Rīcuara," both sides	2	.,;	Fordable for men, horses, and camels in February; for carts in April and May. Banks steep; bed sandy. Cart track to "Deorie."
4	"DEHGAUM," left bank "Sookulpoor."	2	1	Fordable in April and May for carts; for men and horses in February. North bank steep. Cart road leading to "Deorie" ria" "Degaum." Heavy sand on south side.
5	"Putter," left bank"Oosra."	2		Fordable in April for men, camels, and horses only; no cart road to ford. Bed sandy.
6	"Angora," both sides	3.	9.4	Ferry. Four large canoes.
7	"Katleuteh," both sides	2		Fordable for men, camels, and horses in March: for guns and caus in May. Good approach from both sides. Bed sandy. Cart tracks to "Futtypoor" and "Deorie."
8	"Undia," left bank "Nowa Kaira."	1	6.	Fordable for men and horses in March; for carts in May. Good approach from both sides. Bed sandy. Cart track to "Deorie."
9	"Chowrass," both sides	2		Ferry. Four canoes.
10	"BHORASS," both sides	2	2	Fordable for horses and camels in March; for carts in May. North bank easy, south bank steep; bed sandy. Fair-weather roads to "Deorie," "Choonatia" (through "Kunwarra" Pass), "Matta Bareilly," "Chatair," and "Futtypoor."
11	"RAUK," south side "MINA- wur."	2	4	Ferry. Three canoes.
12	" Monur," south side " Pas- sie."	3		At the junction of "Doodye" river. Fordable for camels and horses in middle of November; for carts in the end of December. Pretty good approach from north side. Fair-weather roads to "Chatair" and "Futtypoor."
13	"KETIGAUM," south side "KAIRA."	1		Fordable for men and horses in February; for carts in April. Cart track to "Chatair." Bed sandy.
14	"Koonia," south side "Gur- RORIE."	ŀ	4	Fordable for men and horses in February; carts in the end of April. Bed sandy. Road to "Chatair;" on south side to "Futlypoor."



-	1			
No	Names known by on either side.	Intermedistan		Remarks.
		Miles.	Furlong	
16	"Burna," both sides	2		Fordable for foot-passengers only in May; no approach for carts.
16	"Sewnee, south side "Kantie."	2	6	Fordable for foot-passengers only in May; no approach for carts.
17	"Patrora," both sides		4	Fordable for men, horses, and camels, in end of October. Good approach. Tantia Topee crossed this Ford early in November in his flight to "Futtypoor." Roads, north side to "Chatair," south side to "Futtypoor." Sandy bed.
18	"SERIA," both sides	1-	3.	Fordable in end of November for foot-men and horses, and carts in January. Bed sandy.
19	Dablo, south side "Sailwarra."	2	••	Fordable for foot-passengers and horses in February; carts in April. Good approach. Bed sandy.
20	"PEEPRIA," south side "MA-CHA."	2		Fordable for foot-men and horses in end of January; for carts in April. Good approach. Good cart tracks to "Schagpoor" and "Futtypoor" on south side;" "Kamthon Bareilly," and "Chatair" on north side, Bed sandy.
21	"DHOOMUR," south side "AJRERA."	I	4	Fordable for foot-men and horses in end of January; for carts in April. Good approach. Good cart tracks to "Sohagpoor" and "Fattypoor" on south side; "Kamthon Bareilly" and "Chatair" on north side. Bed sandy.
22	" Mooar, south side " Ban- poor."	1		For foot-passengers only. Fordable in middle of January. No approach.
2 3	"Bootgaum," both sides	3	4	Fordable for men and horses in November; carts in January. Road to "Schagpoor," "Hooshungabad," and "Futtypoor" on south side; "Kamthon Bareilly" on north side. Sandy bed.
24	"Buggilwarra."	2	м в	Ferry; three canoes.
25	"MOTULEBUR," south side "SANKLA."	3		Fordable for men early in January; for earts in March. Bad approach from north side. Sandy bed.
26	"SUNKAIRA," south side	3		Fordable for men early in January; for carts in March. Good approach on both sides. Roads to "Sohagpoor," "Hooshungabad," and "Barree."
27	" BISSAIR," south side "DUP- PARA."	1	4	Fordable for men in middle of December; carts in April. Very good approach from north side. Road to "Sohagpoor," "Hooshungabad," and Barree. Sandy bed.
28	"EESARPOOR," both sides	1		For foot-passengers only. Fordable in end of January. Sandy bed.
29	"GUDDERWASS," south side	4		Fordable for men in December; carts in March. Good road on both sides. Sandy bed.
1	i cir			



No.				
	Names known by on either side.	Intermediate distance.		Remarks.
		Miles.	Furlong.	
30	" BARKUTOH," both sides	1	2	Fordable for men in December; carts in March. Good road on both sides. One large boat. Roads to "Sohagpoor," "Hooshungabad," and "Barree." Sandy bed.
31	"SANKAIRA," both sides	1	4	Fordable for men in December; carts in March-Good road on both sides. Two large boats. Approach difficult on both sides. Sandy bottom.
32	"Denner," south side	3	,,	Foot-passengers in January; carts with difficulty in March. Approach difficult on north side. Rocky bottom.
33	"Nandneer," south side	. 3	3	Fordable for men and camels in middle of November; carts in January. Good approach from both sides. One large boat.
34	"TILLOD," south side "Gu	1	4	Men, camels, and horses in middle of November. No good approach on north side.
35	"Junwassa," south sid	e' 1		For men, horses, and camels only; fordable in March and April.
36	" BEESA KAIREE," south sid		4	Fordable for men, camels, and horses in January; carts in April. Bed sandy. Difficult approach.
37	" NARHAINPOOR," south sid	le 1		Fordable for foot-passengers, camels, and horse in end of October; carts early in December. Deep sand on either side. Fair-weather road to "Hooshungabad."
38	"GUJULAH, south sid	le 5		Fordable in beginning of January for foot-pas- sengers and horses; no cart road to the Ford. Saudy bottom.
39	"HUTNORA," south sid	le 2		Ferry; one large boat.
40	"BUNETTA," south she "Sookarwarra."	de 3		Fordable for foot-passengers in beginning of December; very difficult for baggage animals. Ford is stony and impassable for guns or carts.
4	"Hooshunganan," both sid	es 10		Fordable for Cavalry and camels in the end of November; carts in end of December-
4	2 "BOODNEE," both sides		1 6	Ferry; four large boats, seven canoes.
	3 "BEERRAIREE," both sid		1	Fordable for men and baggage animals only in end of November. No cart road. Sandy bottom.
4	"GOWARIA," both sides		-	Fordable for men and horses in end of Novembers no cart road to the Ford. Another Ford four furlongs lower down like the above, no name.
. 4	"Durra Mow," both sic	les.	5	Fordable for carts in November; and camels and horse early in October. Cart road from the Ford to "Raithee," "Sewnce," and "Doolooria."





No.	Vo. Names known by on either side.		nediate ance.	Remarks.	
1.0.		Miles.	Furlong.		
46	"Neenore," south side	3		Good Ford. Passable for foot-passengers, horses, and camels in October; for carts in November. Three large boats, one cance. Cart roads to "Raithee" and "Sewnce."	
47	"CHARWA," south side	4	2	Stony bottom. Fordable in November for men, horses, &c. impassable for carts. Road to "Raithee."	
48	" Ganjeet," both sides	3		Fordable for carts in November; horses and camels in October. Cart road from both sides. Sandy bottom.	
49	" MURDANPOOR," both sides.		11	Ferry; three large boats, nine canoes. Road to "Sewnee" and "Raithee"	
50	"Mullaye," south side "Haipa."	_3	2.	Ferry; one large boat.	
51	"MUTTIGAUM," south side	1	••	Fordable in March for bullocks, horses, men, and camels only. One large hoat.	
52	"Burra Babree," both sides.	3	5	Fordable in March for horses, bullocks, and men; in April for carts. One boat. Bed sandy.	
53	"DEMMAWUR," both sides	2		Fordable for men in February, and for carts in March. One large boat:	
54	"Amman," south side "Koondgaum."	3	6	Fordable in January for camels and horses; in March for carts. Bed sandy. There is one large boat.	
55	"Nerlkunt," south side "RAMGURH."	3	6	Fordable in March for foot-passengers, and diffi- cult for camels, elephants, &c. Bed sandy. Never fordable for carts.	
56	"Seelkunt," south side "Ramgurh.		3	Fordable in March for men, camels, and elephants only. Bed stony in some parts. Never fordable for carts.	
57	"TIGGALLEE," south side "Goondagaum."	2	4	Fordable in April and May for men, horses, and camels only. Bed sandy. One very large boat. Never fordable for carts. Road to "Hurda" and "Sehore."	
58	" Sorsakheree," south side " Chota Cheepaneer."	1	6	Fordable in February for foot-men and horses; in March for carts. Bed sandy.	
59	" CHEEPANEER," both sides.	2		Fordable in April for men with difficulty. Bed large stones, and some parts rock and sand. There are five large boats and fourteen cauces.	
60	"Brejulgaum," south side	4	3	Ferry; six large boats	
61	"Kurnode," south side "Gothgaum."	2	2	Fordable in February and March for horses and men; for carts in April and May. Bed sandy and large stones.	





No.	Names known by an either side.	Intermediate distance.		Remarks.	
		Miles.	Furlong.		
62	"Drint" or "Bagulatur," south side "Munorkera."	3		Very good Ford. Passable in November for camels and horses; end of December for carts. Bod sandy. Nine large boats. Road to "Sewnee" and "Inchawur."	
63	"Nimawur," south side "Hindia."	4	5	Passable for men and horses, &c., in February; in end of March for carts. Bed stony. Six large boats, eight canoes. Good roads to "Hurda" and all parts of "Mulwa."	
64	"Boorge Rajore," both sides.	7		Passable for foot-passengers only in May. Sandy bed.	
65	" MEERJAPOOR," both sides.	5	1	Very had rocky Ford, and passable for foot-men with difficulty in May-	
66	"JOOGAGURE," or "FUT-	2	5	Ferry; four large boats Roads to "Sutwass" and "Asseergurh."	
67	" Ввиккв," both sides	11	5	Fordable for men, horses, and camels in May; not fordable for carts. Bed large loose stones, and rock.	
68	" Balkeshur"	1	5	Fordable for foot-passengers with difficulty in May.	
69	" Chandourn," both sides	6	2	Fordable in January for men, horses, and camels; in March for carts. Sandy bottom, with a few loose stones.	
70	"PAIMGURH, south side "Gowalerpoora."	16	6	For men and baggage animals only; fordable in May.	
71	" DAHADREE," both sides	3	7	For men only; fordable in April. Rocky bottom. Two large boats. A building, capable of hold- ing fifty men, on the left bank.	
72	" BURKUTGURH," both sides.	12		Ferry; four large boats. Road to "Indore."	
73	"Tun," both sides		2	For foot-men only; fordable in April. Bed rocky, with large loose stones.	
74	"SILANEE," south side	I	7	Ferry; two large boats.	
75	" MANDATTA," both sides	2		For men, horses, and camels, with difficulty; fordable in April. Bed large loose stones.	
76	"Mandatta," south side "Goodurpoora."		- 5	Ferry; nine boats. A bad Ford, for foot-men only in April and May, seven furlongs farther down.	
77	" Kotawah," both sides	1	1	Ferry; two bosts. A building on left bank, capable of holding fifty men.	
78	"BELORA," both sides	2	3	Ferry; with two boats.	
79	" DEHREEA," both sides	1	4	For foot-men only. Rocky bottom. Fordable in	
80	"Kner," or "Burwaye" Ghaut.		6	April. Ferry; with nine boats. A temporary bridge is erected annually, after the rains, by the Civil authorities.	





-		-		
No.	Names known by on either side.	Intermediate distance.		Remarks.
		Miles.	Furlong-	and the same of the
81	"CULGURRA," south side	1	4	For foot-passengers only pfordable in April. Bed stony.
82	"Kuppasstul," south side	* 5		Ferry; with one large boat. Foot men can ford with difficulty in May. Bed foose stones.
83	DOATIA," south side "Kun- KERRIA."	.1	4	For men only; fordable in April. Bed large loose stones.
84	" Cowria," both sides	4		Fordable in April for horses and lightly laden cattle. Bed sand and loose stones.
85	" BHEYGAUM," both sides	4	12/14	Good ford, practicable for men and horses in February carts in March. One large boat. Bed sandy
86	"CHOTA PULRAD," both sides.	2	5	Fordable in May for foot-passengers only.
87	"Soolgaum," south side	3	7	Two large boats and two canoes. Fordable in March for foot-passengers and horses; in May for carts. Bed sandy.
88	"Mundlaisir," both sides.	3	6	For men only; fordable in Murch. Bed rocky. The ford is one mile above at "Mundlaistr." There is a ferry, with one steamer, eight large bouts, and numbers of canoes.
89	"Knul," south side "Ak- HARFOOR."	15		Fordable for men in November; in January and February for carts. Bed stony, and rocky in parts. Six to eight large boats and several canoes. Made road to "Sindwa" and "Mhow." Trestle bridge in the dry season.
90	"Durrumpoorie," both sides.	10		Perry; one large boat and one canoe. One mile above "Durrumpoorie" there is a bad ford, passable for foot-men only in April and May.
91	"HUTNOW," south side "WURRECHATUR."	2	1	Good ford, passable for foot-passengers and baggage animals in December; carts in Febru- ary and March. Sandy bottom with a few small stones.
. 792	"Soolgaum," south side "Bamungaum."	. 2	2	Ferry; one very large hoat and two canoes. Half a mile below is a ford for foot-passengers, but very bad; passable in March, Road to "Dhar" and "Sindwa."
93	"IMLERTUR," both sides	5	4	For foot-passengers only; fordable in April. Stony and rocky bed.
. 94	"RUTWA," south side "NUL-	1.		Ferry; one boat.
95	" BURDA," both sides	3		Ferry; one boat.
96	"OORDANA," south side	.3	4.	Fordable in January for horses, camels, &c. for carts in March and April. Stony bottom. One large boat and two canoes.
97	"SAILMULDA," both sides	2	2	Ferry; one large boat-
	A A		18-	4



No.	Names known by on either side.	Intermediate distance.		Remarks.
		Miles.	Furlong.	
98	"Achoda," south side "Nanawunda."		7	Ferry; one large boat-
99	"YEKKULBARRA," both sides.	2		Ferry; one pretty large boat.
100	"GANGLEE," both sides	- 2	2 .	For foot-men'only; fordable in March and April Bed sand and stones. One boat.
101	" Mulwarra," south side	2	6	Ferry; one boat
102	" Badoolgaum," both sides.		7	For foot-passengers only; fordable in April and May.
103	".CHIKUDDA," south side "BURWANEE."	2	4	Good ford, passable for horses, camels, &c., in December. Tantia Topee recrossed the "Ner- budda" by this ford in December with diffi- culty. Bed sand and small stones.
104.	"Dainur," and "Dhurun- kote," south side "Bijas- soon."	9		For foot-men horses, camels, &c., in November; carts for March. Bed stony, and rolling stones.
105	"BHITRARA," both sides	24	of the	For foot-men only; fordable in May. Bed stony banks steep.
106	" AUNJUNWARRA," south side WURWALLEE."	6		For faot-men only; fordable in March. Bed small rolling stones; banks steep.
107	" Deekueda," south side "Воосна.	. 2	4	For foot-men only; fordable in March. Bed stones, banks steep.
108	" KAKURSILA," both sides	4	2	For foot-passengers only; fordable in May. Bed small stones, and banks steep.
109	"SIKA," south side "SEL- GURRA."	4	-S.	For foot-men only; fordable in April. Bed small stones, and banks high-
110	" HAUMP," both sides.	2		For foot-men only; fordable is May. Bed stony, and banks steep.

NOTE — Owing to changes in the bed of the "Norbudda" a considerable difference was found in many of the Fords-since the Madras Route book was framed, more especially in the Fords east of Hooshungabad.



TABLE of FORDS of the "TAPTEE" RIVER.

-				
No.	Names of Fords or Roads.	Nature of Ford.	Nature of Banks.	Remarks.
1	"Mohota" to "Jawra."	Bed sandy	Banks low and	Good cart ford on the "Baitool" road. River fordable in November.
2	"Damjeepoora" to "Meil- ghat."	Do	Banks easy	For cattle; no cart ford. Fordable in November. ("Meifghaut" is deserted.)
3	"Sendwal,"	Do	South bank rather high.	Cart ford, leads from "Khundwa" to "Gawulghur" in Berar; fordable in November A boat-
4	"Goondree" to "Dhar."	Bed gravelly-	Banks steep	Foot-path. South bank very steep, leads from "Sendwal" to "Zynabad." Fordable in November. A boat.
5	"ROORWAH" TO "DES-	Do	Banks low	Cart ford. Fordable in November
6	"Nusseerabad" to "Linga."	Do	Banks easy	Foot ford. Passable in November.
. 7	"LIMBOLA" TO "OOMURDA".	Bed loose stones.	Do	Cattle ford. Do. do.
8	"Bhooranpoor" to "Zy- nabad."	Bed gravelly.	Do	Cart ford, Fordable in October. A boat.
9	" BHOLDA" TO " DIGGEE."	Do	Banks high :.	Cart ford-
10	"Ватнкнева" то "Go-	. Do	Do	Cart ford. Easy banks. Fordable in October.
11	"Nachunkhera" to	Do	Do	Fordable in November.
12	" PATONDA" TO "DHODA."	Bed sandy	Dø	Do. do.
· 13	"Untoorlee"	Do.	Do	Do. do.
14	"DHAMUNDA" TO "THAEE- LA."	Do	Banks low	Do. do.
15	"Pimpree" to "Jeegoo."	Do.	Do	Do₁ do₁
16	"Coolee"	Do.	Do	Do. do.
17	"Moondowda" to "Ko-	Do	Banks steep .	Do. do.
18	"Kandail" to "Punch-	Do	Do	Do. do.
-1				



TABLE of FORDS of the "CHUMBUL" RIVER.

No.	Name of Fords or Roads.	Nature of Ford.	Nature of Banks.	Remarks.
1	"SAUGOR" TO "DIK-	Bed sandy	Banks casy.	Catt ford. Passable a day after heavy rain.
2	"B BAITMA" TO "DHAR."	Rocky and sandy.	Rather diffi- cult.	As above
3	"DEYPALPOOR" TO "DIK-	Do	Banks easy	D04
4	"DEYPALPOOR" TO "DHAR."	Do	Do	Do
5	"Deypalpoor" to "Bur- nugger."	Bed rocky, difficult for carts.		Cart ford. Passable a day or so after rain.
6	"Gootumpoor" to "Bur-	Do	Do	As above.
7	"Burnugger" to "Fut- tebad" ("Dungwarka" Ford.)	Rocky and sandy.	Do	Cart ford. Passable seven days after heavy rain.
8	"Burnugger" to "Oojein" ("Chinchodia" Ford)	Do	До	Cart ford. Passable a day or two after heavy raim
9	"Jehangeerpoor" to	Sandy	Banks high.	As above-
10	"JEHANGEERPOOR" TO	Do	Banks disti- cult.	Cart ford, Passable five days after heavy rain.
11	"Kursode" to "Ooneil."	Rocky, with rolling stones.	Do	As above,
12	"Kachrode" to "Ooneil."	Bed rocky, and with roll- ing stones.	Banks high.	. Cart ford. Crossing rather difficult. Fordable eight days after heavy rain.
13	"ROONEEJA" TO "GOORA	Bed stony and sandy.	Do	Cart ford. Passable eight days after heavy rain.
14	"Kachrode" to "Mehid- poor"	Rocky, with small stones	Do	Cart ford. Passable five days after heavy rain.
-	1	-		





TABLE of FORDS of the "PARBUTTEE" RIVER.

No.	Names of Fords or Roads.	Nature of Ford.	Nature of Banks.	REMARKS
1	" Gajna" to "	Bed rocky and stony.	Low and easy banks.	Good cart ford on "Mhow" and "Saugor" road. Fordable a day after heavy rain. A boat.
2	" Аѕнта"	Gravelly	Banks low and easy.	Good cart ford on the "Nursingpoor" and "Soojawulpoor" roads. Ford- able a day or two after heavy rain.
3	"Umlah" to "Myana- Poor"	Bed stony	Banks high	Cart ford. Fordable three days after heavy rain,
4	" Umlah" to "Soojawul- poor.	Bed sandy and gravelly.	Ъо	Do. do. do.
5	"Sehore" to "Soojawul- poor."	Bed stony	Banks low	Cart ford. Fordable several days after heavy rain.
6	"SEHORE" TO "KOORA-	Bed sandy and gravelly.	Do	Do. do. do.
7	"KURDOND" TO "DOORA-	Do	4999	Cart ford. Fordable as above, A boat.
8	" HINGONIA" FORD	Bed stony	Banks low	Do do. do.
9	" Devipoora" to "Sakah."	Do	Do	Do. do. do.
10	"Nursingurh" to "Bair- seea."	Bed stony and sandy.	Banks steep .	Cart ford. Passable six days after heavy rain.
11,	"Lukeenwass" to "Sin- dorah."	Do	Do	Cart ford. Passable eight days after heavy rain.
12	"NYAKILLA" TO "SOOTA-	Bed rocky	Banks high	Foot-path. Passable eight days after heavy rain:
13	"Donger" to "Sootalia"	Bed sandy	Do.	Foot-path. Fordable in November.
14	"BURSUD" TO "BEDOWRA."	Do	Do	Fordable in November
15	"NEEMBAIRIE" FORD ON THE "BOMBAY" AND "AGRA" ROAD.	Do	Banks easy	Fordable in November.
1		1		



TABLE of FORDS of the "MHYE" RIVER.

No.	Names of Fords on Roads.	Nature of Ford.	Nature of Banks.		REMARKS.	
1	"Sindarpoor" Ford	Roeky	Banks casy	Fordable for rain. No	earts a day boat	or so after
2	"KATTEE KUNNA" FORD	Bed stony	Banks high	Do.	do.	do.
3	"Labria" to "Raeepoo- ra" ("Kotree" Ford.)		Banks casy	Cart ford- No boat-	Passable	n November.
4	"RAJODE" TO "JAMBLEE."	Do	Do.	Do.	do.	do.
5	"PITLAWUD" TO "SIMUL	Gravelly	Low and easy	Do.	do.	do
6	"PITLAWUD" TO "RUT LAM ("CHAYEN" FORD,)		Banks high	Cart ford.	Passable in	November.
7	"PITLAWUD" TO "RUT		Banks low .	Do-	do.	do.
8	"ROWTEE" TO "KHOOSUI GURH" ("KAISURPOORA FORD.)		Right band difficult to carts.	Do.	do.	do.
9	(" PARLIA" FORD.)	son.		1		THE P.
10	"SEETA" FORD	Stony; diff cult for cart	i- Low banks. s.	Difficult for vember.	or carts. F	ordable in No-
11	"BANSWARRA" TO "RU	r-Stony	. Banks high	. Cart ford.	Passable	in November.
19	"Boongra" to "Bu RODE" ("BORERKHE FORD.)	n- Foot ford .	Do.	- Cattle for	d.	
13	"Boongra" Ford	Do.	Do.	Do.		
1	4 "LOHAREE" FORD	Do.	Do.	Do.	4	and the
1	"Sabra" to "Lonare	E." Stony; cat	tle Do-	Do.	* Mary X	
1	GURHEE" TO "SAT	rg- Stony	Do.	Cart, ford	. Passable	in November.
]	7 "HUTNORA" TO "G	UR- Do.	Do-	Do.	do.	do.







TABLE of FORDS of the "KALEE SIND" RIVER.

No.	Names of Fords or Roads.	Nature of Ford.	Nature of Banks.	Remarks.
l	"Indore" and "Sehore" Road-	Rocky	Difficult	Cart ford. Passable a day after heavy rain.
2	"Sonekutch" Ford	Do	Banks low	Cart ford. Passable two days after heavy rain.
3	"Sonekutch" to "Soon- dursee."	Sandy and rocky.	Banks high and difficult.	Cart ford. Passable in October-
4	"Soondursee" Ford	Sandy bed and rocky.	Banks high	Do. do. de.
5	"BHENSRODE" TO "SAJA- POOR."	Sandy	Do	Do. do. do.
6	"SARANGPOOR" FORD	Made cause- way.	Banks casy, made road.	Cart ford. Passable in October. A boat.
7	"Buragaum" to "Kuj-	Bed stony	Easy	Cart ford. Passable in October.
8	"NULKHERA" TO "CHA-	Stony	Do	Do, do. do.
9	"SOOSNEER" TO "CHA- PEYRA."	Do	Difficult	Do. do. do.

TABLE of FORDS of the "BETWA" RIVER.

			and the second	
No.	Names of Fords or Roads.	Nature of Ford.	Nature of Banks.	Remarks.
1	" BHOPAL" TO "RAISEEN."	Bed sandy	Banks steep.	Cart ford. Passable a day or so after heavy rain.
2	"Punjnaisir" to " Lama- khera."	Bed stony	Good crossing	Do. do. do.
3	"GOOLGAUM" TO "BHILSA"	Bridge		A bridge on the "Saugor" road.
4	"BHILSA" TO "BAIR- SEBA."	Bed stony and sandy.	Banks low	Cart ford. Passable a day or two after rain.
5	"GURLA" TO "GOOLAL	Bed rocky and stony	Banks easy	Cart ford. Passable in October.
6	"Gunla" to "Gunj Basoda."	Bed heavy rock.	Do	Do. do.
7	"GUNJ BASODA" TO	Bed rocky and small stones.		Do. do.
8	"Gunj Basoda" to	Bed sandy	Banks high	Cart ford.
9	"GENJ BASODA" TO	Bed rocky and sandy.	Do	Cart ford. A boat.
10	"Oodeypoor" to" Sironj."	Do	Do	Do. do.
11	"BHOWRASEE" TO "KOOR-		Do. 4	Do. do.



(iixx)

GL

TABLE of FORDS of the "SIPRA" RIVER.

No.	Names of Fords or Roads.	Nature of Ford.	Nature of Banks.	Remarks.			
1	"AGRA" AND "BOMBAY" ROAD.	Made cause- way.	Easy	Good easy crossing. Fordable a day or so after heavy rain. A boat in the rains.			
2	" Dewass" and "Sameer."	Good sandy ford.		Cart ford. Passable a day or so after rain.			
3	"Oojein" to "Indore"	Ford and stone bridge.		Good ford, Banks high, Bridge rather dilapidated at present.			
4	"Oojein" to "Ooneil".	Bed sandy	Do	Good cart ford. River passable a day or two after rain.			
5	"Oojein" to "Mehid-	Bed sandy and stony.	South bank steep.	Good easy ford. Passable in October. A hoat.			
6	"Mehidpoor" to "Oo-	Bed stony	Banks diffi- cult.	Cart ford. Passable in October.			
7	"MEHIDPOOR" TO "KACH- RODE."	Bed gravelly and stony		Cart ford. Passable in October. Several boats.			
8	"Mehidpoor" to "A-	Stony	Easy	Cart ford. Passable in October. A boat.			
9	" Alote" to "Burrode."	Do	Do	Do. do. do.			

TABLE of FORDS of the "NEEWUJ" RIVER.

No.	Names of Fords or Roads.	Nature of Ford. Nature of B			Banks.	REMARKS.			
1	"Ashta" to "Polye" ("Runoogenj" Ford.)	Bed sand	y	Banks h	igh	Cart ford. so after rai		eight days or	
2	"Soojawulpoor" to	Do.		Do.	٠.	Cart ford. No boat.	Passable	in October.	
3	"Soojawul" to "Sarung- poor."	Do.	9.5	Do.	•	Do,	do.	do	
4	"Foolein" to "Sarung- poor."	Do.		Do.		Do.	do.	do.	
5	"Foolein" to "Kuj.	Do,		Banks e	easy.	Do.	do.	do.	
6	"Pachore" to "Sarung- poor."	Bed stony		Banks 1	iigh .	On the " Ag above. Or		Fordable as	
7	"BHOPALPOOR" TO " KUJ- NEER."	De-	* *	Banks of	easy.	Cart ford.	Fordable in	October-	





NOTES ON FORTS.

Having been prohibited by the Agent Governor General for "Rajpootana" from making surveys of the Forts in that district, and having been jealously watched by the Native authorities who were aware of the prohibition, I am unable to furnish regular plans of the several Forts, and can only afford such information as I was able to collect from personal observation and the roughest measurements.

FORT OF "SALOOMBER."

"Saloomber"is, properly speaking, only a walled town; but there is a high hill rising over the town on the north side, which is rudely fortified by a few bastions built of loose flat stones, incapable of carrying guns; these are connected with one another by weak walls of the same material.

Half way up the hill, and about 750 yards from the town wall, there is a small fort 80 yards square, which, in 1861, mounted 4 guns. The walls are strong, and are, at point A, of accompanying sketch plan, 11 feet high on the outside, 7 feet on the inside, and 5 feet thick at the top. This "Balla killa," as it is called, completely commands the town B, tower C, and the "Neemuch" road at point D, but is in its turn commanded from the small enclosure E, and by the ridges F and G at from 350 to 500 yards. At the time I visited "Saloomber" the "Thakoor" or Chief was constructing a new wall from point I to the gate J, and several new bastions, as well as strengthening the tower K.

The town wall is old, and though built with mortar, is not strong enough to resist 18-pounder guns for more than a few hours. There is an inner wall, which takes one by surprise after entering the town at the "Soorajpole" gate; inside this





inner wall there is a very closely packed town and a good bazaar.

On the west side there is a lake close to the walls, on which is built the "Rajah's" or "Thakoor's" palace.

The chief difficulties lie in the approaches to "Saloomber."

There are three, but they are all indifferent cart tracks, through a poor and difficult country, though with a little trouble siege guns can be taken by them.

Should a force proceed to "Saloomber" from "Neemuch," it would have to go by the "Oodeypoor" road as far as "Karowda," and thence turn south to "Korabur" and the "Dabur" lake. The road must be repaired in several places to make it passable for heavy guns, and it crosses the bed of a dry river several times, through deep sand, which would cause much delay on a march. The road winds through a mass of low hills, thinly covered with scrub jungle.

From "Guzerat" a force would move via "Doongurpoor," or "Gurriatkote," and "Saugwarra." A road fit for guns runs from both those places to "Bunkora," and thence to "Asspoor" and "Saloomber," this would also be the route from "Banswarra."

There appear to me two ways of attacking "Saloomber."

1st. By seizing the hill overlooking the "Balla killa" and town; and 2nd, by breaching the town wall at point LM, where it is 15 feet high on the outside, and 6 feet thick at the top, and about 8 at the bottom. At this point the ground is nearly on the same level inside as outside.

The former appears the best mode to adopt by a force operating from the "Neemuch" side, as I do not think that an army with guns and baggage could be moved round to the other point of attack on the south side, without much loss.

The hill is steep and covered with scrub jungle, but not too steep for active skir-





mishers, who, in the state it was in 1861, could easily scramble over the rudely built wall which surrounds the summit. This accomplished, the rest would be easy, as the summit, at easy rifle range, completely commands the "Balla killa," and it, in its turn, commands the town and other bastions.

In attacking from the south side advantage might be taken of rising ground, with a Mussulman burying-ground on it, 450 yards from the point LM, which would be the best place to breach the wall.

The stream between this point and the walls is nearly dry in the fair season, and can be crossed at any point.

It would be difficult to cut off the retreat of a "Saloomber" garrison without a powerful attacking force, owing to the proximity of hills, and thick jungle on the east and west sides. There are gardens on the south-west side of the town, near the lake and "Oodeypoor" gate, which would give trouble.

A sketch plan and an elevation sketch of the hill taken from the west side are attached.

HILL FORT OF "GOONOORGURH," IN THE "BHOPAL" COUNTRY.

"Goonoorgurh" is a hill fort 12 miles north-west of "Hooshungabad," naturally of great strength, and is surrounded by thick jungle, and a very difficult country for many miles.

It is built on a spur jutting out from the main range of the "Vindyas," and has two lines of scarp rock, which completely surround the position, except at a narrow ridge which connects the fort with the main range. The lines of scarp are rudely built upon, and here and there loose stones are piled up into rude bastions.

There is an inexhaustible supply of good water in the fort.



GL

The most assailable part is the narrow neck of land abovementioned; it has a ditch cut across close to the wall, which is here very strongly built, and in a double line, with strong bastions. The ditch is 20 feet deep, the wall 25 feet high, and 10 feet thick.

To the north, and completely commanding the fort, is a hill 1,000 to 1,200 yards distant from the fort, and accessible for heavy guns, with some labour; guns can also be taken from below by the "Mohrum" ghant to a plateau on the north-east,

There is a wall built across the south end, which forms it into a sort of citadel, but of no strength after a footing has been gained in the upper fort.

There are two encamping grounds; at "Kunpoora," 5 miles to the south-west, and another place 5 miles on the "Bhopal" and "Mohrum" ghaut road; none nearer the fort.

There is only one footpath (at the south angle) leading up to the fort. This path is very steep and entirely commanded. There are no guns at present in "Goonoorgurh."

FORT OF "CHOKIGURH," IN THE "BHOPAL" COUNTRY.

"Chokigurh" fort is situated on a hill about 500 feet in height, and consists of two distinct lines of fortifications, each line being a stratum of perpendicular rock, rudely built upon at all the weaker points. The citadel or upper tier is of great strength, and has an abundant supply of water from a tank and a spring (the latter enclosed by an out-work which runs out at the south-west angle of the citade!).

The hill is covered with dense jungle.

There is a ridge on the south side connecting the fort with the main range of hills. This as usual is cut across, and a strong high wall defends this weak point.





(xxvii)

Gans can be taken up this ridge (with great labour) by the dotted line AB. This was done when the fort was besieged by the Marathas many years ago, and to prevent a recurrence of this, the ridge has been cut across a second time at point C.

The wall on the side of the ridge is 23 feet high and 12 feet thick; there is a ditch 15 feet deep by 15 broad, cut through solid rock, and at too great a distance from the wall to he filled by the debris of a breach. The ground level is the same outside and inside the wall.

The only place to escalade is at point D, 50 yards to the north of the "Amko" gate, on the east side. The gate might also be blown in, but it would be next to impossible to surprise an enemy at this point as to reach it an attacking force must either skirt round from point C or by the dotted line EF.

There is encamping ground on the north side with streams of water, which dry up in May; all the country round is for the most part covered with thick jungle.

There are only 4 guns at present in the fort.

There are fair-weather roads to "Chundpoora," "Barrie," and "Burtipoor."

THE FORT OF "MEHEYSIR" ON THE "NERBUDDA," SOUTH OF "MHOW."

Is situated on the banks of the river, 6 miles west of "Mundlaisir."

The fort is slightly elevated above the surrounding plain, and the town lies on the north and west sides.

On the east side there runs a deep ravine with several branches, and a large fortified temple which would form a good basis of operations against the fort. The best place to breach is at point K, 40 yards from the river bastion on the castern side. At this point the wall is 9 feet thick, and the ground level is the same on the outside and inside.





The glacis appears a little steep, but it is cut into ridges by the sheep and cattle continually grazing on it, so that a storming party would have no difficulty in running up to a breach.

An assaulting force could move up the side of the "Nerbudda" river, and until within 30 yards of the breach cannot be observed.

Holkar's palace is in the south-west corner of the fort, which is densely packed with tiled and inflammable houses.

There are 12 guns now in the fort.

THE FORT OF "BHOPAL."

The fort of "Bhopal" or "Futtergurh" adjoins and commands the city of "Bhopal," it is small, and of no strength, as it is commanded from a hill on the north side. This hill is about 800 yards distant, and is accessible for guns on the east and north-east sides. The walls of the fort are 10 feet thick at point A, which would be the best place to breach from the hill.

The city is surrounded by a wall on three sides, and on the fourth by the lake of "Bhopal."

The fort is supplied with water from the lake

The fort is well supplied with guns and ammunition.

THE FORT OF "RAISEEN," 33 MILES EAST OF "BHOPAL."

The fort of "Raiseen" is situated on a rocky hill, 300 feet high, with a small town underneath the east end.

The fortifications are old, and of the rudest description, but the position is formidable from the precipitous nature of the hill, and a line of rock which runs round the summit.

At the west end the fort is divided from an adjoining ridge by a deep cut,





which is overlooked by a high and badly built bastion A, since fallen down.

The fort is well supplied with good water (from tanks), and there is a small village inside the walls.

There are gateways on the north and south sides respectively, both are very old and out of repair, but with the large quantity of loose flat stones procurable inside the fort, a few days' labour would render them very strong.

There is a hill on the north side within range of rifled guns, but quite separated by a valley from the fort.

The weak point is at bastion Λ , at the west end.

Guns cannot be taken up the adjoining ridge, owing to a line of rock all round the top, but riflemen on this ridge could effectually cover an attack at bastion A.

Encamping ground, with a stream of good water, one mile to the south-west, also on the east side with inferior water from tanks.

There were in 1860 twelve serviceable guns in the fort, but since the bastion A has fallen down, the guns and garrison have been withdrawn.

Good fair weather roads to "Bhopal," "Bhilsa," and "Hooshungabad."

HILL FORT OF "RAATGURH," NEAR "SAUGOR."

The hill fort of "Raatgurh" is situated on the "Mhow" and "Saugor" road. It is built on a high rocky hill overlooking the "Beena" river, which is here very deep, and from 80 to 100 yards wide.

On three sides the hill is steep, with a line of rock round the summit, which has been built upon and strengthened in every way.

On the east side the hill is built across by a strong wall with a dry ditch; but after the capture of "Raatgurh" by Sir Hugh





Rose's force in 1858, the bastions and many of the parapets were thrown down, and now continue in that state.

There is a thin wall from A to B of the annexed plan inside the outer wall on the eastern face.

The ditch is near enough to the wall to get partially filled up by the debris from a breach, as was found to be the case in 1858.

At point C the ditch is not deep, and ladders would not be required for the purpose of descending into it.

· Guns, both field and seige, can be taken up the hill (as shown in the dotted line of the plan) through the jungle without being exposed.

Like almost all Indian hill forts the weak point is where the fort is divided from the neighbouring spur.

In 1858 it was taken by establishing a breaching battery at point D of the plan; the guns, having been dragged up the hill by working parties by route marked on the plan. The wall was breached in about 30 hours.

The fort is well supplied with water from a large tank at the N. E. corner.

The "Beena" river is not fordable any where near the fort, but there are foot fords above and below. There is a deep rocky cart ford about a mile below the fort, and a fine bridge on the "Saugor" road.

The encamping ground is open, and situated on the "Saugor" road quite out of range of the fort.

There is a small and poor town below the north side of "Rantgurh fort."

The gateway is very strong, and as usual in Indian forts well covered.



THROUGH ROUTES.

No. 1—ROUTE from "MHOW" CANTONMENT to "SAUGOR," via "TILLORE," "ASHTA," "SEHORE," "BHOPAL," "BHILSA," "GARISPOOR," and "RAATGURH."

Division or De- scription	Nearest Çivil	Names op Stages.	Dista	faces,	Road and Soil.	Water,	· Supplies.	Remakks.
of Terri- tory.	Authority.	•	М.	F.			cabbana	13.0 m. a. 31. A. 31.
H LEAR.	*	Fiom MHOW CANTON- MENT to Fillore."	13		For the first 4 miles the cart track runs over black soil, thence over gravelly soil.	nulla-	- A	275 houses; encamping ground to the west of village. At 1 m. 5 f. "Goojurkhera," 15 houses; good made road to this from "Mhow" Cantonment. At 8 m. 3½ f. n tank on the left of road. At 10 m. 7½ f. "Burduree," about 1½ f. to the left of road, 13 houses. At 12 m. 4 f. "Chownee," 50 houses; and a well.
RA A OF "D.W. S."	Goner 18 Agent a Indore	* Ragoogurn	15	71	Road and soil as above,	From 13 wells and a tank.	From 13 shops	105 houses; a travellers' bungalow; encamping ground to the S. E. near travellers' bungalow. At 3 m. 4 f. "Moondla," 16 houses, and an well. At 4 m. 5 f. "Souwa," 25 houses, and a well. At 8 m. 3 f. "Merud," 63 houses, 3 shops, and 1 tank. At 9 m. 74 f. "Bowla," 75 houses, I well, and "Seepra" river. At 12 m. 3 f. "Gellee," 31 houses, I well, and a tank. At 14 m. 3 f. "Akberpoor," 50 houses, water from 3 wells.
BOINBIA, "MALWA."	Governor Ge	HATKA PERPLIA	g	1	Fair weather road, prin- cipally black soil.	6 wells and a nulla	Abundgnt, 75 shops	600 houses; encamping ground to the E. of villace. At 1 m. 5½ f. cross a low range of hills by an easy ghaut, thick low jungle on the ghaut. At 4 m. 5½ f. "Kurnawud," shout 3 f. to the right, 250 houses, 6 shops, 2 wells, and a nulla. At 5 m. 5½ f. cross "Sundla" nulla, high banks, bud sandy and rocky, 40 yards wide. At 8 m. 7½ f. cross a large nulla, high banks, bed rocky, 30 yards wide.
80		"TUPPA"	52	44	Road good, partly through thick jungle; soil black	l well and a nulla	5 shops	105 houses; travellers' bungalow; encamping ground near bungalow. At 2 m. 4½ f. cross "Tuplee" nulla, 26 yards wide, hed rocky, water for 7 months. At 2 m. ½ f. "Khujooria," 20 houses, 2 wells, and a nulla. At 5 m. "Susooldia," 40

or De-	Nearest Civil Au-	Names of Stages.	Distan	ices.	Road and Scil.	· Water.	Supplies;	Renarks.
tory	thority.		ы.	F.	10,17	contract to	14.	
		Brought over	52	334				houses, 3 wells, nullah and springs. At 6 m. 5\frac{1}{4}f. cross "Kalee Sind" river, banks difficult, bed rocky, ford bad, 30 yards wide, fordable I day after heavy rain. At 8 m. 4\frac{1}{4}f. cross a large nulla, high banks, bed sandy, 28 yards wide. At 8 m. 5\frac{1}{4}f. "Golla," 20 huts, 2 shops, nulla and well. At 8 m. 7\frac{1}{4}f. recross the nulla, hed sandy and rocky, dry soon after heavy rain, 28 yards wide.
"Manwa."	nat "Shore."	" Gajna."	10	2	Country pretty open; a cart track; soil black.	6 wells	Limited	22 houses; encamping ground to the N. of village. At 6 f. "Hurjeepoora," 12 huts, 2 springs and a nulla 2 f. to the right. At 1 m. 24 f. "Goosutt," 16 huts, 2 wells. At 1 m. 22 f. cross nulla, steep banks, bed muddy, 52 yards wide, fordable one day after heavy rain. At 2 m. 44 f. cross a low range of hills, easy ascent, thick low jungle. At 7 m. 14 f. "B Koorlee," 30 houses, 8 wells. At 8 m. 3 f. "C Koorlee," 75 houses, 2 shops, 6 wells 1 f. to the left.
"Ввораг.	Political Agent	"Аѕита."	9	б	Country open; cart track, impassable in wet weather.		Abundant	A considerable town, bazaar and travellers' bungalow; encamping ground good, near travellers' bungalow. At 2 m. 3 ½ f. "Bunduvia" or "Budgaum," 129 houses, 1 shop, 6 wells, 2 tarks, and a nulla. At 3 m. 3 f. cross a nulla, bed gravelly, 19 vards wide, water for 8 months. At 4 m. 3 f. "Burkhera," 75 houses, 1 shop, 3 wells, and springs. At 4 m. 7½ f. cross a nulla, bed muddy and gravelly, 16 yards wide, water for 7 months. At 6 m. 1 f. "Parolia," 35 houses, and the river "Parbuttee." At 6 m. 6 f. cross "Parbutee" river, low and easy hanks, bed rocky, 52 yards wide, a boat kept up at "Arolia" and "Parolia" ghaut in the rains, fordable in October. At 10 m. 7½ f. "Mungajpoora," 6 huts, and 2 wells.
	7	"UMLAR"	1.1	01/2	Cleared road; black soil-	Wells	4 shops	100 houses; good and open encamping ground N. E. of village. At 1 m. 6\frac{3}{4} f. "Futtapoor," 30 houses, and "Pupnus" river. At 5 m. 5\frac{5}{2} f. "Baldakheree," 25 houses, water from nulla and



		-					wells. At 8 m. $1\frac{7}{2}$ f. "Kotree," 150 houses, 1 shop, wells, and nulla. At 10 m. $3\frac{1}{2}$ f. "Lusooldia," 25 houses, water from a nulla. At 11 m. 3 f. "Gadrakheree," 10 huts, and 2 wells.
	"Sehore."	12	7	Ditto	River and wells	Abundant	Cantonment, and residence of the Political Agent. At 2 f. "Sonda," 20 houses, and "Ajnar" river; cross "Ajnar" river, bed rocky, high banks, 30 yards wide, fordable I day after heavy rain. At 3 m. 7½ f. "Khokrye," about 5½ f. to the right of road. At 6 m. I f. "Gattakheree," about 6 f. to the right of road. At 8 m. ½ f. "Goodhehlee," 40 houses, wells, and milla. At 9 m. 5 f. "Dhekia," 15 houses, and 3 wells.
at at Senore.	"Книгоопете."	10	52	Ditto. Cleared rond	2 wells	4 shops	600 houses, a large dhurumsalla; good and open encamping ground. At 3 m. 2 f. "Peeria," 15 houses, and a well. At 4 m. 2 f. B Tcona," 40 houses, 1 shop, and 3 wells. At 8 m. 3 f. "Funda," 200 houses, 4 shops, and several wells. At 10 m. "Khorkheree," 10 houses, and 2 wells.
Folitical Ager	"Вяораі."	10	1	Ditto	Abundant	Abundaut	A large town; encamping ground extensive, on the "Bhilsa" road, At 2·m. 2½ f. "Kalookheree," 10 houses. At 4 m. 5½ f. "Bysakheree," 20 houses, and several wells. At 7 m. 6 f. "Bhungeepoora," 25 houses, water from wells. At 8 m. 2 f. ascend "Lall" ghaut.
	" CHOPRA."	5	5	Cleared road	3 wells	3 shops; supplies moderate	Good encamping ground on an open plain W. of town; country open and cultivated. At 1 m. 13 f. "Cholah," 30 houses, 2 wells.
	"Guni."	11)	33	Cart track (qleared)	Abundant, from 5 wells.	Abundant, from 20 shops.	Good and extensive encamping ground N. of town. At 2 m. 6\frac{3}{2} f "Sookee Sewneea," 40 houses, I shop, and I tank, water for 6 months, after that it is produced from "Gurmoola," I mile off. At 6 m. 1\frac{3}{2} f commence descent of "Ballum" ghant, made road. At 7 m. 5\frac{3}{4} f. "Ballampoor," 20 huts, "2 shops, I tank, water for 10 months, 2 furlongs left of the road.
	"Goolgaum."	9	-	Cart track ; soil black, occasionally gravelly.		5 shops ; supplies abundant.	Good and extensive encamping ground near tank At 4 f. Amboree, 175 houses, 4 shops, and 3
	Carried over	146	2			1	wells. At 1 m. "Saunree," 10 huts, and "Go-

XXX		
1 XX	5 e	
×	50	
7.	56	
And .	4	

Samuel Contract			-, 1			3000	2	
Salar Tarvi-	Nearest Civil Au- thority.	NAMES OF STAGES.	Dista M.	P.	Road and Soil.	- Water.	Supplies.	Remarks.
MATAN " Aldner	Political Agent at "Schore"	Brought over	146		Cart track, soil black, occasionally gavelly. Cart track over mixed soil.	veral wells and river "Betwa."		raphuchar" river, bed rocky, and 50 yards wide, banks low, good crossing; road and country flanked by thick jungle down to "Naroda." A large town; encamping ground near travellers' bungalow. At 1 m. 2 f. "Kuroondia"; country covered with jungle. At 3 m. 2½ f. "Kanakheree," 50 houses, 2 wells; country, open and cultivated up to "Bhilsar." At 6 m. 3½ f. "Rungace," 13 houses, and water from "Betwa" river; cross "Betwa" river by a bridge near "Rungace." 60 houses; encamping ground. W. of village. At 7 m. ½ f. "Purlad," 30 houses: water from "Newon" river, furlong to the right of road. At 7 m. 3½ f. Gross "Newou" river, 100 yards wide, bed sandy, banks high, fordable a day or so after heavy rain. At 8 m. 3.f. "Norott," 2 huts and the "Siew" river. At 8 m. 4½ f. cross "Siew" river, 100 feet wide, bed rocky, banks easy, fordable 4 hours after heavy rain. At 9 m. 6 f. "Hirnee," 20 houses, 2 wells.
		"Garruspoor.",	12	4	Cart track over black	Abundant	Supplies from 15 shops.	352 houses; encamping ground near travellers' bungalow. At 1 m. 5\frac{3}{2} f. "Patnie," 35 houses, 3 wells, 1 shop. At 3 m. 1\frac{1}{2} f." Muddeepnor," 30 houses, 2 wells, and a tank. At 5 m. 5 f. "Attarcekhyra," 40 houses, 2 shops, and 4 wells. At 9 m. 2 f. "Monora," 125 houses, 4 shops, water from 4 wells.
		"Baguodra"	9	13	Godd cart track; black, soil country cultivated, partly jungle.	2 wells of good water.	Abundaut	238 houses; the aping ground N. of village. At 2 at 4½ f. cross a short easy glaut. At 5 m. 14, f. cross the "Sin" river, bed gravelly, 28 yards wide, banks easy, fogdable 3 hours after heavy rain. At 6 m. 4½ f. "B Gondkherce," 20 houses; and water from spring.

10	GRE GOVERN	
MIMISTRYOR	1E	/3
MINIS	Date	MOIA
T.	मार्थाच जवन मार्थाच जवन	/
100	or wine	2

Scindia. "Malwa	Political Agent at	"RATGURB."	13	0	Road and soil as above.	Abundant ,,	Abundant	A small town; encamping ground N. E. near travellers' bungalow of the town. At 1 m 13 f. "Booda Bagroda." 55 houses, and 2 wells. At 5 m. cross "Babna" river, hed sandy, 50 yards wide, banks low, fordable a day or so after heavy rain; a boat in the rains. At 6 m. ½ f. "Meerkheree;" 30 houses, 1 well, and a nulla. At 7 2½ f. "Erun," 17 houses, and a well. At 10 m. 1 f. "Bhadurpoor," 26 houses and a well.
0.2		Total Miles	200	12		*	7	

No. 2.—ROUTE from "MHOW" CANTONMENT to "SINDWAH," oid "MAUNPOOR," "GOOJREE," "KHULL," "KURRUMPOORA," and "JULWANIA."

Division or De- scription	Nearest Civil Au-	Names of Stages.	Dista	nces.	Road and Soil.	Water,	Supplies.	Remarks.
of Terri- tory.	thority.		м.	F.				
4.A. *	gent	"Meow" Cantonment to Maunpoor."	.13	6	Good made road; coun- try open.	Water from wells and nulla.	20 shops	300 houses,—a small civil station with travellers' bungalew. Cross several small rivers on the stage, all bridged; also pass several small villages without supplies.
"MALWA	General's	"Goosree."	13	5	Good road; descend Kilner's gbaut; thin jungle.		50 shops	100 houses, travellers' bungalow; encamping ground good. At 4 m. \(\frac{3}{2}\)f commence descent of Kilner's ghaut. At 5 m. 2 cross "Ajnar" river by a bridge-
Носкав	Governor ("Knull."	12	3 ¹ / ₄	Good made road; country open.	" Nerbudda" ríver	8 shops	200 houses, travellers' bungalow, encamping ground E.; trestle bridge over the "Nerbudda" river in the dry season, in the rains several large ferry boats. At 6½ f. cross "Kurum" river, 100 yards wide, hed stony, difficult in rains (bridge broken down). At 8 m. 5f. "Pardhamnod," 300 houses, 5 shops, several wells.

101	-					*			the state of the s
seri T	sion De- ption erri- ery.	Nearest Civil Au- thority.	Names of Stages.	Dista M.	nces.	Road and Soil.	Water.	Supplies.	REMARKS.
-	-	-					cing as		
		+	Brought over	39	61/4				The Property of the Parket Plants
	MIHAR	Ager	"Kurumpoona."	11	25	Good made road; coun- try covered with thin jungle-		8 shops	12 houses; encamping ground E of village. At 7 m. \(\frac{1}{4}f\) cross "Borad" river by a good ford.
. =		General's	"Julwania."	12	63	Ditto	Water from nulla	8 shops	16 houses, travellers'-bungalow; encamping ground S. W. of village. At 5 m. "Bursutta," 20 houses, 1 well. At 8 m. cross "Deb" river by a good ford.
- 8	MO KAR	ernor	"SINDWAH.",	15	31	Ditto	Water from wells	17 shops	125 houses; encamping ground near the travellers'
-		Gov	14 1 1 1 1 1 1 1 1 1 1 1 1 1 1 1 1 1 1			Allerton, a	4.		bungalow. At 5 m. 2 f. "Balla Smode," 25 houses, water from a nulla. At 10 m. "Jamblee
-5			Total Miles	79	314				Chowkee." At 12 m. 63 f. cross "Goe" river by good ford in dry season.

No. 3.—ROUTE from "MHOW" CANTONMENT to "ASSEERGURH," vid "SIMROLE," "BAEE," BURWAEE," "SINAWUD," and "BOREGAUM."

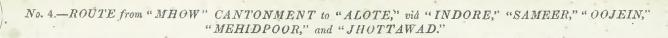
Division or De- scription of Terri-	Nearest Civil Au- thority.	Names of Stages.	Dista	nces.	Road and Soil.	Water.	Supplies.	r Rwayarks.
tory.	taumy.	1	М.	F.	- 16-			
Ногкан.	Governor General's Agent at "Indore."	"MHOW" CANTONMENT TO SIMROLE."	10	41/2	Good made road	Abundant	Abundant; 30 shops	200 houses, travellers' bungalow; encamping ground, left of the road, at the 10th milestone. At 5 m. 3½ f. "Ambabhugora" ½ f. to the right, 50 houses, 2 shops, 2 wells, and a nulla.



/							
		"Bulwarra."	14	jungle on the ghau			43 houses, travellers' bungalow; good encamping ground N. E. At 2 m. 6 f. descend "Simrole' ghaut. At 5 m. 5 f. f. Bacc," 40 houses, 8 shops, 1 well. At 8 m. 5 f. f. cross "Chorud' river. At 1 m. 6 f. "Golas," 20 houses, and 1 well. "Bulwarra" rather an unhealthy place.
	21.	"Burwaee."	10	jung e.	ick Abundant		A large village; encamping ground N. W. of travellers' bungalow. At 2 m. 1 f. "Koorawud," 12 houses, 1 well. At 7 m. 3 f. Koree," 13 houses, 2 wells.
RRITORY	at "Kandwn."	"Dhungaum"	14		I well and a spring		bungalow. At 2 m. 2 f. cross "Nerbudda" river by trestle bridge in the dry season, and ferry in the rains At 2 m. 7 f. "Kheree," 20 houses, 3 shops, water from nulla. At 7 m. 1½ f. "Sina- wud," 250 houses, 20 shops, water from "Bhaj" river, and several wells.
British Terreory	Commissione	" Desgaum "	13		I well, and å nulla for 6 months.		35 houses, travellers' bungalow; encamping ground open. At 4 m. 5 f. "Doorwa," 50 houses, 5 shops, 1 well. At 9 m. $4\frac{1}{2}$ f. "Rosha," 20 houses, 2 shops, water from a nulla.
		" Mokulgaum."	8		Abundant	- 7	85 houses; encamping ground good, and extensive, and a travellers' bungalow. At 5 m. 4 f. "Burra Chegaum," 60 houses, 4 wells, 6 shops.
		"Boregaum."	13	4 ¹ / ₄ Ditto	Abundant	Abundant	438 houses; encamping ground E. of village; travellers' bungalow. At 1 m. "Roostumpoor," 100 houses, 8 shops, water from wells and river.
		"Asseergurh."		Ditto	Abundant	Abundant	A British fortress; encamping ground on the N. and S. sides of Asseergurh, both confined; travellers' bungalow. At 2 m. 6 f. "Kuttie Ghauttu." At 6 m. "Dhynalla," 8 huts, I shop water from river.
- 8		Total Miles	97	0.2			water from fiver.







Division or De- scription	Nearest Civil Au-	Names of Stages.	Dista	nces.	Road and Soil,	Wator.	Supplies.	Remarks.
of Terri- tary.	thority.		М.	F.		17 41041	Diction	
LW A. "	Agent	"Mhow" Cantonment to "Indore" Resi- dency.	13	0 3	"Agra" and "Bombay" road	Abundant	Abundaut	A large town; good and open encamping ground, near the Residency. At 1 m. 3½ f. "Kissunpoor," 50 houses, 6 shops, and cross a large nulla by a bridge. At 3 m. 3 f. "Oomria," 21 houses, 1 shop, 4 wells. At 4 m. 4 f. "Pewrah," 30 houses, 2 wells. At 6 m. 3½ f. "Rawoo," 380 houses, 8 shops, and 3 wells.
HOLEAR, "MALWA,"	Governor General's at "Indore."	Solsunda"	12	2	Cart track; mixed soil.	From 4 wells, tank, and nulla.	4 shops	140 houses, and I dhurumsalla; encamping ground E. of village. At 2 m. 14 f. cross "Kaan" river, 160 feet wide, hanks easy, bed sandy and rocky, fordable a day or two after heavy ran. At 4 m. "Sookia," 30 houses, 2 wells, and a nulla. At 8 m. 1 f. "Barowlee," 16 houses, 1 well, 1 tank. At 9 m. 7 f. cross low range of hills by a rather steep ghaut. At 9 m. 6 f. "Ringnoida," 26 houses, 1 shop, water from 2 wells and a tank. At 10 m. 4 f. "Burrodia," 18 houses, and 1 well.
	gent ar."	Sameer	7	33	Ditto	From "Knan" river and several wells.	Abundant	A large village; good encamping ground on the right bank of the "Kaan" river. At 3 m. 4 f. "Turrana," 26 houses, water from "Kutkea" nulla.
Scindi	Political Agent at "Augur."	Oojein	-15	34	Ditto	"Seepra" river and wells.		A large city; good encamping ground to the E. and S. E. of city; cross the "Knan" river by a bridge close to "Sameer." At 4 m. 5\frac{1}{2}f. "Peeplia," 40 houses, 1 well, and "Kaan" river. At 10 m. 7\frac{1}{2}f. cross "Serpra" river by a dilapidated bridge. At 13 m. \frac{1}{2}f. "Nanakheree," 25 houses, and travellers' bubgalow, 1 well.

MINISTRY	ORE GOVERN	2
1	OF CO	OF
MINIST		OF INDIA
1:1	(S. 10)	/ • /
1.88	HATE YOU	(i)
	1.7	

3		"KALOOHAIRA."	12	13	Cart track over black soil.	From 5 wells an nulla.	d 12 shops	150 houses; encamping ground E. of village. At 1 m. cross "Seepra" river, 230 vards wide, bed
					E)((C . 1)	SEREN SE	7 - 15	the rains. At 4 m. 74 f. "Ramgur," 60 houses, I shop, and 2 wells. At 7 m. 3 f. recross "Seepra" river, 172 yards wide, hed sands and strong
					. * *	The same of the sa		south bank steep, fordable in October, no boat. At 10 m. $4\frac{3}{4}$ f. "Bearia," 75 houses, 4 shops, 1 well.
LWA.	"Augur."	" Минтроок."	11	12	Ditgo	From 39 wells and Seepra's river.	195 shops	British Cantonment. At 2 vn. ½ f. "Urnia" 30 houses, I shop, water from "Gaugee" river, At 4 m. 4 f. "Nurana," 40 houses, I shop, and 4 vella. At 6 m. 3 f. "Mhow," 50 houses, I shop, and 5 wells; cross several bid nullas during this march, with high banks and muddy bottom.
Holkar, "Malwa"	Political Agent at	"JHOTTAWUB."	13	01	Cart track over mixed soil; thin jungle.	From 9 wells and	3 12 shops	251 houses; encamping ground W. of village. At 54 f. cross a nulla, 31 yards wide, bed stony, and banks easy. At 3 m. 1 f. cross "Seepra" river, 2½ f. wide, bed stony, banks easy, fordable in October, 1 boat. At 3 m. 3 f. "Roosera," 30 houses, and 3 wells. At 5 m. 3½ f. "C Delchee," 100 houses, 1 shop, and 4 wells.
1								"Singwallee," 102 houses, 3 shops, 2 wells, and a tank. At 10 m. 2½ f. "Cheebree," 33 houses, and 2 wells. At 10 m. 5½ f. "Urnia," 20 houses, and 3 wells.
		" ALOTE."	9	1 1/2	Black soil; cart road	From 32 wells	30 shops	641 houses; encamping ground W. of village. At 2 m. "Dabria." 65 houses, I shop, 9 wells. At 4 m. 63 f. "Paltun," 263 houses, I3 shops, and 16 wells. At 7 m. 43 f. "Khamria," 65 houses, I shop, and 9 wells. At 8 m. 2 f. "Kheree," 17 houses, and 3 wells.
		Total Miles	93	63				The state of the s



No. 5.—ROUTE from "MHOW" CANTONMENT to "BURSUD," viá "INDORE," "DEWASS," "SHAJAPOOR," "B TONK," "SAURUNGPOOR," AND "BEAOWRA."



Division or De- scription of Terri- tory.	Nearcst Civil Au- thority.	Names of Stages.	Distance.	. Road and Soil.	Water.	Supplies.	Remarks.
"Malw		"MIO" CANTONMENT TO "INDORE" RESI- DENCY.		"Agra" and "Bombay" road.	Abundant	Abundant	A large town and British Cantonment good and open the major town and British Cantonment good and 1 m. 3\frac{3}{4} f. Kissunpoor," 50 houses, 6 shops, and cross a large nulla (bridged). At 3 m. 3 f. "Oomita," 21 houses, 1 shop, 4 wells. At 4 m. 4 f. "Pewrah," 30 houses, 2 wells. At 6 m. 3\frac{1}{2} f. "Rawoo," 380 houses, 8 shops, and 3 wells. At 9 m. 7\frac{3}{4} f. "Ghurburee," 8 houses.
I OLKAR	at "In ore	" Декасна"	11 64	Metalled road,	From 3 wells	4 shops	125 houses 4 might of road ; meaning ground good N W of village. At 2 m. 4 f. Chota Khujrana," 35 houses, 2 wells, and 1 shop. At 6 m. 6 f. "Tullawlee," 28 houses, 1 shop, 1 well, and a nulla: cross several small nullas.
RAJA O. De Vass "	G neral s Agent	" Dewass"	s 9 73	"Agra" road; country	Abundant; wells and tanks.	Abundant	A large town, and travellers' bungalow; encamping ground near travellers' bungalow. At 2 m. 3\frac{2}{3}f. "Peerkuradia," 30 houses, 1 shop, cross "Seepta river, 195 yards wide, by a paved ford, passable 1 day or so atter heavy rain. At 4 m. 1 f. "Peeplia," 20 houses. At 6 m \frac{1}{2}f. "Rusoolpoor," 150 houses, 2 shops, water from river. At 7 m. 2\frac{1}{2}f. "Bowlia," 20 houses, water from wells, and a nulla.
oia."	Governor	"B Tonk"	11 45	Ditto	3 wells, 2 tanks, and "Teelur" river.	1 4 shops	147 honses; encamping ground good, E. of village. At 3 m. 3\(\frac{3}{2}\) f. "Beelaolee," 100 houses, 2 shops, 1 well, and 2 large tanks. At 6. m. 2\(\frac{1}{2}\) f. "Seeah, 280 houses, 22 shops, 2 wells, and 3 large tanks. At 11 m. 3\(\frac{1}{4}\) f. cross "Chota Teelur" river (bridged).
SCINDIA "GWALIOR."		"Muksi"	10 1	p Ditto	28 wells and 1 tank.	21 shops	214 houses; encamping ground near travellers' bungalow. At 1 m. 2½ f. "Bhyrwakheree," 15 huts, 2 springs, and a tank. At 4 m. 5½ f. "Peeplia," 55 houses, 1 well, 1 tank, and a spring.

11 AUG									At 5 m. 1 f. cross a large nulla, steep banks, bed muddy, 36 yards broad, water all the year. At 6 m. 7½ f. "Alree," 40 houses, 1 shop, 4 tanks, and 2 wells.
Scindia Mahahab. Mainta.	Political Agent at "Augur."	"Shajapoor."	14	V	ountry undufating, with thin jungle ; road as above.		Abundant shops.	400	3,402 houses, travellers' bungalow; encamping ground to the E. of the town. At 1 m. "Gudoolee," 40 houses, I tank, 6 wells, and a nulla about 2 f. to the left. At 4 m. 3\frac{1}{2}f. "Golla," 23 houses, 2 tanks, 3 wells, and a nulla 1 f. to the right. At 8 m. 5 f. cross "Lukhoonda" river, steep banks, bed rocky; a boat is kept at "Ruttiakheree" in the rains; the river is 110 yards broad, fordable in October. At 9 m. 3\frac{1}{4}f. "Nynawad," 30 houses, I shop, 12 wells, and a nulla. At 9 m. 7 f. ascend a low range of hills. At 11 m. 4\frac{1}{4}f. an easy descent. At 12 m. 4\frac{1}{4}f. another ascent. At 13 m. 1 f. descend the same range of hills into "Shajapoor."
	Series Since	"Sarungpoor."	16	1	ountry open, and partly low juugle; road as above.				1,206 houses, 1 dhurumsulla, and travellers' buugalow; encamping ground to the N. and W. of town. At 1 m. 2½ f. cross a nulla, bed gravelly, 23 yards wide. At 1 m. 6½ f. cross another nulla (bridged). At 4 m. 3¾ f. cross a nulla, and
laao "Dewas"	"Seliore"	Audient Comment							pass "Mujania," 15 huts, 9 wells, and 2 tanks, $1\frac{1}{2}f$, to the right. At 6. m. $7\frac{1}{4}f$. "Soneira," 100 houses, 1 shop, 8 wells, and 2 tanks, about 1 f. to the right. At 8 m. $5\frac{1}{2}f$. cross a nulla, high banks, rocky, bed sandy, 18 yards wide, and water for 8 months. At 9 m. $7\frac{1}{2}f$. recross the same nulla, high banks, bed muddy, 33 yards
Bara	Political Agent at	******		+					wide, water for 8 months. At 10 m, 3½ f. "Punwarree," 126 houses, 4 shops, 18 wells, 2 tanks, about 1½ f. to the right. At 11 m. 4 f. cross a nulla, low banks, bed muddy, 22 yards wide. At 16 m. 1½ f. cross "Kalee Siad" river by a causeway, low banks, bed rocky, 366 yards wide, a boat kept here in the rains, fordable in
RAIA OF WUREINGE GURE		"Oodunkheree."	12	01/2	Bombay" and "Agra" road.	Water from wells	i shop		village. At 4 m. 7 f. "Dhanora," 1½ f. to the left, "60 houses, 1 shop, water from "Kai" nulla. At 7 m. 1 f. "Mhow," 60 houses, 2
3		Carried over	99	4	-	-	-		shops, and water from wells.

Division of De- acription Terri- tory.	Nearest Civil Au- thority.	Names of Stages.	Dist	ance.	Road and Soil.	Water.	Supplies.	REMARKS.
		Brought over	99	3	"Bombay" and "Agra" road.	Wells and "Newuj" river.	Abundant	250 houses; good encomping ground on the S. E. of travellers' bungalow. At 1 m. 5 f. "Peeplin," 1 shop. 8 houses; water from wells. At 3 m. 2\frac{3}{4} f. "Goolkheree," about 2 f. to the left, 1\(\delta\) houses, water from wells. At 4 m. 1\frac{3}{4} f. "C Surdee," 25
		"Beaowra."	18	ā	Dieto		Abuudant	houses, 1 shop, water from nulla. At 5 m. "Meetunpoor," 12 houses, water from wells. At 6 m. 1½ f. "Belapoor," 10 houses, water from "Newuj" river, 150 yards wide, banks high, bed stony, a bont, fordable a few days after rain. A small town; good encamping ground to the N. of
Raja o "Nuestre gure,"	Political Agent at "Schore."					"Ajnar" river.		travellers' bungalow, Post office and Telegraph office. At 2 m. 2 f. "Dawooltaria," 25 houses, 1 shop, water from wells. At 4 m. "Danria," 20 houses, water from wells. At 5 m. 3 f. "Badulkheree," 20 houses. At 6 m. 4½ f. "Bhatkheree," 25 houses, 1 shop, water from wells. At 8 m. 3 f. "Kurnwas," 2 f. left, 60 houses, 2 shops, and water from wells. At 11 m. 1 f. cross "Doodee" river, 66 yards wide, banks easy, bed stony—one boat here, fordable several days after rain. At 12 m. f. Pussoolia," 15 houses,
H	P	***						2 shops, and water from wells. At 15 m. 5½ "Kutchnaria," 15 houses, water from wells. At 18 m. 1 f. "Mooltanpoora' 12 houses, and water from "Ajnar" river; cross the "Ajnar" river between "Mooltanpoora," and "Beawra," 50 yards wide, banks low, bed sandy, fordable 1 day after heavy rain.
		"Khudia."	12	4	Ditto	Nulla and wells	Supplies limited	10 houses. This village is situated on rising ground, with good encamping ground S. of village. At 2 m. 4 f. **Mobie," 32 houses, water from wells, and a nulla. At 5 m. 2 f. "Chota Kasour," 25 houses, and wells. At 8 m. 6 f. cross "Gora Puchar" river, 190 yards wide, banks steep, bed stony, a boat here in the rains, fordable in

Total Miles

153

490 houses, good encamping ground on the N. of travellers' bungalow. At 3 m. 5 f. "Lokhoree" 15 houses, water from wells. At 6 m. & f. "Maharaj Gunj," 20 houses, water from wells and a nulla, 5 shops. At 8 m. 24 f. "Ghowkherce," 25 houses, water from wells. At 8 m. 61 f. " Kasayra," 20 houses, and wells. At 11 m. 23 f "Babcha" 2 f. to the right, 40 houses, 2 shops, water from wells, and a nulla. At 12 m. 21 f.
"Neewalpoora," 8 houses, and wells. At 14 m. 19 f. cross "Parbuttee" river by a causeway, river 220 yards wide, banks steep, one boat, fordable in October.

No. 6 .- ROUTE from "MHOW" CANTONMENT to "OODEYPOOR," mid DEYPALPOOR," "BURNUGGUR." "RUTLAM," "BANSWARRA," "DONGERPOOR," "KAIRWARRA," and "RUKUBDEO."

Division or De- scription of Terri- tory.	Nearest . Civil Au- thority.	Names of Stages.	Distances.	Road and Soil.	Water,	Supplies.	REMARKS.
SCINDIA. MALWA." "Malwa."	Sóvennor General " Agent at "Indore."	"MHOW" CANTONMENT TO "B HETMA." "Devpalpoor"	14	Indifferent cort track country for the mos part open, low hill between "Machul" and "B Retma", black soil nearly al the way. 43 Country open and cultivated; indifferent cartrack over black soil.	Wells and a tank	veral shops.	700 houses; encamping ground N. E. of village, travellers' hungalow. At 1 m. 2\frac{3}{2} f. "Mhow," 200 houses; cross the "Gumbheer" river, bed sandy, fordable 12 howrs after heavy rain. At 2 m. 4\frac{1}{2} f. "Sirkundee," 40 houses cross a nulla close to village, bed muddr. At 3 m. 7\frac{1}{2} f. "Sirkundee," 40 houses. Ar 7\frac{1}{2} f. "Dhunar," 120 houses. At 8 m. 2\frac{1}{2} f. "Golah," 32 houses. At 9 m. 5\frac{1}{2} f. "Machul," 40 houses. At 12 m. 1\frac{1}{2} f. "Chota Betma," 50 houses. 793 houses; encamping ground to the E side. At 2 m. 5 f. "Soonowda," 80 houses. At 3 m. 7\frac{1}{2} f. "Ajunda," 60 houses. At 5 m. 4\frac{1}{2} f. pass "Atowda," 50 houses. At 5 m. 4\frac{1}{2} f. pass "Atowda," 50 houses. At 5 m. 4\frac{1}{2} f. Julidia," 97 houses.

Contract of the Contract of th	· · · · · · · · · · · · · · · · · · ·		and the second second	10000	- 2420			A STATE OF THE PARTY OF THE PAR	
à Care	1								
Adjustin	Division of De- scription of Terri	Nearest Civil Au-	" NAMES OF STAGES.	Dist	ances.	Road and Soil.	Water.	Supplies.	₩ REMARKS.
	7.7	-	Brought over	27	1				
	ALW	Fenerals Agen Indore	" Asowda."	71	61	Country open and cultivated; good cart track.	Good, from 2 wells.	Abundant, 20 shops	75 houses; encamping ground N. E. of village. "Satair," 45 houses. At 6 m. 2½ f. cross "Chumbul" river, 183 yards wide, bed rocky, banks low, fordable a day or so after rain-
	S. W.	Goorno Go	"BURNUGGUR" OR NOLYE."	6	634	Cart track; soil as above.	Abundant, from "Chumbul" river and several wells.	20 shops	A large village; encamping ground open; cross "Chumbul" river near "Burnuggur," bed sandy, right bank steep, fordable a day or so after heavy rain. At 2 m. 4 f. "Oomria," 35 houses, water from 3 wells.
		2 12	"ROONEEJA."	01	41/4	Ditto	Good, from 6 wells.	Abundant	400 houses; encamping ground N. of village. At 4 m. f. "Tokera," 60 houses. At 5 m. 74 f. cross "Ootowlee" river, bed sandy, ford good,

Augur 72 Road and country as Abundant "RULTAM." Abundant above. . 2 Agent "SEYLANA." 13 Good road; mixed soil; Ditto Ditto A considerable town ; Residence of "Seylana" Racountry open-Political. "B SURWUN." 7 31 Fair cart track ; country Abundant, from hilly, and jungle below good wells and a the ghaut. river.

black ; country open .

and cultivated plain.

"BHILPAK.",,,...

At 6 m. 41 f. "Puttowda," 40 houses. 34 Good cart track; soil 2 good wells 5 shops; supplies 296 houses; encamping ground S. W. of village, near a nulla. At 4 m. 3 f. "Bola," 130 houses. At 6 m. 41 f, " Duatoda," 100 houses.

moderate-

banks high, fordable a day or so after heavy rain.

A large city; encamping ground N. of "Rutlam." At 3 " Darrad," 408 houses, 30 shops, and a nulla.

jah; encamping ground E. of town. At 3 m. & f. "Burrore," 20 houses. At 3 m. 5 f. "Bungle," 25 houses, 2 wells, and a tank. At 6 m. 4 f. "Dhelanpoor," 75 houses, 1 shop, 2 wells. At 9 " Ohamnoda," 400 houses, 8 shops, and 4 wells.

4 Moderate, 15 shops. 250 houses; supplies for a small force; encamping ground on the N. side. At 2 m 2 f. "Kotra," 10 houses, 2 wells, country open above the ghant; descend short stony pass during this march:

"KAIRMARRA."

Carried over. . 191

14

		1608 -1						
		" C SURWUN."	12	43	Fair cart road; country hilly and thick jungle.	Water scarce in the hot season.	None	Small Bheel village, and pass one or two small nullas.
Banswarea.		Banswarra,	13		Fair cart track; soil mixed; thick jungles in parts.			A considerable town, walled, and commanded by hills on the S. side: encamping ground on the W. side. Residence of "Banswarra" Rajah. At 2 m. 4 f. "Kootumbee," 25 huts. At 7 m. 3 f. cross "Mlye" river, 250 yards wide, banks low, fordable in November. At 8 m. 1 1 f. "Burroda," 40 houses.
"BANSV	ch."	"Tuewatra."	6	64	Road good; country open,	From 4 wells and a tank.	From 6 shops	150 houses; encamping ground N. of village. At 1 m. \(\frac{3}{4}f\). "Sordah," 25 houses, 2 wells. At 2 m. \(\frac{43}{3}f\). "Koompra," 100 houses, 10 shops, 2 wells, and a tank. At 5 m. \(\frac{14}{4}f\). "Sundlepoor," 20 houses, water from river.
	"Neemuon.	GURREE."	11	41/9	Good eart track; country open; soil gravelly.	River and 2 wells	8 shops	100 houses; encamping ground N. E. of village At 9 m. $4\frac{1}{2}f$. "Purtapoor, 150 houses, 6 shops, cross nulla at "Purtapoor."
	Political Agent	SAUGWARRA."	10	7	Road as above; country open.	2 tanks, abuudant	Abundant	Large village; encamping ground on S. side. At 1 74 f. "Parola." 30 houses, 2 wells. At 3 m. 4½ f. cross "Mhve" rives, 1 f. 60 yards wide, bed stony, banks high, footable for carts in November. At 6 m. 1½ f. "Belora," 350 houses, 4 shops. At 7 m. 4½ f. "Jettana," 60 houses, 4 wells.
DeoxGarroo."	ď	" OUNTREE."	14	6	Ditto	From river	8 shops	100 houses; encamping ground N. E. of village on open ground. 'At 4 m. 7 f. "Nundore,' 25 honses, 2 wells of good water. At 9 m. 3\frac{1}{2}f. cross "Mowrain" river, 85. yards wide, bed sandy, banks low. At 11 m. 1 f. "Burda," 50 houses, 2 shops. At 11 m. 2\frac{3}{4}. f. recross "Mowrain" river.
" Deox		"Doongerpoor."	- 11	0.3	Good cart track; soil mixed; country hilly, and thick jungle.	Abundant	Abundant	A considerable town, walled, and Surrounded by hills; residence of "Doongerpoor" Rajah. At 4 m. 2\frac{1}{2} f. "Lowlowpoor," 10 huts, and cross "Lundee" river several times during this stage without difficulty.

0 Good cart track; Abundant Abundant

21

British Cantonment, Head Quarters of Meywar * Bheel Corps.



Division or De- scription of Terri- tery.	Nearest Civil Au-	Names of Stages.	Distances.		Road and Soil.	Water,	Ŝupplies.	Remarks.
1		Brought over	. 191	. 3½	gran har-		-	The parties in the second
	8.	"Rukubdeo.",	- 10	. p	Good eart track; gra- velly soil; thin jungle-	From river	Abundant	Large village; cross several considerable streams in this march by stony fords.
200R.	cemaçlı	"Pursad."	10	21 e	Ditto	Nulla and wells	Moderate, 15 shops.	e80 houses; country in this march hilly, with thick
" Doon erp	T N	"Jawur."	12	64	Ditto	Nulla and wells	Scarce, 3 shops	40 houses, cross "Teedee" river several times with- out difficulty; country hilly, with much jungle.
	Political Agent	"Каха."	11	03/4	Ditto	Abundant and good	Scarce, 5 shops	A straggling Bheel village, scattered over a number of small hills; encamping ground confined; ascend and descend a steep narrow pass in this march, country very hilly, and covered with jungle.
	Pol	OODEYPOOR	236	21	Good hard cart track; thin jungle; country hilly.	Abundant	Abundant	Large city; encamping ground to the N., near the Residence of Political Agent.

No. 7 .- ROUTE from "DHAR" to SOOSNEER, via "DEYPALPOOR," "OOJEIN," "AUGUR," and "DABLA"

Division or De- scription of Terri- tory.	Nearest Civil Au- thority:	Names of Stages.	Dista M.	nces.	Road and Soil.	Water.	Supplies	REMARK
MALTVA."	Gevernor General at	FROM "DHAR" TO	14	23	Good cart track; soil black; country open and cultivated.	"Waghree" river, and 3 wells.	20 shops	400 houses; encamping ground on the "Deypalpoor" road. At 4 m. $2\frac{1}{4}$ f. "Senarkheree, 30 houses, water from a nulla. At 5 m. $\frac{1}{4}$ f. "Nehpowlee," 30 houses, water from a nulla. At 3 m. $6\frac{1}{2}$ f. "Newassa," 50 houses, 1 shop, water from a nulla. At 8 m. 1 f. "Tewree," 20 houses, water from a nulla. At 8 m. $5\frac{1}{4}$ f. "Abdoola-

STAT

Holi

Governor General's Agent at "Indore,"

Develled Develled Devel 10 5 Road and county as 1 tank, 30 well 30 shops. 15 12 Cast track over black 11 wells and a milla 10 shops. 15 12 Cast track over black 11 wells and a milla 10 shops. 16 Ditto Ditto Water from 7 wells. 1 shops Dasta." 10 64 Ditto 2 wells and mulla 6 shops 10 10 10 10 10 10 10 1		poor "Is houses, water from a num. At 10 m of 1 m of 1 m of 12 m b propertions a number of 12 m b propertion a number of 12 m of 12 m b propertions a day after heaven at 12 m p of 1 m of 12 m of 1 m	DI .	"C. anda" "200 houses, 3 stop, water from "C. lumba" river. At m 6 \(\frac{5}{4} \) Kunjoon 40 house, water from null. 100 houses, encounting ground B. of pills on	2 " 2 J Burda, 50 house 2 shops, well, and tank At m. 3½ f. Khumal, 40 house £5 y. "Goodhu" 36 house, water from null A 12 m. 6 f. Dhurman	Jourse, anny, when Tron "Gunchee" rive 66 v. ris in width, ed sand; bar thee hive site heavy rain. At 13 m, 3 t. Innsaktore, Johnses 6 well, water room "Guncheen river.	A large city encounting ground to the E. of city $m=f$, w. Tukaria, 30 house, 1 short $g=g=g$, $g=g$, "Jodgass 95 hour	Fig. 2. From A. W. S. and A. I. I. F. M. M. M. S. A. M. M. S. A. M. M. J. M. M. S. A. M. S. M. S	100 house, concerning geound E. of Village A. 5 m Huden 2. 20 houses, 1 alon, 2 well. 3. 4 f. cross "Wurns" river, 33 rank wide small g.m.sl. bans easy, fordable house.	or the days after heavy run; no boat, Ar 9 22 f	14 −dls. At 6 6 7. Worl 75 house. 2 shops, vell. At 9 m. 7\$ "loogeeque. plia, 20 houses, well.	
BAD" 10			30 shops	10 shops.			b mdmt		l s op	6 shop		,
BAD" 10			tank, 30 wells	wells and a mila.			1	30	ter from			
BAD" 10				ack aver black 1								
POOR"	-	,	ia i,		og .		O Ditt		4	100	**************************************	-
BAD".				15		1	13	. 7		. O.	7.5	
			.*	FITTE IBAD"			"Oojein"	NITHER POLICE		" Daß A"	Carried over	

GL

1	7		
10	0	T	
-	3	i	
	1		

xlviii)

MOIA .	Division or De- scription, of Terri- tory.	Nourcot Civil Au- thority.	Names of Stages.	Dista	nces.	Road and Soil.	Water.	Supplies.	Remarks.
		A gur."	Brought over,	75 - 7		Mixed soil; cart track.	tanks		200 houses; encamping ground N. W. of village. At 1 m. 3 f. "Jularo." 30 houses, 8 wells. At 4 m. 1 cross, "Chota Kallee Sind" river, 95 yards wide, bed stony, banks casy, fordable in October, no boats. At 4 m. "Parsee," 2 f. left, 22 houses, and a well.
	Science	Political Agent t ' A	"AUCUR"	.10	P.O.	Stony and rough in parts, but generally good. Cart track over mixed soil; country covered with scrub jungle.	Abundant	VIII.	A British Cantonment. Cross one and a, not difficult. At 6 m. "Kakur." 8 huts, 2 wells. 99 houses; encamping ground E. of village, on high ground. At 3 m. 1\frac{1}{2}f. "Neepania," 61 houses, 7 wells. At 5 m. 4\frac{1}{2}f. "Kassiburia," 60 houses, 1 shop, 12 wells. At 5 m. 5 f. "Pacharoondee," 76 houses, 2 shops, 6 wells. At 7 m. \frac{1}{4}f. a steep ascent. At 8 m. 3\frac{1}{2}f. an easy descent; thorny scrub jungle.
			"SOOSNEER." Total Miles	111	114	Black soil , cart road .	Abundant	Abundant	1,103 houses; encamping ground S. of village on the "Kuutall" river. At 2 m. 44 f. Kuutata, 30 houses, 7 wells. At 3 m. 44 f. "Mockhoree," 4 huts, and 2 wells:

4



TABLE OF CROSS ROUTES IN MALWA, &c.

No. 1 .- " SEERMOW" to " TIMMEROWN," vid " SILWANNIE," " JAITHARIE," and "DEOREE."

		1					THE STATE THE TATE OF	, 0211111	ARIE, and "DEOREE."
Division or De- iption of Terri-	Nearest Cirli An-	Names of Places.	Stage	28. I	Distance	Road and Soil.	Water.	Supplies.	BENANCE
tory.			M.	F. 1	Mi. L	Office and the same	a departing the	gas / Comment	
		"SAUGOR" TO "SEER-			30	Bad; soil mixed		1	150 houses, 5 shops, 3 wells, 1 tank; supplies
		"SILWANNIE."			10	"Vindya" Range by a strep gkaut, practic-	ous wells	Plentiful	At ge village, with a weekly bazaar. At 1 m. 4 f a to descent into the "Nerbudda" Valley. At 6 m. cross "Nuktee" nulla, water all the year,
		<i>a</i> I			1	able for guns and carts; soil mixed, or 6 miles road run through thist in the			able 6 hours after rain. At 6 m. 2\frac{1}{4} f. pass Esluchpoor 4 f. to the right of road, 29 houses
	Sehore."	"JAITHARLE."		1	14	Cart track wenther country flat open, and rich y ul	3 wells	2 shops	supplies none, water from nulla and 1 well. bazaar once a 1 m pass Ch and "Burra Begwa, 35 houses; no supplies; water from one well and nulla. At
чІноваг	Agent at "			1		vated.	mine need		2 % of pass " 50 houses, supplies procurable in small quantities, I well and nulla. At 5 m. 1½ f. " Mohar, '50 houses, 2 shops, and river, At 5 m. 2½ f. cross "Nuktee" river,
4	Political Ag					the transmit pay	The second	ya.zyelu · · · ·	water all the year, hed gravelly, banks easy, fordable 6 hours after rain. At 9 m. 7½ f. "Huttora," 100 houses, supplies procurable, water from "Tenhouse" river and 6 wells. At 12
-	Po	"Deoree."			8	Cat e road, impas ble, for wheeled carriage,	3 wells (and tank	10 shops	"Bheekulpoor," 30 houses, no shops, 3 wells. 320 houses. At 4 m. 4 f. "Allumpoor," 20 hors, 1 well, and a nulla for 12 months. At 7 m. 5 f. a very steep and difficult descent into "Dcoree"
		1=0		,		(cart rond makes a de- tour to the E., making the distance between "Juitharie" and		- catigue -	passable for horses and camels with difficulty, cart track to the East.
	- 41	"Transferences."			8	"Deoree" 14 miles). Fair weather cart track over black cotton soil.	"Nerbudda" river.	4 shops	250 houses; one large ferry boat. Ford 2 miles lower down; 5 miles below "Timmerown" a very
-		Total Miles	** *	. 67	7				good ford.

xiix





No. 2 .- ROUTE from "SEERMOW" to "CHATAIR," and the "PATRORA" FORD of the "NERBUDDA."



Division scription of Terri-	Civil Au-	NAMES OF PLACES.	Stages.	Dista	nces.	Road and Soil.	Water.	Supplies.	Remarks.
tory	210220	4 4	M. F.	M.	F.				
7		"SEERMOW" TO "SIL- WANNIE."		10		As in No. 1			As in No. 1.
	Schore."	"Choonaitia"		9	2	Cart track over black soil; country flat, open and richly cultivated.	i well and "Ten- donce" river.	50 shops,	A large village, with a weekly bazaar, 500 houses. At 3 m. 7 f. cross "Begum" river, water all the year, 50 yards broad, bed sandy, and banks low, fordable one day after rain. At 4 m. "Sahikaira," 500 houses, 5 slops, 4 wells, and "Begum" river. At 6 m. recross river, bed sandy, banks high.
" Bropal"	Political Agent at " E	"Matta Barbillee"		5.	10	Direct road, only pass- able for baggage animals; the cart road makes a detour to the E. through the "Kun- warra". Pass.	donce" river-	l shop	200 houses, with a weekly bazaar. At 5½ f. cross "Tendonee" river, water all the year, 63 yards wide, sandy bed, N. bank steep and difficult, fordable 2 days after rain. At 2 m. 5¾ f. "Kissunpoor," 100 houses, supplies scarce, water from 1 well.
	Poli	"CHATAIR,"		7	-1	Cart track over black soil; country open, and mostly cultivated.	donee" river.	- 6 shops	400 houses, with a weekly bazaar. At 4 m. 6 f. pass "Doongurria," 2 f. to left of road, 35 houses, supplies none, water from 2 wells. At 5 m. 7 f. "Ourria," 60 houses, 1 well and "Tendonee" river. From "Chatair" cart tracks to all the neighbouring fords of the "Nerbudda."
		" Patrora."		9		Cart track over black soil; country open.	"Nerbudda" river	None	200 houses. At 5 f. cross "Tendonce" river, breadth 400 yards. At 1 m. i f. "Peeplia," 400 houses, supplies procurable, water from "Tendonee" river. At 3 m. "Chawarra," 300 houses, 3 shops, water from river.
	9	Total Miles	1.2	41		Little Street	TO VINCE		



"No. 3.—ROUTE from "SAUGOR" to "HOOSUNGABAD," vid SILWANNIE," "PURTABGURH," "JAMGURH," "CHINEPOOR," "AMRAWUD," "DOBEE," and "CHEECHLEY."

No.	Division or De- scription of Terri-	Nearest Civil Au- thority.	Names of Places.	Stag	ges.	Dist	ances.	Rosal and Sail	ater.	Supplies.	Remarks.
	tory,	- Inditity.	Digital Street	М.	F.	м.	F.			1	ALAMA DEB.
			"Sargon" to Seen Mow."			30		Ro d bad, over mixed			150 houses, 5 shops, 3 wells, 1 tank, supplies scarce.
	-		"SILWANNIE"	10		40		As in No. 1			As in Route No. 1.
	Внорят "	t at. 'S hore."	"Pertabguru"	7	63	50		Cart track over black with weather. Cart road over black our some difficult in the care of the care o	· 2 tanks and wells.		250 houses, bazaar once a week. At 1 m. cross "Begum" river, ford bad, bed sandy, banks high subsides one day after rain. At 3 m. 2 f. "Buttair," 2 f. to right of road, 80 houses, 2 wells; supplies unne. At 4 m. 6\frac{1}{4} f. Sullia," 70 houses, 2 shops, 3 wells. At 6 m. 4\frac{1}{5} f. pass "Kverutpoor," 80 houses, no shops, but supplies procurable from the neighbouring villages, water from river. 700 houses, bazaar once a week. At 3 m. 2 f. "Semu-
	. B#c	Political Agent	and on the second			0.0		nullas to cross.	STATES, OR		ria" and "Damuupanee," 50 houses, 2 wells, supplies scanty. At 4 m. 4 f. "Toorakaira" and "Makunwarra," 125 houses, supplies procurable, 4 wells. At 5 m. cross "Yekkawun" river, water all the year, 30 yards broad, bed sandy, banks high, fordable one day after rain.
***			CHINEPOUR.",	-	11/2	66	ប <u>ិ</u> ន្និ	Cart road over black soil; country open and cultivated.	5 wells and I tank.	l shops	390 houses, bazaar once a week. At 2 m. 4 f. cross nulla, 20 yards broad, banks easy. At 2 m. 6 f. f. Goolwarra, 80 houses, supplies none, 1 well. At 4 m. 4 f. "Oodegree," 150 houses, 2 shops, 1 well. At 5 m. 2 f. cross "Gogra" river, 80 yards broad, bed sandy, banks low, fordable one day after rain.
1000			AMRAWUD." Carried over	7	6	74	43 43	Cart track over black roll; results and cultivated.	59 wells, and one tank for 7 months.	Large bazaar .	235 houses, baznar once a week. At 1 m. 4 f. "Taba Garree," 10 houses. At 2 m. 2 f. cross "Barna river, banks high, ford bad. At 3 m. 1 f. "Hursilla," 39 houses, 1 well.

OF COUTY FL CO	TRA BY		13 4 21 4							-
O COLOR OF THE POPULATION OF T	Bivision on De- stription Terri- tory.	Nenrest Civil Au- thority.	Names of Places.	Stages. M. F.	Distances. M. F.	Road and Soil.	Water.	Supplies.	Renarus.	7
		1			45	The state of the s	The second second second			

nulla.

and 1 well.

03 Road fair, and passes Numerous wells Abundant ...

over mixed soil; coun- and "Nerbudda"

try covered with thin river. jungle in most parts.

Brought over

"CHEECHLEY."

" HOOSUNGABAD".....

Total Miles.

a ... Selı re

Po tical Agent

" BIO L

88

96

105

(13

soil.

soil.



03 Road good, over black 7 wells and one 7 shops 110 houses, weekly bazaar. At 2 m. I f. "Imlia," .20 houses, supplies none, I well. At 6 m. 7 fpass "Bairowun," 3 f. to the right of road. At 11 m. 2 f. "Khuwado," 80 houses, supplies procurable, I well. At 12 m. 4 f. "Bcenceka," 20 houses, 1 well. 03! Road bad, over mixed "Nerbudda" river Bazaar, abun-262 houses, with a weekly baznar. At 1 m . 5 f. "Peepria," 50 houses, supplies scarce, I well and dant supplies. nulla. At 2 m. 1 f. cross nulla, water all the year, 103 yards broad, bed rocky, banks easy,

British Cantonment, with a small town. At 1 m. 5 f.

pass "Nowapoora," 42 houses, water from nulla. At 3 m. "Jalampoor," 50 houses, water from the "Nerbudda." At 7 m 6 f. "Bhugwarra,"

100 houses, supplies procurable, water from well. At 8 m. 5 f. "Josapoor." 90 houses, water from

fordable a few hours after rain.

the "Nerhudda."



GI

No. 4.—ROUTE from "BHILSA" and "GURHEE" to the "NERBUDDA" via "DEGAUM," "RAJGATTY" PASS, "BUMORI," and CHATAIR."

- %			- Carlotte				-	4	2.764		
	Disidon or De- scription of Terri-	Nearest Civil Au- thority,	Names of Praces.	Sta	ges.	Dista	nces.	Road and Soil-	Water.	Supplies.	Виманки.
	tory.	morney.	and the second	M.	F.	М.	F.				
	SCIN		Builsa To "Deh-		.,	27		Cart track, over black soil; country open.	Water from wells and a stream.	Scarce.	
	AL,"	t at " S hore"	KOONDAREE	15	2	4	2	Fair road, over mixed soil; thick jungle most of the way.	Abundant, from 52 wells.	4 shops, supplies procurable from surrounding villages,	descend "Rajgatty" Pass, which is a good made ghaut of easy gradient. At 6 m 3 f one large well. At 8 m. 7 f f. a well. At 13 m. 7 f f. cross
*	"BHOPAL"	Political Agent	"CHATAIR."	13	4	55	6	Cart track, over black sou; eazy in dry, but impassable in wet weather.	donee river.	6 shops, and a weekly bazzar.	a stream which has water all the year, but unfit for use. 480 houses; cross "Tendonee" river near "Cha- tair, "160 yards, banks casy, fordable two or three days after heavy rain.
			"PATRORA" FORD Total Miles	9	2	65 65	 	Cart track, over black soil; country open.	" Nerbudda'' river.		As in Route No. 2.

N.B. This the Route taken by Tantia Topic in his flight southwards in October 1888.



No. 5.—ROUTE from "BHILSA" to the "NERBUDDA," via "NURWUR" "MEHILPOOR." "CHINEPOOR," "KAMTHONE-BAREILLY," and the "BOOTGAUM" FORD.



0	ivision r De-	Nearest Civil Au-	Names of Stages.	Stag	ges.	Distar	nces.	Road and Seil.	Water,	Supplies.	Remakes.
	Terri- tory.	"thority,		м.	F.	M.	F.				
			"Builsa" to "Nurwur."	16		*		Cart track over mixed soil; difficult in wet weather.		None	A considerable village, with 270 houses, 4 shops, and 1 wells.
1.0			"MEHILPOOR."	6	41/2	22	41/2	Cart track, over mixed soil; country partially		None	A small village of 100 houses. At 2 m. 4, f. pass "Sirsoda," 75 houses, 2 wells.
			"RAJULWARREE."	7	2	29	61	covered with jungle. Cart track; country covered with jungle.	1 well	None	36 houses. At 2 m. \(\frac{1}{2}\) f. pass "Oomree," 2 huts, 1 well.
		Sehort."	"BURTIPOOR."	7	3 4	37	2	Cart track, over black soil.	1-well and a stream	None .,,,	50 houses, water scarce in the hot weather. At 1 m. 2\frac{1}{2}f. "Decawarree," 15 huts, 1 well. At 5 m. 5\frac{1}{2}f. pass "Bairkairee," 30 houses, 1 well.
-	(BHOPALL	Agen at "S	"Chinepoor."	9	3	46	5	Cart track, principally over black soil, and surrounded by thick jungle; descend as easy ghaut.		4 shops'	319 houses, with a weekly bazaar. At 7 m. 2 f. pass "Ramgurra," a small village with I well.
		oitica	"Kamthone-Bareilly,"	5	63	52	3	Cart track over black soil; country flat, open and well cultivated	5 wells and "Go gra" river.	- A large bazzar.	. 550 houses, with a weekly bazaar.
		ě.	"BOOTGAUM" FORD	7	1	59	4.	Cart track, over black soil; very difficult in	n	. Large bazaar	A large village of about 609 houses. At 72 f. "Thokaira," 80 houses, no supplies, water from "Barna" river. At 2 m. 1 f. "Bamunwarra,"
	10.			1	-	1		wet weather, easy is			2 f. to the right of road, 50 houses, supplies none, water plentiful. At 2 m. 3½ f. "Goal," 40 houses, supplies none, water from "Barna" river.
		and the	The state of the s	1	1	100	100		2000	aria.	At 4 m. \(\frac{3}{4} f \). "Barkutch," 120 houses, supplies procurable, water from the "Barna." At 6 m. 6\(\frac{1}{4} f \). Buggelwarra," 145 houses, supplies scarce, water
-	7	-	-	100		100	1			-	from "Nerbudda" and "Barna" rivers. "Boot- gaum" ford very good, and practicable for carts in December.
			Total Miles		1	59	1		tions is	CONTRACTOR	in December.
-		1000	Tree or Tree day	110	1	10	1	b		1	



No. 6.—ROUTE from "BHILSA" to the "NERBUDDA," vià "RAISEEN," "CHUNDPOORA." "BARREE," and "AMRAWUD."



10											
Ci.	Division or De- scription of Terri- tory.	Nearest Civil Au- thority.	Names of Stages.	Sta M.	ges.	Dist	ances.	Road and Soil.	Water.	Supplies.	Remarks.
	Scindia		"Builsa" to "Raiseen."	12				Road fair, over mixed soil; country open.	Numerous wells	Plentiful	
	- 02		"Manpoor."	8	74	20	71	A fair cart track, over mixed soil; country open in most parts.		None	fert, a good bazanr. 60 houses. At 2 m 5½ f. pass "Mahaseer," 26 houses, 1 well. At 4 m. 34 f. "Kurmoria." 75 houses, 2 wells. At 7 m. ½ f. pass "Bunnee," 40 houses, 3 wells; cross two small nullas.
	711	2	"Chundroora."	9	51	30	44	Cart track, principally over black soil; country open in most parts.	River and 3 wells.	3 shops	300 houses, with a bazan ronce a week. At 2 m. \frac{1}{3} f. pass "Nowapoora," 2\frac{1}{4} f. to the right of road, 2\frac{5}{2} houses, water from nulla. At 8 m. 1\frac{1}{4} f. cross
	"BHOPAL"	Political Agent at " Schore."	"C. Barree."		1	44		road; country covered with dense jungle.	weils.	dant.	a stream with water all the year, bed rocky. A small town with a well supplied bazaar. At 2 m. 5 f. cross "Barna" river, bed stony, and difficult, fordable 3 days after rain. At 5 m. 2 f. "Saimree," 4 f. to right of road, 75 houses, 2 wells, and "Jannair" river. At 9 m. 4 f. cross "Jannair" river, 70 yards broad, bed stony, banks easy, fordable 2 days after rain. At 11 m. pass "Foortulia," 12 houses, 1 well. At 12 m. descend a small but stony ghaut. At 14 m. Ferry opposite. "Barree," with 6 large boats and numerous canoes. A good ford 1½ m. below "Barree."
6			"AMRAWUD."	ð		49		Cart road, over black soil; country flat and cultivated.		plies proeur-	235 houses, bazaar once a week. At 2 m. 41 f. pass "Santnee," 50 houses, 1 shop, 20 wells.
			" Barkutch."	10	21/2	60	1	As above	2 wells and "Ner- budda" river-	8 shops	520 houses, a weekly bazaar. At 1 m. 1 f. pass "Saimree," 125 houses, 3 wells. At 3 m. 1 f. "Saimtulla," 110 houses, supplies procurable, 1 well. At 4 m. 2½ f. "Googulwarra," 185 houses, supplies procurable, 1 well and tank. At 6 m. 4 f. "Khuparria," 125 houses, supplies procurable. Good ford at "Barkutch," passable for carts (Vide Fords).
	-		Total Miles			60	13				



No. 7.—ROUTE from "BHOPAL" to "BARREE" and the "NERBUDDA," via "GOBRIA," "CHIKLODE," and "CHAMPANEER"



Division or De- scription	Nearest Civil Au-	Names of Places.	Stag	766.	Dista	nces.	Road and Soil.	Water.	Supplies.	Remarks.
of Terri- tory.	thority.		М.	F.	M.	F.				and the state of the state.
		"BHOPAL" TO "GOBRIA" ("OOMROWGUNJ.")	1-1	01			Cart road, over black 1 soil; country open	well and "Ajnar" river.	12 shops	110 houses, bazaar once a week. At 4 m. 1½ f. pass "Peeplanee," 100 houses, 1 well. At 6 m. 5 f. "Khujooria," 200 houses, 3 shops, 2 wells. At 10 m. 2 f. "Bussia," 40 houses, 1 shop, 1 tank. At 11.m. 3 f. "Juramoonia." At 13 m. 7 f. cross "Ajnar" river, sandy bed, banks steep.
. Внораз.	gen at "Sehore,"	"CHICKLODE"	01	73	25	03	Cart road, over black 2 soil; country open as far as "Khokurra," thence thick jungle.	wells and I tank.	3 shops	100 houses. At 2 m. 2 f. pass "Khokurria," 50 houses, water from "Betwa" river. At 2 m. 6 f. cross "Betwa," bauks easy, gravelly bed, and river 250 yards broad, fordable a day or so after rain. At 5 m. 1 pass "Rajmow," 1 f. to the left of road, 20 houses. At 6 m. 7 f. "Gailpoor," 20 huts, 1 well, pass through a gorge in the hills, road surrounded by dense jungle.
Ε.	Political Ag	"Champaneer."	8	1 1 2 2 2 2 2 2 2 2 2 2 2 2 2 2 2 2 2 2	33	73	Cart track, through I thick jungle; soil partly gravel and partly black.	well and stream of bad water.	3 shops; supplies not procurable,	50 houses, supplies scarce. At 6 f. pass "Burbntpoor," 75 houses, 1 well. At 1 m. 3 f. "Bordah," 25 houses, 1 well, and a nulla for 8 months. At 6 m. 5 f. "Kamthon," 6 huts, water from "Barna" river. At 7 1 ½ f. cross "Barna," 50 yards broad, rocky bed, banks easy, fordable 2 days after rain. At 8 m. 3 f. pass "Gar," 40 houses, 1 well.
		"Saimree."	9	4	43	34	As above; cross two "small nullas.	Jamneer" river and 2 wells.	Supplies none	75 houses; cross 3 nullas, banks easy.
		"BARREE."	8	4	51	78	As in Route No. 6 "	Barna" river	Plentiful	As in Route No. 6.
		Total Miles			51	74				

'/ No. 8.—ROUTE from "BHILSA" to "HOOSUNGABAD," oid "RAISEEN," "CHIKLODE," and "UKLEPOOR."

-										
Di io or 1 - scription of Terri-	Nearest Civil An- thority.	Names of Places.	Sta	ges.	Distr	mecs.	Road and Soil.	Water.	Supplies.	Remarks.
tory.	moray.		M.	ν.	М.	F.				
		BHILSA" TO "RAISEEN."	2 3				Tolerable cart track, over mixed soil; coun- try open.	Abundant, wells	Plentiful, from bazaar.	A considerable town, with good bazaar, commanded by a strong hill fort.
		"Bunchon"		*	20		As above			50 houses. At 1 m. 2 f. cross "Raiseen" nulla, banks casy. At 3 m. 4 f. pass "Ullee," 25 houses, 2 wels. At 6 m. 4 pass "Berolce," 20 houses, 1 m. 1.
	2,	"CHECKLODE."		11/4	30	12	Fair cart track, princi- pally over gravelly son, through dense jungle all the way.		3 shops	100 houses, supplies scarce; cross several nullas on the road, none of any importance.
"Внорад."	Agent at "Schor."	"Kulliakuburee."			37		Fair eart track, principally over black soil, difficult for earts in one or two places; country in parts covered with jungle.	tunk.		260 houses, bazaar once a week. At 4 f. cross a nulla. At 1 m. 64 f. pass "Nugree," 9 huts, water from nulla. At 3 m. 54 f. descend a short ghaut, road stony and bad, but slope easy. At 4 m. 13 f. "Unwai," 55 houses, 1 well, 1 shop. At 5 f. "Chopra" 8 huts, 1 well; near "Kulliakherree" pass "Bagulpoor" and "Naipra."
	Political Agent	"Usterook."			45		open.		pites.	20 houses. At 2½ f. "Kamakhera," 340 houses, 9 shops, 4 wells and tank. At 6½ f. pass "Amoda," 100 houses, 2 wells and tank. At 2 m. 5½ f. cross "Goodur" nulla, banks casy. At 4 m. 5½ f. "Bhorassa," 7 huts. At 4 m. 5½ f. "Koomree," 15 huts, 1 well. At 5 m. 7½ f. pass huts, water trop uses.
		" Hoosungabad."		4	61	54	Fair cart track, over black and mixed soil-	"Nerbudda" river and wells.	Abundant	British Cantonment. At 8 m. 5½ f. descend "Hoosungabad" Pass, 1 m. 1f. in length, road rocky and difficult for carts; at foot of ghaut pass "Nugergunge," a few huts, supplies none. At 13 m. 6½ f. "Muggurria," 8 huts, water from nulla. At 15 m. 3 f. "Jurrapoor," 110 houses; opposite "Hoosungabad," ferry with numerous.
		Total Miles			61	54		-11-11		large boats, ford 1 m. higher up.

Divisio or De- scriptio of Terr	Nearest n Civil Λu=	NAMES OF PLACES.	Stag	ges.	Dista	nces.	Road and Soil.	Water,	Supplies,	Remarks.
tory.	i- thority.		M.	F.	M.	F.	- de-track			
	Agent at "Schor	"Bhopal" to "Drep."	13	64			Good cart track, princi- pally over black soil; for the first five miles country broken, re- mainder open and cul- tivated.		4 shops	400 houses. At 5 m. 4 f. pass "Sycpoor," 22 houses, I well. At 6 m. 5\frac{1}{2}f. "Emutpoor," 4f. to left of road, 20 houses, I well. At 7 m. pass "Bowia," 175 houses, 4 shops, 20 wells. At 8 m. 5\frac{3}{4}f. "Misrode," 164 houses, 4 shops, 8 wells. At 9 m. 4\frac{1}{4}f. "Bycroopoor," 4f. to left of road. At 10 m. 4\frac{1}{4}f. "Ruttunpoor," 50 houses, 12 wells. I tank. At 12 m. 4\frac{1}{4}f. cross "Kurriasont" river, water all the year, 26 yards broad, crossing easy, a boat in the rains at this ford. At 12 m. 4\frac{1}{4}f. pass "Seemurda," 20 houses. At 13 m. 3f. cross a dry nulla, banks casy, stony bed.
* BHOPA	Pittical	"UKLEFOOR."	14	34	28	21/2	Cart track, principally over black cotton soils country open, with scrub jungle in parts.		I shop	25 houses. At 2 m. ½ f. pass "Murdehree," 6 huts, water from "Betwa" river. At 2 m. 4 f. cross "Betwa," which rises in the "Teeree" valley, 10 m. W. of "Murdehree. At 2 m. 6 f. pass "Khamkhaira," 14 houses, water from "Betwa" river. At 3 m. 6 f. "Etawa," 25 houses, 1 shop, 1 well. At 5 m. 2½ f. "Sobapoor." At 5 m. 5½ f. cross a nulla, which is crossed in the rains by a boat. At 7 m. 4 f. pass "Bissunkaira." 100 houses, 2 shops, water from "Anass" river. At 7 m. 5½ f. cross "Anass" river, banks easy. At 8 m. 4½ f. "Sunnoteea," 15 houses, 1 well. At 10 m. ½ f. "Heerania," 50
	Commissioner at	"Hoosungabad" (Can-	16	4	44	6.	As in Route No. 8			houses, 1 well, and a tank. At 12 m. 1\frac{1}{3} f. pass "Oomria," 60 houses, 1 shop. At 13 m. 6\frac{1}{4} f. "Bhigapoor," 15 huts. As in Route No. 8.
-	0,1	Total Miles		••	44	6 1				North Seattle Seattle

lviii

No. 10. -ROUTE from "BHOPAL" to the "NERBUDDA," vid "SHUMSGURH," "RAITHEE," and "MURDANPOOR."

12	100			1 40	de	-	20	15000000000000000000000000000000000000			
cir.	Division or De-	Nearest	Names of Parone.	otag	res.	Dist	a ice,	Read and Soil	Water	Supplies.	
	of Term-	thority.		M.	¥.	M.	F.			vapjaca.	Remarks.
			"Buopil" to "Shums- gurh."	ΙI	H			Good cart track, principally over black soil; country mostly open and cultivated.		3 shops	50 houses, weekly bazaar. At 3 m. 6 f
		Sehore	"Lowerpare."	13	61	25	* 1800	Tolerable cart road, principally over black soft, country entitiva- ted.	water throughour	i shop	pass "Sammuspoora," 25 houses, water from "Kairwa river. At 1 7 \(\frac{1}{4}f\), pass "Lissodia," 19 houses, 1 well. At 6 m. 3 f. press "Charmundiee," 51 houses, 2 shops, 2 wells. At 7 m. 6 f. pass "Ammema," 10 huts, 1 well of good water and 1 brackish. At 12 m. 4\(\frac{1}{2}f\), descend
	'Bug PAL	Agent at "	"Joonapanie."	12	112	37	6 2	Good eart road to ghaut, which is stony and not practicable for wheel- thick		None	a short ghaut, rather difficult for cares. 11 huts. At, cross the "Koolar" river, aks rather high, but passable, water all the year. At 2 m. 43 f. pass "Jalpeeplea," 31 houses, 1 shop, water from "Outowhe" nulls; recross the "Koolar" river. At 11 m. if f. nass "Jolius
		Polit cal	"Barner,".	10	2	18	() <u>1</u>	Good care track, over black so; parrially cultivated country.	20 weits, and nulla for 6 months.	Bazaar of 3: shops.	poora, 10 houses, water from "Koolar" river, 410 houses, buzaar weekly. At 1 m 3 f. pass "Barda," 32 houses, 2 wells; cross a ary in near "Jummoonia." At 5 62 f. pass "Burkole," 54 houses, ! shop, I well. At 7 m. 4 f. cross Bubber" river, water for 8 moonths, 60 yards broad, bed sandy, banks low, forflerie 6
			"Mordsneogr."	7	21	55	24	Good cart track, over black soil; country flat open, and mill collisated.		8 shops	houses; I hoat to contain 70 men; bazaar week- ly. A 1 m. 7 f. pass "Nowagaum," 146 houses, 1 hop. 2 c. A 1 3 m. 3 f. cross nulls. At 1 m. 3 f. pass "Majurkooce," 89 houses, 2 shops, I well. At 5 9 f. cross
	427		Total Miles	(Sec.)	10	35	21	THE STATE OF	AT ENIRA		"Timbronn" river, breadth 25 vards, banks easy.



No. 11.-ROUTE from "SEHORE" to "PEEPULTHONE" and the "NERBUDDA"

	or De-	Nearest Civil Au-	Names of Places,	Sta	ges.	Dista	псен,	Road and Soil.	Mater.	Supplies.	Remarks.
0	f Terri- tory.	thority.		AI,	۲.	M.	F.				AV D-00 /3 (T.B.C)
			"Sehore" to "Oolia- mun.	9	Ġ.			Good cart track over black son; countr open and mostly cul- tivated.	13 wells	l shop; supplies scarce.	234 houses, and bazaar. At 1 m. 4 f. pass "11k-kama," 14 houses, 1 well. At 2 m. 4½ f. "Chundehree," 35 houses, water from 9 wells, and "Sheo' river. At 3 m. 2½ f. pass "Khairakeree," 9 houses, water from 3 wells and "Sheo' river. At 2½ f. cross "Sheo' river, breadth 15 yards, fordable 5 hours after rain. At 6 m. 7½ f. pass "Bhysakairee," (2 houses, 1 shop, 3 wells. At 9 m. 3½ f. cross "Kolassee" nulla, banks easy, fordable 2 hours after rain.
"Buorat"	Political Agent at "Selono"	"Prepulthone."	11	74	21	51	Road as above	II wells	9 shops	332 honses, weekly bazaar. At 1 m. 4 f. pass "Bairkairee," 13 houses, 1 well, supplies from "Onljamu." and surrounding country. At 5 m. 1½ f. cross "Patara" river, water for 8 months, breadth 45 yards, bed stony, banks high, but ford good, fordable 2 days after rain. At 5 m. 2½ f. pass "Mowara," 48 houses, 1 shop, 3 wells, and Patara" river. At 7 = 4 f. pass "Rangorth," 15 houses, 1 well, and river. At 8 m. 1¼ f. recross "Patara" river, breadth 190 yards. At 10 m 4½ f. "Kunnehria," 56 houses, 1 shop, 15 wells.	
			"Nowapoor."	11	63	33	3.	Good cart road, over black soil; country flat, open, and culti- vated as far as the ghaut, afterwards thick jungle.		l shop, and sup- plies from "Larkoe."	46 houses. At 1 m 2 f. pass "Pangu," 55 houses, supplies from "Perpulthone," water from 6 wells. At 2 m. 1 f. cross "Koolar" river, banks easy. At 1 m. 1 f. pass "Gooradia," 87 houses, 2 shops, 3 wells. At 4 3 f. pass "Mundlegurh," 10 houses, 1 shop, 2 m. At 5 m. 3 f. cond "Mundlegurh" ghant, 6 f. long, easy in most parts. Cross "Cheep" river at 7 m. 1 f., water all the year, breath 120 yards, banks easy. At 7 m. 6 f. "Sunkota," 10 houses, water from "Cheep" river.

lx



"Itarsi, 170 houses, i shop, water from 2 weil (ross "Nurder" nulla between "Itawa" or 'Itarsi," water 8 mouths, fordable a few hou		al "Schore,"	"Wassdarr."	5	42	01	fool cut mrk, or next ed contry for the first part cover- ed with thin jungle, thence flat, open and cultivated.	110,440	3 shops	157 houses At 5 m. $2\frac{1}{2}$ f. pass "Sampoor," 130 houses, 4 shops, 36 wells. Cross the "Ajnal" river close to "Wassdair," breadth 80 yards, banks easy, fordable 2 days after rain.
	"Brop	Ag					As above	"Nerbudda" and	[10 shops	3 m. above. At 3 m. I f. pass "Itawa" and "Itarsi, 170 houses, i shop, water from 2 wells. Cross "Nurdee" nulla between "Itawa" and "Itarsi," water 8 months, fordable a few hours after rain.

IX.

SI

No. 12.—ROUTE from "ASHTAH" to NIMAWUR" and the "NERBUDDA," via BHOWRA" PUTRANEE," and "JEEAGAUM."

Division or the	Civil Au-	NAMES OF PLACES.	Sta	ges.	Dista	nces.	Road and Soil.	Water.	Supplies.	Remarks,
of Teni-	thority.		M.	F,	м.	F.				
и Внорас.	Political Agen at	"Asrtan" to "Enow- ra"	8	0.0			Good cart track over red soil; country open and cuitivated.	17 wells, 2 nullss .	10 shops	298 houses, weekly bazaar. At I m, 6 f cross "Pupnas" river, 100 yards broad, bed stony and sandy, fordable I day after rain. At 3 m, 4½ f. pass "Wunudkaira," 20 houses, water from "Pupnas" river. At 4 m, 1½ f. "Katree," 25 houses, water from river. At 4 m, 1½ f. "Sobakairee," 20 houses, water from "Pupnas" river. At 4 m, 7½ f. "Bajair," 99 houses, water from river.
	0.4	"Petranel."	11	12	19	4	Good cart road to "Keonce," afterwards practicable, but a little difficult for wheeled earriage.	"Jamueer" river.	Supplies from "Hurrungaum.	100 houses. At 3 m. 6 f. pass "Hurruspoor," 30 houses, 1 tank. At 4 m. 1 f. descend "Keonee" ghaut, 4 f. long; cross "Jamneer" nulla at the foot of the ghaut. At 10 m. 4½ f. recross "Jamneer" river, banks casy, fordable 5 hours after rain.
Beitisu	Collector of * Nimawur	"JEEAGAUM."	11	3	30	7	Fair road: open conntry; soil mixed.	Jamneer" river and & wells.	30 shops	240 houses, bazaar weekly, cross "Jamneer" river twice. At 3 m. 3 f pass Joonspanee," 25 houses, water from "Jamneer" river. At 5 m. 11 f Hurrungaum." 154 houses, 13 shops, water from river and 4 wells. At 7 m. 7 f. "Suolgaum." 80 houses, 1 shop, water from "Jamneer" and 8 wells.
	0	NIMABUR.",					As above	"Nerbudda" river and 7 wells.	13-shop s .	A large village, 400 houses, weekly bazaer. At 1 at 14 f. cross "Januer" river, banks casy, fordable 2 days after rain. At 1 m 3½ f. pass "Bookhia," 30 houses, water from "Janueer" river. At 5 m. 3 f. pass "Bordah," 25 houses, water from "Janueer" river. At 6 m. 4 f. "Sundlepoor," 554 houses, 70 shops, 18 wells (a ferry with several boats).
-	100		PATE!	A Park	DIG	-2		E SHIP LEVE		

lsii

No. 13.—ROUTE from "RAGOOGURH" to the "NERBUDDA," vid "HAT-KA-PEEPLIA," "OON.CHODE," "KUNNOD," "KOWLASSA," and "NIMAWUR."

Division or De- scription of Terri-	Nearest Civil Au-	Names of Places.	Sta	ges.	Dist	ances.	Road and Soil.	Water.	Supplies.	Payra
tory.	thority.		31.	P.	М.	F.			ouppites:	Remares.
CINDIA "DEWASS.	"Indon."	"Hat-ka-Peeplia." "Oongrode."	9	2		14	Good cart track over black soil; country	Abundant. from		A large village of 1,000 houses, bazaar quee a week. At 4 m 6 f. passe" Kurnawad," 2 f. right of road, 150 houses, 7 shops, water from 8 wells and river. Cross "Saindla" river near "Kurnawad," bed sandy, rord easy, fordable in 5 hours after rain. Large village. At 8 m. 24 f. cross "Kalee Sind"
800		"Bæejwarra."	9	I	27	21	Cood cut soil partly black and partly cky; guaut tolerable.	3 wells, and a nulla		river, 50 yards wide, bed sandy, banks easy, fordable a few hours after rain. 150 houses. At 3 m. 2 f. pass "Kairee," 12 huts. I well. At 4 m. pass "Duntallao." 7 huts, I shop, I spring of bad water. At 4 m. 1 f. descend
H	Nimay ar.	"Kunnod."	13	51	40	73	Cart track over black if; one or two dry nulls to cross, diffi- cult o cross owing to	tanks	25 shops	ghaut, first part easy for wheeled carriages, a little more difficult further down. At 7 m. pass "Hutnorie, 15 huts, water from nulla and 2 wells. 697 houses, bazaar once a week. At 2 m. 4 f. cross "Duttonee" nulla. At 4 m. 2 f. pass "Bawreckairee." 75 houses, 3 shops, 5 wells.
LRITISH	Collector of	"Aujnass,"	10	5	51	434	large stones. Cood cart track,		5 shaps	At 3 m. 3 f. trilling descent, cross "Duttonee" river four times, rather difficult. At 9 m. 1 f. "Killoda," 50 houses, I well, and river. At 9 m. 2 f. "Bagunkairee," 80 houses, 3 shops, 5 wells, and river. At 11 m. 7 f. "Kassernee" river, water for 10 ments.
		"Nimawur."	12	54	64		through thick jungle. As above			150 houses, 4 shops, 25 wells. At 8 m, 4 f. "Kowlassa," 75 houses, supplies procurable from surrounding country in considerable quantities. 400 houses. At 6 m, 63 f. cross "Bangdee" river, passable for carts. There is a ford and a ferry of
		Total Miles			64	2"		OBLIGATION OF	" Hindia "	opposite bank of the "Ncrbudda."



No. 14.—ROUTE from "RAGOOGURH" to the NERBUDDA," vid "BAUGLEE" and "KATAPHOR."



Division Description	Civil Au-	Nambs of Stages.	Stng	es.	Dista	nces.	Road and Soil.	Water.	Supplies.	Remares.
of Terri- tory.	thority.	We see the	M.	F.	M.	F			-t .	
R JAH O MAJAH O B. UGLEK DEWAS.		• "Ragoogurh" TO "Bauglee."	14	2			Good cart track over mixed soil; country open.	"Kalee Sind" river and wells.	Abundant	A large village and good bazaar. At 3 m. 2 f. cross "Saimla" river, fordable in 6 hours after rain. At 5 m. 1 f. pass "Heerapoor. 25 houses, water from "Saimla" river and 3 wells. At 7 m. 4 f. pass "Bamon," 60 houses, 2 shops, 3 wells. At 9 m. 4 f. pass "Gooraria," 35 houses, 2 wells. At 11 m. 2 f. f. pass "Berrio," 300 houses, water
	Indore	"Bujrungurh"	6	1	20	3	Good cart road as far top of ghaut: ghaut very difficult.	"Kairee" river	2 shops	from wells and large nulla. 30 houses. At 2 m. 2 f. pass "Pectah, a few huts. At 4 m. commence descent of "Bauglee" ghaut, which is not practicable for carts.
HOLK R.		"KATAPHOR!"	9	13	29	41	Cart road, rather diffi- cult; gravelly soil; thin jungle.	Water from river	· Large bazaar	A large village. At 3 m. 1½ f. cross river, fordable 4 hours after rain. At 4 m. 7 f. pass" Chorun, 35 houses, water from "Kairee" river. At 5 m. 5½ f. pass "Bhelee," 25 houses, 1 well and river. Cross "Chundkahee" river close to "Kataphor," fordable a few hours after rain.
Вкитен.	Callector of Ninawur.	"Sutwass."	8	4 2	38	0	Good cart track; country open	Abundant, fron wells.	25 shops	254 houses, bazaar once a week. At 1 m. 7 f. pass "Sultunatpoor" and "Kitowla," 60 houses, 5 shops, water from 4 wells and river. At 2 m. 5½ f. pass "Baroot," 35 houses, 2 wells and river. At 3 m. 4½ f. "Hurrozpoor," water from river. At 4 m. 3½ f. pass "Mandool," 20 houses, 1 well and river. At 6 m. pass "Dabbree," 40 houses, 3 wells and a nulla, 1 shop.
-		Total Miles			39	0	3			

GI

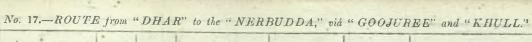
No. 15.—ROUTE from "INDORE" to the "NERBUDDA" vit "PEEPULDAH," "KATCOTE," and "BUKKUTGURH."

Divisio or De acriptio of Terr tory.	Nearest Civil Au- thority.	Names of Places.	Stag	ges.	Dista	F.	Road and Soil.	Water.	•Supplies.	Ярманкв.
SCINDIA. HOLKAR	Pilitical Agent Agent Gurrant at a Mandle it. " "Indore."	"INDORE" TO "PERPUL- DAH." "KATCOTE" "BUKKUTGURH." Total Miles	14	6	28	6	mixed soil; country open, and mostly cul- tivated.	wells and one nulla. Water from "Ner-	8 shops; sup- plies scarce.	300 houses; supplies procurable. 150 houses; supplies not procurable in any quantity. At 3 m. 6 f. descend "Peepuldah" ghaut, made road. At 8 m. 42 f. cross river, banks easy. At 10 m. 4 f. "Chundoopoora," a small village with 2 shops, water from river. At 11 m. 4 f. cross "Sookree" river, bed stony. 25 houses; a ferry with 4 large boats. At 6 m. 7 f. "Chariawawur," 2 huts. Road from "Bukkutgurh" ferry to "Asseergurh."

No. 16 .- ROUTE from "MHOW" to "MUNDLESIR," via "BURGOONDA" and the "JAM" GHAUT.

8	Division or De- cription	Nearest Civil Au-	Names of Stages.	Sta	ges.	Dista	necs.	Road and Soil.	Water.	Supplies.	Remarks.
•	tory.	thorsty.	6	M.	F.	M.	F.				
			"Мном" то "Снота Јам.	1.3	4		4.	Good cart track; country open; soil mixed		8 shops	49 houses, and travellers' bungalow. At 4 m. 5\frac{3}{2}f'. "Burgoonda," 42 houses, 2 wells and 2 shops. Cross several nullas by stopy fords.
			"MUNDLESIR."		6	31	2	Good cart track; after descending ghaut the country is open			Abandoned cantoument. At 5½ f. descend "Jam" ghaut, good made road. At 7 m. 5½ f. pass "Bagdera," 16 hones, 2 shops. Cross several small nullas and pass several villages.
		•	Totol Miles		1	31	2				







Division or De- cription of Trui- tory.	Nearest Civil to-	Names of Places.	Star M.	ges.	Dista		Road and Soil.	Water So	pplics.	Remanks.
		" DHAR" то " NALCHA".			4.	- 1	Fair cart track, over mixed soil; country open.	Numerous wells 40 sho and a tank	ops.,	Encamping ground on E. side, 250 houses. At 6 m. 3½ f. pass "Delawor," 200 houses, 3 shops, water from tank and wells. At 6 m. 3 f. "Sulkumpoor," 75 houses, 1 shop, water from tank and wells.
		"GOOJUREE."	14	73	30	2	easy ghant; road rather stony below the ghaut, which is 5 m. long and covered with	-	ops	100 houses. At 11 m. 22 f. cross "Karrun" river, bed stony, crossing easy; pass several small Bheel villages in this stage.
a	-	Total Miles	•		42	5¼ 5¼		From "Nerbudda" Severs	al shops	Small village on the "Nerbudda" river; Telegraph station on opposite side; treatle bridge constructed every season from December to June; numerous boats.

No. 18 .- ROUTE from "DHAR" to the "NERBUDDA" via "MUNNAWUR."

Division or De- scrip ion	Nearest Civil Au-	Names of Stages.	Stag	es.	Dista	neces.	Road and Soil.	.Water.	Supplies.	Rewarks.
of Terri- tory.	thorily.		М.	F.	М.	F.			papp	AN GLAN BLOY
Scindia "DH.R"	l Agent u pawur	"DHAR" TO "KIRKIA". "MUNNAWUR." Total Mues			31		Tolerable cart road, the latter part through thin tree jungle. Tolerable cart road; thin jungle, and open country, partially cultivated.	36 wells and "Mann" river.		8 houses. At 1 m. 5½ f. "Gobria" nulla. At 3 m. "3 f. cross "Bundee" nulla, descend "Bomba" ghaut for 4 m. 5½ ghaut ansy. At 6 m. ½ f. "Chelai," 21 hous, water from nulla. At 7 m. "Saklee," 8 houses. At 10 m. 2½ f. a short descent, thin tree jungle. 619 houses, weckly bazaar. At 3½ cross "Indola', river. At 1 m. ½ f. "Purbutpoor." At 2 m. 4½ f. "cross "Mann" river. At 2 m. 4 f. "Kamta," 7 huts. At 9 m. ½ f. "Cheerekun," 18 houses, 1 shop.

N.B .-- From "Munnawur" roads go to the different fords and ferries of the "Nerbudda." "Chickulda" is the best ford in this part of the country.

lxvi



No. 19.—ROUTE from "BHOPAWUR" and "SIRDARPOOR" CANTONMENT, to the "NERBUDDA," via "TANDA," "BAUG," "KOOKSEE," and "CHICULDA."

Division or De- scription of Terri tory	Nearest Civil An-	NAMES OF PLACES.	Sta	ges.	Dista	nces.	Rosd and Soil.	Water.	Sapplies.	Remarks.
В-ла о Внав	W.F.	"Bhopawur" to "Pandah."	13	34			Good cart track; de- scend a rather stony ghaut.		41 shops	125 houses, weekly bazaar. At 3 m. 1 f. "Ring-nade," 6 shops, 250 houses, numerous wells. At 8 m. 6 f. f. descend ghaut, practicable for earts, but stony; cross nulla, bank easy.
	Bhopa	"Baug"	12	54	26	11	Good cart track through jungle; soil gravelly.		95 shops	367 houses. Several villages of 3 or 4 huts on the road.
DIXAR.	gen a	Kooksee."	13	5	39	61	As above	85 wells	117 shops	1.072 houses. 6 small Bheel villages of 2 or 3 huts on the road.
HOLK R DIAM. DIA	Wittica A	" CHYCELDA."	13	24	53	01	Road as above; patches of serub jungle.	" Nerbudda" river	40 shops	250 houses; good ford across the "Nerbudda" at "Chiculda."
П	-	Total Miles			53	03	·	Nen AC		

No. 20.—ROUTE from "OODEYPOUR" to "DOONGURPOOR," via "KHAIRWARRA."

District.	Nearest Civil Au-	NAMES OF PLACES.	Sta	R,ear	Dist	арсез.	Read and Soil.	Water.	Supplies,	Rewarks.
	thority.	Name and	М.	F.	М.	F.			1	
Meywar."	Joits at Ag n a* Neem ch,"	"Oodeypoor" to "Kaya" Carried over	21			04	Good hard cart track gravelly soil; thin jungle.		5 shops	A straggling Bhcel village of about 400 houses, spread over several hills; encomping ground confiped. At 2 m. 5 "Chabeena," 45 houses, 6 wells, 2 shops. Road bordered by steep intricate hills and thin jungle; a pathway (thifficult for horses) runs from "Oodeppoor" to "Kaya," a short way to the west of the road.

6		
a	d	
5	a	
с	3	Ľ
5	=	ĕ
	-	ı

OCH COVERNO										
District.	Nearest Civil Au-	Names of Places.	Stag	es.	Dista	nces.	Road and Soil.	Water.	Supplies.	Renaers.
Willey Willey	thority.		М.	F.	М.	p.		in district		
		Brought over			12	01				
		" Jawur."	11	0.3	23	1	Good hard cart track; gravelly soil; thin jungle.		3 shops	40 houses. At 5 m. 3½ f. ascend and descend a short narrow pass, rather steep and narrow, but practicable for guos and carts. At 6 m. 3½ f.
		a din-ins					State (15			"Andaree," 40 Bheel huts. At 7 m. 4\frac{3}{2} f. pass "Modee," 40 Bheel huts. At 9 m. 5 f. ascend and descend a short pass. During the whole of this march the road is surrounded by high and steep and intricate hills, covered with thick jungle.
"Меужа"	at "Nemeh	"Pursad"	12	64	35	71	As above	Nulla and wells	15 shops	80 houses. At 1 m. 3\frac{3}{4} f. pass "Teedee"; cross "Teedee" river several times without difficulty. A. 5 m. 2\frac{3}{4} f. pass "Padoona," 40 huts. At 9 m. 6\frac{3}{4} f. pass "Barra," 20 huts, 1 shop; country steep, rugged hills, covered with thick jungle.
"WE	Political Argen	"RAKUBDEY."	10	24	46	2	As above	River	Abundant for a small force.	A large village. At 4 m. \(\frac{5}{4}\) f. pass "Peeplee," 400 Bheel huts, scattered over the hills; country jungly and intricate as above.
	Poli	"Khatrwarga."	10 ;	5	56	7	As above	Abundant	As above	100 houses, and travellers' bungalow. Head Quarters of Meywar Bheel Corps. Cross river near "Bakuhdey," 100 yards wide, bed stony; difficult in rainy weather. At 4 m. \frac{1}{4}f. cross "Some" river, casy for carts, river 100 yards wide. At 4 m. 7\frac{1}{4}f. pass "Kagdur," a straggling Bheel village, spread over numerous hills.
		"Doongurpoor."	14	0:1	70	71	Good cart track; soil red and gravelly; thin jungle		Abundant	A considerable town, surrounded by walls and rude hill, fortifications; encamping ground N. of town. Residence of "Doongurpoor" Rajab. At 5 m. 4 f. pass, "Daval," 150 houses, 5 shops. At 12 m. 1 f. cross nulla. No supplies along the road from "Khairwara" to "Doongurpoor" sare at "Daval."
	A GI-Y	Total Miles		: 4	70	71/2				



No. 21.—" ROUTE from "OODEYPOOR" to "SALOOMBUR" via "KORABUR."

District.	Nearest Civil Au-	Names of Places,	Stag	ges.	Distances.		Road and Soil.	Water.	Supplies.	Remarks.	
175	thority.		М.	F.	м.	F.					
CODEY-		OODEYPOOR" TO "SACRODA."	11	71			Cart track over hard gravelly and rocky soil; country hilly, without jungle.	1	8 shops	50 houses; country open and partly cultivated; road passes through a range of hills by a fortified gateway of considerable strength; country between gateway and "Oodeypoor" is hilly.	
"KORABUR" "ODDEY" CHIF.	eemac	"Korabur"	12	73	24	7‡	Cart track, practicable, but much out of re- pair; country very uneven and hilly, thin scrub jungle.	wells and river.	Abundant	A large village, residence of the "Korabur" Chief. Road between "Sacroda" and "Korabur" is much out of order, is practicable, but difficult for guns; country hilly, thin scrub jungle.	
SALODM BUR.	at e	"GENGLA"	12	04	35	74	Cart track as above, but not so hilly.	Abundant, from river.	20 shops	300 houses, 20 shops; situated on "Debur" lake. At 9 m ± f. pass "Goodal," 40 houses, 3 shops; cross a broad sandy river several times during the march, deep sand.	
64 SALO	Politica Agent	"Saloombur"	11	35	18	$3\frac{1}{4}$	Road as above; thin jungle.	Abundant, from river and tank.	Abundant for a small force.	commanded by a hill fort of some strength; encamping ground S. of town. At 1 m. 4½ f. pass "Surradee," 100 houses. At 3 m. 1 f. pass "Singavallee," 40 houses. At 4 m. 1½ f. pass "Macudsaim, 50 houses, one tank. At 6 m. 7½ f. "Hunnomanka Gamda," 80 houses, I shop,	
		Total Miles	48	34	48	31			-	country covered with thin jungle, pass for the first few miles close to the "Debur" lake.	



No. 22.—ROUTE from "SALOOMBUR" to "KHAIRWARRA," vid "KALLIANPOOR."

			St.			-				HENE WENTER HONDING
District,	Nearest Civil Au-	NAMES OF PLACES.	Sta	Res	Dist	thees.	Road and Soil.	Water.	Supplies.	Remare.
	thority.		М.	F.	М.	F.				
" SALUOMINUM"	l e muct.	SALOOMBUR TO	13	45			Cart track, much out of repair.	Nulla and wells	10 shops	250 houses. At 1 m. & f. pass "Kugrata," 40 houses At 2 m. 7\(\frac{1}{4}\) f. pass "Dhal," 80 houses, 2 shops, 2 wells. At 5 m. 3\(\frac{1}{4}\) f. pass "Toda," 100 houses, 1 well. At 8 m. 1\(\frac{1}{4}\) f. pass "Mollara," 80 houses. At 9 m. 6\(\frac{1}{4}\) f. pass "Gopalpoor," 30 houses; cross "Goomtee" river, 200 yards wide, bed stony, impassable in wet weather; encamping ground N. of village.
on.,	Al Agen at	"KALLIANPOOR."	6	74	20	4	Fair cart track, but stony.	Nulla and wells	3 shops	100 houses. At 3 m. & f pass "Koodha," 80 houses, thick jungle and low hills; encamping ground E. of village.
"DOONGURPOOR."	Political	"Knairwarra"	11	31	31	7.1	Cart road, much out of repair.	Abundant	Abundant for a small force.	100 houses and travellers' bungalow. Head Quarters Meywar Bheel Corps. At 4 m. 2\frac{3}{2}f. 'Mussara ke Oobree,'' 100 Bheel huts. At 6 m. 1\frac{3}{4}f. cross ''Soame'' river, 1100 yards wide, bed stony, and impassable in rainy weather. At 7 m. 7\frac{1}{4}f. pass ''Khandee Oobree.'' At 9 m. 7\frac{3}{4}f, pass ('Khandee Oobree.'' At 9 m. 7\frac{3}{4}f, pass
		Total Miles	31	71	31	· 7±				"Bunjaree"; country jungle and low hills.



No. 23.—ROUTE from "DOONGURPOOR" to "BANSWARRA" and "RUTLAM," vid "SAUGWARRA."

		-		-		-					
7	District.	Nearest	NAMES OF PLACES,	Stag	es.	Dista	nces.	Road and Soil.	Water.	Supplies.	. Hemanrs.
		talority.		М.	F.	М.	F.				
	N POOR.		"DOUNGURPOOR" TO	11	03		.,	Good cart track; soil mixed; country hilly and jungle thick.	From river,	8 shops	100 houses; encamping ground N. E. of village on open ground. At 7 m. 2½ f. pass "Lowlowpour," 10 huts. Cross "Tandee" river a number of times during this stage, without difficulty.
*	" Doone U. Po R	N emuel	"Saugwarra."	14	63	25	71/2	Road as above; country covered with jungle, and hilly.	2 tanks, water abundant.	Abundant	Large village; encamping ground on S. side. At 3 m. 4 f. cross. "Mowraiu" river. At 3 m. 5½ f. pass. "Burda," 50 huts, 2 shops. At 5 m. 3½ f. cross. "Bunnee" river, 85 yards wide, bed sandy, banks low. At 9 m. 7½ f. pass. "Nundore," 25 huts, 2 wells of good water.
	 tical Agen at "N	en t "	Gurree.	10	7	36	61	Road as above; country open.	River and 2 wells.	8 shops	100 houses; encamping ground at N. E. side. At 3 m. 2\frac{1}{3} f. pass "Jettana," 60 houses, 4 wells. At 4 m. 5\frac{3}{3} f. pass "Belora," 350 houses, 4 shops. At 7 m. 2\frac{1}{3} cross "Mhye" river, 1 f. 60 yards wide, bed stony, banks high, fordable for carts in November. At 8 m. 1 f. pass "Parola," 30 houses, 2 wells. At 10 m. 3\frac{1}{4} f. cross "Sap" river to "Gurree."
	Ber hra		"Tolwarra."	11	43	48.	3	Good cart track; country open; soil gravelly.	I tank and 4 wells.	6 shops	150 houses; encamping ground N. of village. At 2 m. pass "Portapoor," 150 houses; cross nulla at "Purtapoor."
			"Banswarra."	6	61/4	55	11	Road good; * country open.	Abundant	Abundant	A considerable town, walled and commanded by hills on the S. side; cheamping ground on the W. side; residence of "Banswarra" Rajah. At 1 m. 5 f. pass "Sundlepoor," 20 houses, water from river. At 4 m. 2 f. pass "Koompra." 100 houses, 2 wells, 1 shop, 1 tank. At 5 m. 6 f. pass "Lordah." 25 houses, 2 wells,
			Carried over,	**		55.	13		100	100	y. Fant souther so notines, a stella.

IXXi

made
и
in
200

10	181			_		-	_				The second second
5	Inwriter.	Nearest Civil Au-	Names of Places.	Sta	ges.	Dist	nees.	Road and Soil.	Water.	Supplies.	Remarks.
HTA TO	11 3	thority.		М.	P.	М.	F.				
	2.	it at	Brought over	1.		- 55	14				
	"B NSWARIA"	Pointed Agental	"CHOTA SURWUN"	13	21	68	34	Fair cart road; soil mixed; thick jungle in parts.	Scarce in the hot weather.	None.	Small Bheel village. At 4 m. $3\frac{1}{4}f$. pass "Burroda," 40 huts. At 5 m. $1\frac{3}{4}f$. cross "Mhye" river, bed stony, 250 yards broad, fordable in November, banks high. At 10 m. $4\frac{3}{4}f$. pass "Kotumbee," 25 Bheel huts.
No.			"Burra Surwun"	12	43	81	$0\frac{1}{4}$	Fair cart read; country hilly, and thick jungle.		lā shops	250 houses; supplies plentiful for a small force; encamping ground on the N. side: pass one or two small nullas.
	887148	Political Agent at	"Seylana"	7	34	88	33	Fair eart road; country hilly, and jungle be- low the ghaut.		Abundant	A considerable town; residence of "Scylaua" Rajah; encamping ground E. of town. At 4 m. 2\frac{3}{2}f. ascend ghaut into "Malwa," ghaut easy At 5 m. 1\frac{1}{2}f. pass "Kotra," 10 houses, 2 wells; country open above ghaut.
* 1	" Byt am	Politic o Mo	"RUTLAM"		1.00			Gond road; mixed soil; country open and cultivated.		Abundant	Large city; residence of "Rutlam" Rajah; encamping ground N. of town. At 3 m. 1½ f. pass "Dhamnode," 400 houses, S. shops, 1 wells. At 6 m. 4 f. pass "Dehlunpoor," 75 houses, 1 shop, 2 wells. At 9 m. 3 f. pass "Banujli," 25 houses, 2 wells, 1 tank. At 10 m. 2½ f. pass "Burrore," 20 houses.
-			Total Miles.			100	23	the state of the state of			

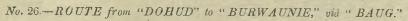


No. 24.—ROUTE from "JABBOOA" to BANSWARRA," via "THAUNDLA" and "KHOOSHALGURH."

	1		_										
Territory.	Nearest Civil Au	NAMES OF PLACES.	Sta	ges.	Dista	inces.	Road and Soil.	Water.	Supplies.	Remarks.			
	Court(y.		М,	F.	M.	P.			Барранд				
-Улипо А."	Political Agent at "Bhopavur."	Jabbooa To "Bug- gore"	-8	7			Fair cart track; soil mixed; thick jungle.	1 tank and "Nug- gree" river	8 shops	70 houses; encamping ground confined. At I m. 2½ f. cross "Annass" river at its junction with "Sonarun" river, bed stony, banks low, fordable a day or so after rain, road runs for a great part of the way through thick jungle; cross "Nuggree" river close to "Buggore."			
. J.	Polit	"THAUNDLA",	8	51	17.	414	Road as above; thin jungle.	River	Abundant, 110 shops.	A large village. At 2 m. 6½ f. pass "Auggraul," 70 houses, I'shop, 14 wells. At 7 m. 5 f. cross "Sewgurh" river, fordable a day or so after rain.			
BANSWARKA.	ch."	"Khooshalgurh"	16	3	33	74	Road as above; country hilly jungle thick.	4 wells and nulla	Abundant, 50 shops.	Large village of 400 houses. At 7½ f. cross a rather difficult ghant. Several Bheel villages lie along the road, but are without supplies of any kind; road crosses several small nullas.			
	Agent a	Agent a	Agent a	Agent a	"Kullinjra"	13	134	47	4	Road as above; country covered for the greater part of the way with thin low jungle.	wells and tank	18 shops	300 houses; encamping ground N. E. of village. At 2 m. $5\frac{1}{2}$ f. pass "Burwai," 200 houses, 2 shops. At 4 m. $6\frac{1}{4}$ f. cross river, 200 yards wide, bed loose stones, difficult in the rains. At 7 m. $3\frac{3}{4}$ f. pass "Tambisuca," 100 houses, 5 shops. At 9 m. $6\frac{1}{4}$ f. "Machoo," 80 houses. At 12 m. 5 f. cross river, 200 yards wide, bed sandy.
	Political	Banswarra"	17	1	64	5	Road as above; partly cultivated country.	Abundant	Abuudant	A considerable town, residence of "Bauswarra" Rajah. At 2 m. 4 f. pass "Nagarwarra," 400 houses, 1 shop, 9 wells At 5 m. 2½ f. pass "Chooklai," 500 houses, 1 shop, 4 wells, 1 tank. At 10 m. 4 f. pass "Salhia," 200 houses. At 12 m. 2f. pass "Heegapor," 350 houses, 3 shops. At 15 m. ½ f. Teckria," 600 houses, 1 shop, 6 wells.			
	-3	Total Miles			64	5			A THE REAL PROPERTY.	0 wens.			

1	Y		
	1		
L)	L	

District.	Nearest Civil Au-	Names of Places.	Stag	res	Dista	nce.	Road and Soil.	Water.	Supplies.	Remarks.
	thority.		М.	F.	M.	P.			Supplies	TIEM AND W
"Donup."	Politi al A t. t. Rewa Kat.	" Dohud" to "Tanda."	13	5 1			Good cart track over red soil; country pretty open.	4 wells and tank	10 shops	60 houses, encamping ground to N. E. side of village. At 2 m. 1\frac{1}{2} f. cross "Khan" river, bed rocky. At 5 m 4\frac{1}{2} f. pass Bordie, 40 houses, 2 wells. At 11 m. \frac{1}{2} f. pass "Timehra," 20 houses, 2 wells and tank. At 8 m. 2\frac{3}{2} f. cross "Kallee" river.
ABBOOAB	idor ," and Pelitical Shopawar."	"THAUNDLA"	13	34	27	07	Fair eart track : country open ; soil grayelly.	River	110 shops, abundant.	A large village. At 1 m. $7\frac{1}{4}$ f. cross "Annass" river, 110 yards wide, loose round stones, banks steep. At 4 m. f. pass "Rumbapoor," 100 houses, 10 shops, 3 wells. At 7 m. $4\frac{1}{4}$ f. cross a rather difficult nulla. At 12 m. $2\frac{1}{4}$ f. cross "nulla," 66 yards wide, banks easy.
Поккав ано " Јавноо. мекер.	A istan Tudor Agen Bhop	"PITLAWUD"	14	23	41	61	Good cart road; soil hard; thin jungle most of the way; as- end short steep ghaut.	river.	Supplies abundant,	A large village, part belonging to Holkar and part to "Jabbona"; encamping ground on S. side. At 6 3 pass a well of good water. At 7 m. ascend a steep ghant, but practicable for carts and guns; country near "Pitlawud" open and cultivated.
п	Firs A	"Goonawud"	14	. 13	56		Fair weather eart track over black soil.	I well	None	30 houses; country open; cross river at "Pitlawud," bed rocky. At 2 m. 2½ f. pass "Kurdawud," 100 houses, 8 shops. At 4 m. 3 f. pass "Timria," 40 houses, water from river. At 10 m. 4¾ f. pass "Maundun."
"RUTEAM,"	l Assistantiid, o.r.	"Moondree"	10	5	66	5	Fair cart track; soil mixed; thin jungle in parts.	4 wells and nulla .	8 shops	80 houses. At 2 m. 4\frac{1}{3} f. pass "Chayen." At 2 m. 4\frac{1}{4} f. cross "Mhye" river, sandy bed, banks steep, particularly the right bank, breadth 1 f. 133 yards, fordable in November.
	Political 4 "Mehio	"RUTLAM"	7	11	73 73	$\frac{6\frac{1}{2}}{6\frac{1}{2}}$	Fair weather road; soil black.	Numerous wells.	Abundant	Large city; encomping ground to the N. side; capital of the "Rutlam" Rajah. At 4 m. 1\frac{3}{4} f. pass "Teetree," 50 houses, 1 shop, 4 wells.



15	pt - 600	14
MINISTRY	WE IN	WHIT OF WIDIA
MINIS	III	ANDIA
1:0	(ESS)	1:1
150	77 .er	9/
	¢.s	

_											
37 cir	or De- scription	Nearest Civil Au-	Names of Places.	Sta	ges.	Dist	ances.	Road and Soil.	Water,	Supplies	Rewarks
	of Terri- tory.	thoraty.		M.	F.	М.	F.				
		ur	"Dohud" Cantonment to "Kondunpoor."	13	01/2			Good cart road; soil hard; country open.	Water from wells	2 shops	50 yards wide, crossing easy. At $6\frac{1}{2}$ m. pass "Kutwarra," 25 houses, 1 shop, 1 tank and well. At 9 m. 2 f. cross "Kallee" river, 50
	' Jan 100 a. "	at Bo awur	"Kunnas"	16	7	29	71/2	Road and soil as above	2 wells and nulla	10 shops	yards wide, crossing easy. 65 houses; good encamping ground. At 3 m. 34 f. cross "Monil" river, 160 yards wide, loose stones, ford good. At 7 m. 74 f. Ranapoor," large tillage, with abundant supplies and water.
	8	Agent	"BORREE,"	8	71/4	38	Ū,	Fair weather road; country open; soil mixed.	Abundant, from river.	10 shops	60 house: encamping ground on the W. side. Pass several small Bheel hamlets on the road.
		Political Agan at	"Baug"	14	54	53	41/2	Road as above; country undulating and cover- ed with thin jungle-	Abundant, from river and 1 well.	Large bazaar	A small town, with a small fort; encamping ground on the N. E. side, confined. At 5 f. "Borikooa," 60 houses, water from "Wagnee" river, cross "Wagnee" several times on this
	"Дн к." {	aperintendent dent of	"Kooksee"	13	ō	67	11/2	Good fair weather road; country uneven and covered with jungle.	Numerous wells	Abundant	march without difficulty, bed small stones and sand. Several insignificant Bheel villages on this march with no supplies. A considerable town (walled); encamping ground on S. side; cross "Wagnee" river thrice and "Asai" river ence, crossing easy in dry season, the wagnee of the sand the sa
	HOLKAN.	1st. A st. G. A rent	"UBICULDA"	13	214	80	33	Good cart road.; country open.	Water from "Ner- budda."	Abundant	"Waguee" river difficult in the rains; a short easy descent $6\frac{1}{2}$ miles from "Baug," cart road makes a detour to the left at the ghaut and crosses the "Wagnee" river. 250 houses, good bazaar. At 1 m. 2 f. cross "Wagnee" river, 220 vards wide, bed sand. At 4 m. 3 f. cross "Oree" river, 220 yards wide.
-	Bun "	Pol. Apent, "Mann-	"Burwaunie."	2	4	82	74	Cross "Nerbudda," good ford; fordable in November.			At 6 m. 3 f. "Deswalla, 108 houses, I shop. Considerable town; residence of "Burwaunie" Rajah.
	1		Total Miles		••	82	74	21070112061			

lxxv

		Nearest Civil Au-	Names of Stages.	Sta	iges.	Dist	ances.	Road and Soil.	Water.	Supplies.	
	erri- ry.	thority.		M.	F.	M.	P.			Eurpites.	Remarks.
0.4.,*			"Donud" Cantonment to "Pertole."	14	7	**		cart track; oil gravelly; country undul in g with patches of thin jungle.	for S months.	5 shops	40 hours; meaning round E-side; manually bound, "river, 50 yards wide, hed stony. At 6 m. 12 f. "Chunwanee," 50 huts, 2 shops, 2 wells. At 9 m. 24 f. cross 'Kallia' river, and pass "Kulla," 40 huts, 1 shop. Several other small B. villages in this stage, of no importance.
"JABB OA."		" Bhopawur."	" Јаввооа."	10	4	25	A	Road s before; thin jungle.	merous wells.		3 m. 5½ f. cross "Mode" river, dry bed, 160 yards, bed small stones, crossing easy.
		litica gen at "	"hamma."	9	3 🖁	34	61	Good at track; oil mixed, thick jungle.	River and 2 wells-	I shop, supplies seanty.	6 houses. At 1 m. cross "Annas" river, 160 yards wide, bed stony, fordable 5 days after rain. At 1 m. 4½ f. cross the "Sunarun" river. At 5 m. recross "Sunarun" river, fordable 1 day after rain, banks easy.
		1	"DUTTEHGAUM.",	-	4	45	21/2	Road as above; thick	3 wells	10 shops	152 houses. At 3 cross "Sunarun" river. 153 houses. At 3 cross "Sunarun" river. 154 houses. At 3 cross "Sunarun" river. 155 houses. At 3 cross "Sunarun" river. 156 houses. At 3 cross "Sunarun" river. 157 houses. At 3 cross "Sunarun" river. 158 houses. At 3 cross "Sunarun" river. 158 houses. At 2 f. 115 yards from "Duttehgaum, cross dry nulla.
SCINDIA.			"BHOPAWUR."	11	*			G od cart track, over black country open and cultivated; road difficult in wet	"Mbye" river and wells.	Abundant	A tree illage. ** Compour Cautonment 3 miles to N. At 4 ** Doolatt," 120 houses, 2 shops. At it is 72 f. pass Rajgurh," large village, with abundant supplies and 10 wells.
-			Total agnes			56	51	weather.			5 support and 10 wells-

IXXVI



No. 28.—ROUTE from "JHALLODE" to "RUTLAM," vid "KOOSHALGURH."

-	-									4 0 2 2 2 2 2 2 2 2 2 2 2 2 2 2 2 2 2 2
Division or De- scription of Terri-	Nearest Civil Au-	Names of Places.	Sta	ges.	Dist	ances.	Road and Suil.	Water.	Supplies.	Remarks,
tory.	thorney,		М.	F.	M.	F.			a ad barrais	ALMARAS.
Baitish	Political Agent, "Rewa Kanta"	"JHALLODE" TO	12	63			Good cart track; soil mixed; thick jungle.	3 wells and tank	2 shops, sup- plies scarce.	25 houses; encamping ground E. of village. At 2 m. 1½ f. pass "Mulkola," 60 houses, 1 well. At 3 m. 2½ f. cross river "Masin," 166 yards broad, gravelly hed, banks low. At 8 m. 1¼ f.
	Neemuch."	"Doongra."								cross "Annas" river, 2 f. broad, bed sand and loose stones.
'B. nswarra''	8	"KHOOSHALGURH."	9	0.8	21	7½	Road as above; thick jungle.	Several wells and nulla.	Abundant, 50 shops.	Large village, 400 houses. At 4 m. 5½ f. pass "Katabarree," 85 huts, cross a nulla at 4 m. 2 f. At 6 7½ f. cross "Mahole" river, 75 yards broad, sandy bed.
, B	Political Agent	" Rajpoot Surwa."		234	37	21/4	Road as above; hills and thick jungle.	3 wells	2 shops	80 houses. At 5 m. ascend an easy ghaut, hills covered with thick jungle. At 6 m. 14 f. pass "Mowrie," 10 huts, water from spring. At 9 m. 2 f. cross a large nulla. At 11 m. 42 f. pass "Bursalla," 12 huts, water scarce in hot weather.
Rote M	Political As istan Augu	ROWNE.		Đ	49	71	Road as above; jungle	6 wells	10 shops	250 houses. At 3 m. cross "Khowassic" river. At 6 4 f. pass "Tullowrie," 16 huts, water from "Mhye." At 8 m. 5 f. cross the "Mhye" river, banks high, bed sand, fordable in November.
	Poli	"RUTLAM."	15	23	65	2	Good cart track; soil mixe; courry in prts jungle.	Abundant	Abundant	A large city; encamping ground on N. side. At 2 m. 6½ f. pass "Oomer," 2 wells, 1 nulla, 1 shop At 9 m. 5½ f. pass "Lakkvo," 15 huts; country open to "Rutiam."
1	Late!	Total Miles			65	2				open to "Rutiam."

13	SE GOVERN	X
WI ISTRY O	600 B	8
SIMM	Type	MON
1 #		1 - 1
16	er ven	6
		0

13						-				_	
)	Division or De- scription	Nearest Civîl Au-	Names of Stages.	Sta	ges.	Dista	inces.	Road and Soil.	Water,	Supplies.	Remarks.
	of Terri- tory.	thority.		M.	F.	M.	F.				
	SCIN	Bhorwu	"BHOPAWUR" TO	9	24			Cart track, over mixed soil; country open and cultivated.		Scarce, 2 shops	20 huts. At 3 m. 1 f. pass "Riugnode," 300 houses, 20 shops, 50 wells. At 6 m. 2 f. pass "Bheemrode," 61 houses, 27 wells.
	"Jabbooa."	Agent "	" Boree."	15		24	3	Cart track; country hilly.	From river	10 shops	60 houses. At 2 m. 3\frac{1}{2} f. descend the "Kulmoda" ghaut, rather steep at the top, thick jungle, practicable throughout for guns and earts. At 6 m. 2\frac{3}{4} f. cross a nuila, 150 feet wide. At 9 m. 3\frac{3}{2} f. descend a short easy ghaut. Pass several Bheel hamlets ou this march.
	POOR."	Cumming, Political	"GORA"	11	4-2	35	73	Cart track, over gravelly soil; jungle in parts	From "Davud" river.	6 shops	30 houses; encamping ground close to river. At 6 m. 7\frac{1}{4} f. cross "Davud" river. At 8 m. 6\frac{1}{2} f. pass "Kosjuna," 30 houses, water from "Davud" river. At 10 m. 5\frac{1}{2} f. pass "Daygaum," 35 houses, water from river. At 11 m. 2\frac{1}{2} f. cross river to "Gora."
	"ALLEE BAFOOR"	Major Gordon Cum	" Rajpoor."		24	52	24	As above; thick jungle.	2 wells and nulla.	Abundant, 30 shops.	A large village of 475 houses; encamping ground N. E. of village. At 1 m. 6 f. cross "Davud" river, 100 yards wide, ford ensy, saudy bottom, At 4 m. 4 f. recross "Davud" river, 416 m. 6 f. pass "Khutalie." 20 houses, 8 shops. At 6 m. 2 f. cross "Hutnee" river, 122 yards wide, round loose stones and sand. At 10 m. 3\frac{3}{3} f. "Khundala," 20 houses, water from nulla. At 15 m 4\frac{3}{4} f. cross "Sookur" river, banks low, bed sandy. Pass several small collections of Bheel huts on this march.
	*	a .	"CHANDPOOR" "Deo ke Hauttee"	-		61				scanty.	20 houses; encamping ground confined. In this stage pass several scattered Bheel hamlets.
	'CHOT COD Y-	Pol tical Agent	DEG KE HAUTTEE"	10	1 4	72	Uź	As above; thick jungle.	Flentiful	3 shops, supplies scarce.	Police Tannah of "Chota Oodeypoor," 20 huts; encamping ground very confined. At 5 m. pass "B Surlee" 30 huts, 1 shop. Road passes
	Снот	. Pol ti	"CHOTA OODEYPOOR"	9	5	81	5}	As above; thick jungle.	Pentiful, from river.	Abundant	several insignificant Bheel hamlers, Small town; residence of "Chota Oodeypoor," Rajah. At 3 m. " cross "Oor" river, sandy bottom; encamping ground at "C Oodeypoor"
			Total Miles			81	5 <u>1</u>				near travellers' bungalow. Pass several insignifi- cant Bheel villages in this stage.



ROUTES IN "NIMAR."

No. 30.—From "MOHTA" GHAUT ("MEIL" GHAUT) to "BURWAUNIE."

Division or 1)e-	Nearest Civil Au-	Names of Places.	Sta	ges.	Dist	ances.	Road and Soil.	Water.	D	
of Terri-	therity.		М.	1 1 P.	М.	F.	- Total Walls	rrater,	Supplies.	Hamakka.
	Peputy Commissioner,	"Borekoond"		4			Fair weather road, over	Scarce in hot sea-	Scanty	A few huts, 2 hops cocamping ground on side; country covered with jungic—very unhealt up to January.
	Com	"Goolei"			17		Cart track, over mixed soil.		tions in a little	A few huts; encamping ground confined; coun covered with jungle.
		"SENDWAL",		23	31	1 1/2	As above	I well and "Taptee"	Scarce	A few huts, and a post of "Nimar" Police, I sh Between "Goolei" and "Sendwal" the country covered with thick and high jungle. Four furlor from "Sendwall" there is a difficult nulla to cre
	ima	"PEEPLODE"	18	0	49	13	As above	2 wells, and pulls for 10 months.	Scarce	275 houses, 2 shops encamping ground on N. siccountry covered with thin jungle.
Nrstall."	4	Keirgaum'	9	1	58	$2\frac{1}{2}$	Good cart track over mixed soil.	2 wells and river.	Scarce	100 houses, 4 shops; encamping ground go and open.
•	Deputy Commission	"KHUNDWA"	8	15	66	7	As above	Plant ful; best well near hospital.	Abundaut	800 house, numerous shops; Railway static Telegraph station, Post Office, and travellers' by galow; encamping ground open, but rocky, h mile N. of town; country open and cultivated.
	lepiity C		- 1	34			Made road as far as "Barrachegaum," thence cart track.		-	110 houses; encamping ground good; count open.
		BICKUNGAUM					Bad eart track, over mixed sodi			29 houses; encamping ground W. of villng country covered with scrub jungle.
		"MAHONEDPOOR"				61	Fair cart track, over black wil.	13 wells and i	Moderate	300 houses, supplies procurable in abundance from Kurgoond; encamping ground good; count chiefly open.

13	1										
1	Division or De- scription	Nearest Civil Au-	Names of Places.	Stag	ges.	Distances.		Road and Soil.	Water.	Supplies.	Remarks.
×	of Terri- tory.	thority.		M.	F.	М.	P.				
			Brought over			107	63				
			"Kurgoond"	9	71/2	117	61	Fair cart track, over black soil.	5 wells and river	Abundant	1,876 houses, 56 shops; encamping ground good and extensive; cross several large nullas in this march, but without difficulty.
		IF.33	"Woon"	9	34	127	2	As above	1 well and nulla .	Scarce	175 houses, 4 shops; encamping ground confined; country partly open.
		"Nimar."	"KAMKHERA"	S	5	135	7	As above	Scarce in hot sea-	None	25 huts, no shops; encamping ground confined; country covered with jungle.
	NINAR.	Commissioner	"Julwania"	10	43	146	33	Cart track, over gravelly soil.	1 well and nulla .	In small quanti- ties,	Small village on the "Agra" and "Bombay" road, 8 shops; encamping ground W. of village; tra- vellers' bungalow; country covered with thin low jungle.
		Deputy Co	" Кајроок"	7	31	153	74	Cart track, over mixed soil	Abundant, from wells and river.	Abundant	581 houses, 164 shops; country chiefly open.
		Dej	"Unjur"	10	2	164	14	As above	Abundant, from 63 wells.	Abundant	378 houses, 11 shops; country open-
			"BURWAUNIE"	10	41	174	51	Good hard cart track	Abundant, 102 wells and nulla.	Abundant	882 houses, 49 shops, the residing place of the "Burwaunie" Rajah, and an Out-post of the
			Total Miles,			174	51				"Malwa" Bheel Corps; encamping ground good-

NOTE .- The above Route was followed by the Rebel leader Tantia Topee in his flight from "Buitool" towards Berous in 1858.

No. 31.—ROUTE from "ASSEERGURH" to "MUNDLAISIR."

Division or De- cription of Terri-	Nearest Civil Au- thority,	Names of Places.	Sta	ges.	Dista	ances.	Read and Soil.	Water.		
tory.	thorny.		М.	F.	М.	F.		water.	Supplies.	Rumares
	Assi Comm "Ebun	"Boregaum."	11	41	- 1	1.00	Made road	Abundant, from	Moderate	Large village; encamping ground one mile to the N. of travellers' bungalow.
4R 31	700	"Kooladeet Aunia"		5 §	25	12	Made road for 9 m., after- wards good cart track, over gravelly soil.	6 wells and a tank	Scarce	110 houses, 2 shops; encamping ground to t S. E. side; country open.
"NIMAR"	Govern General Agent Indore	"BICKUNGAUM"	13		36					29 houses, 2 shops; encamping ground W. village; country covered with scrub jungle.
		ItEIGAUM			46	63	Cart track; black soil.	Water from river,	None	88 houses, 2 shops; country covered with junele.
-		" MOOLTAN"		24	56	14	Cart track; gravelly srell.	3 wells	Scanty	159 houses, 5 shops; country principally covere with jungle.
	24	"MUNDLAISIR" ,	13	78	70	1				
		Total Miles			70	1				



No. 32.-ROUTE from "BOORHANPOOR" to "CHARWA."

Disulsa or De- scription	Nearest	NAMES OF PLACES.	Sta	ges.	Dista	nces,	Road and Soil.	Water.	Supplies.	Renares.
of Terri- tory.	thocky.		М.	F.	M.	E				AA 25 NI CLIS INSV
		"Boornanpoor" to	W				Good cart track, over	From nulla	None	50 houses, 1 shop; country generally open, with he and there thin jungle.
5	ř.	"Sewet"		24	19	6	As above	From nulla	Scanty	94 houses, 3 shops; country covered with jungle
	Commissioner, hun wa	"TREPLONE"	13	31	33	13	As above	2 wells and a nulla.	Scaree	275 houses, 6 shops; encamping ground N. sid
"NIMAR."	Deputy Commissi	"Jammea"	7	7,	41	11	As above	Water from nulla	None	This village is descried; encamping ground goo country covered with jungle. At 2 m. 4 f. cm. Bam' river by a good ford.
	De	"('HEINPOOR"	12	01/2	53	2	Road rather stony	Water from river.	None	A descried village; encamping ground confine country covered with jungle.
		"BOOREESERAT"	8	41	61	61/4	Cart track, over gravelly	2 wells and a nulla.	Scanty	60 houses. 2 shops; encamping ground S. of villag country covered with jungle.
-		"CHARWAH"	10	0	71	63	Road good.			
		Total Miles			71	64	Harris Silver			



No. 33 .- ROUTE from "CHOPRA" ("KHANDEISH") to "MUNDLAISIR."

Division or De- scription	Nearcst Civil Au-	Names of Places.	Sta	ges.	Disto	inces.	Road and Soil.	Water.	Supplies	Remares.	
of Terri- tory.	thority.		M.	F.	М.	F.					
"Kitande sh	Collecto 'Khandei	"CHOPRA" TO "BYROO" GHAUT, about	20				Cart track, over rocky soil, much worn.	From nullas up to February.	None	Ghaut is passable for guns and carts, but the road is much cut up and out of repair; country covered with jungle; cross the "Gool" river several times, and a short stony ghaut 10 m. from "Chopra."	
		"Mahona"	13	73	33	71/4	Cart track; stony and gravelly soil.	From nulla	Scanty	93 houses, 4 shops; country covered with thick jungle; road much worn out.	
NI AR	Gorano Gorano	"Kurgoond"	9	33	43	23/4	Cart track; mixed soil.	From wells and "Koondee" river.	Plentiful	1,876 houses, 56 shops; encamping ground good; country chiefly covered with jungle; open and cultivated near "Kurgoond."	
N.	Gen ra	"MORADABAD"	9	$2\frac{1}{2}$	52	5}	Cart track; mixed soil.	I well and pulla	Scanty	46 bouses, 2 shops; country chiefly cultivated.	
	Gen	"MUNDLAISIR"	15		67	51	Cart track, over black soil.	"Nerbudda" river	Plentiful	Civil Station, now abandoned; supplies plentiful; country open.	
		Total Miles			67	54					





No. 34.—ROUTE from "NEWALLEE" GHAUT to "RAJPOOR."

Division or De-	Nearest Civil Au-	Names of Places.	Sta	ges.	Distances.		Road and Soil.	Water,	Supplies.	Remarks.
of Terri- tory.	thority.		М.	F.	м.	F.				
AUNIE."	gent, or.	"Newallee" to	12	I 3			Indifferent cart track; gravelly soil.	From nulla	None	A deserted village; country hilly and covered with thick jungle; no villages on the road.
Burwaui	e Ma npoor.	" Rajpoor"	16	02	28	21/2	As above	Wells and nulla	Abundaut	581 houses, 164 shops; the road passes through very hilly country and thick jungle, until within
. Bu	Polit " N	Total Miles			28	21/2				a few miles of "Rajpoor," when it becomes open and cultivated.

No. 35 .- ROUTE from " NEWALLEE" GHAUT to "BURWAUNIE."

Division or De- scription	Nearest Civil Au-	Names of Stages.	Stages.		Distances.		Road and Soil.	Water.	Supplies.	Remarks.
of Terri- tory.	thoraty.		M.	F.	M,	F.				
		"Newallee" to "Beni Mata"	11	5]			Indifferent cart track gravelly soil.	Water from "Beni" river.	None	No village; encamping ground on the "Beni" river; country hilly and covered with jungle, and quite described.
		"Sullawud"	7	51	19	3	As above	From "Goi" river.	"Rajpoor" and	A fortified post of the "Maiwa" Bheel Corps on the "Goi" river; supplies none; country hilly and covered with jungle.
		"Burwaunie"	15	2 1 /2	34	5 ½	As above	102 wells	Abundant	882 houses, 49 shops, residence of the "Burwau- nie" Rajah, and an Out-post of the "Malwa" Bheel Corps. The road runs through a very wild hilly country, covered with jungle, called the
		Total Miles,			34	51				"Dababowree" Pass.

No. 36 .- ROUTE from "TOORUN MULL" to "BURWAUNIE," via "BADUL."

Division	Near-ot Civil Au-	Names of Stages.	Stages.		Distances		Road and Soil.	Water.	Supplies.	Remarks.
of Terri-	thority.	- Budgail	31.	F.	М.	F.				
		"Toorun Mull" to	7	63			Difficult cattle track	From "Jurkul" river	None	Deserted village. Descend a steep and difficult ghaut; country hilly and covered with thick jungle.
2	M unpoo	" BADUL"	10	43	18	31/2	As above	"Nerbudda" ri- ver.	None	Deserted village. Road passes through very rough and difficult country, with thick jungle.
Bumarn	gent t "M	" Сооыв"	13	31	31	7	As above	Ditto.	None	Deserted village. Road runs chiefly along the hed of the "Nerbudda," is very rough, and the surrounding country very mountainous, with thick jungle.
	Political Ag	"" "ROWTEE"	10	64	42	51	Partly cart track, re- mainder for cattle	"Goi" river	From "Bur- waunie.	15 huts; encamping ground good.
	Poil	"Burwaunie"	9	$2\frac{1}{2}$	52	0	Cart track	Abundant, from wells.	Abundant.	882 house; encamping ground good and open.
	2	Total Miles	, .		52	0				



No. 37.—ROUTE from "TOORUNMULL" to "BURWAUNIE," via "KOOSBIA."

Division or De- scription	Nearest Civil Au-	Names of Places.	Stages.		es. Distances.		Road and Soil.	Water.	Supplies.	Remarks.
of Terri- tory.	thority.		M.	F.	M.	F.				
	OL",	"TOORUN MULL" TO	4	7.1.2			Impassable for camels; difficult cattle track, chiefly down the bed of a torrent.		None	6 huts. Descend a very steep ghaut from "Toorun Mull"; country mountainous, and covered with thick jungle.
AUTIE.	Political Agent at "Maunpoor"	" Tara Ghatta"	8	7	13	61	Difficult cattle track; several steep ascents and descents.		None	No village. Encamp in bed of a nulla; water abundant and good; country most rugged and mountainous, with thick jungle; camels with light loads can travel from "Sindee."
' lor aunk.		" Kooseia"	9	7	23	51	Good cattle track; passable for camels; gravelly soil.		None	A deserted village; encamping ground good and extensive; country hills and jungle-
		" BOWTER"	13	1.1	36	64	Cart track over gravelly soil; crosses "Goi" river five times.	As above	From "Bur- waunie."	15 huts. Supplies from "Burwaunie"; encamping ground good.
		"BURWAUNIE."	9	21/2	46	14	Good cart track	Abundant, from	Abundant	882 houses, 49 shops; extensive encamping groud.
		Total Miles			46	14		M.CITZ.		



No. 38 .- ROUTE from "TOORUN MULL" to "BURWAUNIE," vid "BOCRAT."

Division or De- scription	Nearest Civil Au- thority.	Names of Stages.	Stag	Stages.		nces.	s. Road and Soil.	Water.	Supplies.	Remarks
of Terri- tory.			M.	F.	M.	F.				
"BURWATKIE."	Agen at 'Asunyoor.'	"TOORUN MULL" TO "BOCRAT."	11	1 ½			Cattle track, practica- ble after clearing some of the overlanging Bamboo jungle, for lightly laden camels.		None	The site of a deserted village. No encamping ground. The descent from "Toorun Mull" it "Bornt" is steep, and is principally down the bed of a mountain torrent; country very rugger and mountainous, and covered with very thick jungle.
		"PATLEE."	12	5	23	612	Cattle track, for lightly laden camels, could be much improved.	From springs and "Goi" river.	From "Bur- waunie."	Small square Fort on "Goi" river; an Out-post of Malwa Bheel Corps.
		BURWAUNIE	16		39	63	As above; steep ghaut to descend.	Abundant, from wells-	Abundant	882 houses, 49 shops; extensive encamping ground There is a cart road from "Patice" to "Bu waunie" vid "Bowtee," distance 23 miles 1 fu
		Total Miles			39	61				long,



No. 39.—ROUTE from "JULGOOND" (in KHANDEISH) to "BOWTEE" (on the "NERBUDDA").

Division or De- scription	Nearest Civil	NAMES OF PLACES.	Sta	Stages.		inces.	Road and Soil.	Water,	Supplies.	Немликъ.
of Terri- tory.	Authority.		M.	F.	M.	F.				
(Humannip.")	Maunpoor	"Julgoond" to "By- salol" Ghaut.	12	13			A fair cattle track across the "Sath- poora" Range, pass- able for lightly laden camels; very thick jungle.		None	Encamping ground (without name) is 1 m. 2 f. N. of the ghaut; very thick Bamboo jungle on the ghaut.
THURKA	gent	"Patlee."	11	5	23	63	Good cattle track, practicable for camcis.	From "Goi" river and springs	From "Burwaunie."	A small square fort—an out-post of the "Malwa" Bheel Corps; supplies procurable from "Burwauue," to which there is a cattle track direct across the hills, inpassable for camels; cart road runs round by "Bowtee."
	Political	"BOWTEE."	13	74	37	51	Cart track, over gra- velly soil.	As above	As above	15 houses; road crosses the "Goi" river several times without difficulty; encamping ground open and extensive.
		Total Miles		1 -1	37	51				and extensive.



No. 40 -ROUTE from "AUGUR" to "MEHIDPOOR" via "PEEPLONE."

-			-	-	_	_				
Division or De- scription	Nearest Civil Au-	Names of Places.	Sta	iges.	s. Distances.		Road and Soil.	Water.	Supplies.	Remarks.
of Terri- tory.	thority.		М.	F.	м.	F.				
SCINDIA	er.	"Augur" to "PEEP- LONE."	10	54			Cart tract over mixed soil.	From 13 wells	5 shops	400 houses; encamping ground S. W. of village. At 5 m. "Deollee," 16 houses, 3 wells 2 f. to the right of road. At 6 m. 1\frac{3}{4} f. "Surpall," 75 houses, no shops, 7 wells and a nulla. At 7 m. 3\frac{3}{4} f. "Mulloopoora," 25 houses, 6 wells, and nulla.
Holkár.	Political Agent at "Augur,"	"Pudmarhorie."	9	11/2	19	63	Black soil; road as above.	From 9 wells	2 shops	75 houses; encamping ground N. of village. At 3 m. f. cross "Chota Kalee Sind" river, 1,577 yards wide, bed rocky, banks high, fordable in October, no boat. At 5 m. 3 f. "Koondeekhair," 25 houses, 3 shops, and 2 wells. At 7 m. 1 f. "Panoria," 20 houses, and 2 wells.
		4 Mehidpoor' Canton- ment.	9	6	29	454	Black soil; cart track	From "Seepra" river and 39 wells.		2,543 houses; encamping ground W. of town. At 1 m. 7 f. "Nagpoora," 50 houses, and 6 wells. At 2 m. 6½ f. "Mhowkhairee," 20 houses, 1 dhurumsalla. and 2 wells. At 3 m. 7½ f. "Goradia," 80 houses, 1 shop, and 2 wells. At 5 m. 6½ f. "Beejnath," 35 houses, and 3 wells. At 6 m. 2½ f. "Jurkharee," 6 huts, water from springs. At 8 a. 2 cross "Bhowsing Bhendia" nulla. 35 yards wide, water all the year, bed stony, and banks easy.
		Total Miles)	29	43				soully and dimens can.



No. 41.—ROUTE from "OOJEIN" to "SOJAWULPOOR," via "TAJPOOR," "KAYAITHA" and "MUKSI."

Division or De- seription of Terri-	Nearest Conil Au-	Names of Places.	Sta	ges.	ges. Distance.		Road and Soil,	Water.	Supplies.	
tory.	thecity.		M.	F.	M.	F.			e-aril freezer	Remark.
	Agent at "Indore."	"COMEN" TO "TAJ-		31/2			Soil mixed; country open and undulating; road, a good cart track.	101 wells and	Abundant, 7 shops and ba- zaar.	500 houses; encamping ground to the W. of village. At 1 m. 7 f. cross "Peelia" nulla, high banks, bed muddy, 40 feet wide. At 3 m. 63 f. well and tank of "Oondasa." At 5 m. 54 f. cross a nulla, bed gravelly, 22 yards wide.
Scindi. "Marw		"Muesi."		0	24		Soil black; country open and undulating; road, a good cart track.	28 wells and 1 tank.	bazaar.`	bungalow. At 4 m. ½ f. "Punth Moondla," 50 houses, and 1 tank. At 4 m. 7 f. "Soomrakhera," 34 houses, and 4 wells. At 7 m. 4½ f. cross "Chota Kallee Sind" river, high banks, bed sandy, 81 yards wide, fordable 3 days after heavy rain; on the right bank is "Kayaitha," 750 houses, 20 shops and 17 wells. At 10 m. 5 f. cross "Teelur" river, high banks, bed sandy, 64 yards wide, fordable 2 days after heavy rain. At 13 m. 5½ f. "Doodlee," 40 houses, 12 wells, and 1 tank.
SCIN	Governor General's	" Baircha,"	12	14	36	54	Cart track; soil black; county open and guardly unlating; thin low juugl 5.	38 wells, 2 tanks	2 shops, scanty-	125 houses; encamping ground to the S. of village. At 1 m. 1 f. a low range of hills, ascent easy. At 3 m. 4½ f. an easy descent, thin low jungle. At 4 m. 5 f. "Seerolia," 85 houses, 3 shops and 2 tanks. At 5 m. 6½ f. cross a nulla, high banks, bed muddy and gravelly, 17 yards wide. At 7 m. 1½ f. "Samgee," 51 houses, 1 shop, 1 well, 1 tank, and river "Lukoonda." At 7 m. 3 f. cross "Lukoonda" river, high banks, 80 yards wide, fordable 2 days after heavy rain. At 9 m. 2½ f. "Rulkee," 25 houses, 9 wells and 3 tanks. At 10 m. 6 f. descend a low range of hills, with thin low jungle.

		"Soondersee"	7	6	44	31/4	Cart track; soil black; country open and generally undulating; thin low jungle.	and river " Ka-	Abundant, 12 shops and small bazaar	548 houses, encamping ground to the N. E. of village. At 4 m. ½ f. cross a nulla, hed muddy and rocky, 36 yards wide, and "Daidla" 75 houses, 13 wells, and 3 tanks. At 7 m. 3 f. cross "Kalee Sind" river, high banks, bed sandy, 133 yards wide, fordable in October, no boat.
A. "MALWA."	Agent at " Schore."	"Снота Роске."	8	41	52	73	Ditto	Abundant, 3 wells and tanks.	3 shops, scanty.	249 houses; encamping ground to the W. At $2m \cdot 7\frac{1}{2}f$. "Sukhairee," 75 houses, 2 wells, and a nulla about $1\frac{1}{2}f$ to the left. At $3m \cdot 4\frac{1}{2}f$ eross a nulla, with high banks, bed gravelly. At $4m \cdot 5\frac{1}{2}f$. "Mukoree," 75 houses, 1 shop, 23 wells, and 5 tanks. At $4m \cdot 6f$ cross a dry nulla, bed gravelly. At $6m \cdot 1f$. "Sukraee," 25 houses, 5 wells, and 2 tanks.
&cindia.	Politica.	"Soojawulpoor."	12	24	65	2	Soil black; country open; here and there thin low jungle; road as above.	wells and river		2,900 houses; encamping ground to the S. of town. At 2 m. "Newallia," 85 houses, 1 well, 6 tanks, and a nulla at 1½ f. to the right. At 3 m. 5½ f. "Rancebarode," 100 houses, 4 shops, 2 wells, 2 tanks, and a nulla. At 6 m. ½ f. "Poollain," 60 houses, 1 shop, 1 well, 2 tanks, nulla and springs. At 10 m. 5½ f. cross "Newaj" river, high banks, bed sandy, 83 yards wide, fordable in October, no boat. At 12 m. ½ f. cross "Jumdur" river, high banks, bed sandy, 51 yards wide, fordable 2 days after heavy rain.
		Total Miles			65	2				
						M				

-	7	
	7	
3 (
10	78	
-	- 6	
L.	9,1	•
-	-	

Scription Civil Au- of Terri- thority.			NAMES OF PLACES.	Stag	e8.	Dieta	10004	Road and Soil.	Water.	Supplies.	Remares.
	of Terri- tory	thority.		M.	F.	М.	F.				
	Scindla "Mitwi	Agent at "Thopawur"	"BHOPAWUR" to "JOLANAH."	13		25	2	Soil black; cart track. From 8th mile over hard ground. Road for 3 miles over hard soil; country undulating between	8 wells and the "Kotaysurree"	50 shops	100 houses; encamping ground N. of village. At 2 m. 5½ f. cross "Mhye" river, paved, fordable a few hours after heavy rain. At 3 m. 2½ f. "Sirdarpoor," 25 houses. At 5 m. 7 f. "Posoudah," 8 houses. At 7 m. 4½ f. "Bolah," 100 houses, 3 shops, and water from "Mhye" river. At 9 m. 6 f. "Roopakhera," 10 Bheel huts. 400 houses; encamping ground N. of village, near a well. At 3 m. 2½ f. "Bodia," 20 houses. At 4 m. 6 f. cross "Ramkoola" river, good ford. At
	Seria Scin	Political	"Burmawul",	14	54	39	7,4	" Joianali" and " Bodia."	6 wells and a	20 shops	4 m. 6\(\frac{3}{4}\)f. "Goodee," 30 houses, no boat, fordable 2 hours after heavy rain. At 6 m. 6\(\frac{1}{4}\)f. "Labria," 90 houses, 6 shops, and 4 wells. At 10 m. 6 f. "Sarotee," 20 houses. At 13 m. cross "Kotaysurree" river, bed sandy, banks low, 100 yards wide, fordable a day or so after heavy rain. 450 houses; encamping ground N.W. of village. At 1 m. 3\(\frac{1}{2}\)f. "Napowlee," 11 huts. At 2 m. 5\(\frac{3}{4}\)f. "Dhereekhera," 150 houses, 7 shops, and 2 wells. At 5 m. 5 f. cross "Wagheree" river, bed sandy, right bank steep, good crossing, no boat, fordable 4
	"RUTLAN." "MALWL	Political Agent at "Augue."	"ROTLAM"		134	55	-1	Good cart track; country open; soil black.	Several wells and a large tank.	Supplies abundant.	days after heavy rain. At 9 m. ½ f. "Sundlah," 60 houses, 2 shops, and 3 wells. At 10 m. 7½ f. "Trlgurra," 130 houses, 16 shops, and 4 wells. A large city, the residence of the "Rutlam" Raja; encamping ground N. of "Rutlam." At 5 f. cross "Ruttagharee" river, bed sandy, banks low, 40 yards wide, fordable I day after heavy rain. At 6 m. 6½ f. "Barodia," 125 houses, 15 shops, and water from "Oondwa" nulla. At 7 m. ½ f. cross a large nulla, bed sandy, banks very low, 200 feet wide, fordable I day after heavy rain. At 9 m. 6½ f. cross another nulla, bed rocky, banks very low, 50 yards wide, fordable I day after heavy rain. At 10 m. 7 f. "Mangrole," 128 houses, 1 shop, water from a nulla. At 13 m.
			Total Miles			55	1				34 f. "Karroondee," 52 houses, 1 shop, and water from a nulla.

xcii

No 43.—ROUTE from "DHAR" to "BURNUGGUR."

Division or De- scription of Torri- thority.		Names of Places.	Stag	Stages		inces.	I oad and Soil	Water.	Supplies,	Remarks.
tory.	thority.		М.	F.	М.	F.			paphnes	ALDELA A D. D.
"DHAR	Superintendent of "Dhar	"DHAR" TO "KHAI-	11	1 ½	6 ¢		Good cart track; soil black, country open.	2 wells	4 shops sup- plies moderate.	120 houses; encamping ground good and extensive. N. E. of village. At 2 m. 7 f. "Tornood," 30 houses, and 2 wells. At 5 m. 2 f. "Oomria," 70 houses, 1 well. At 8 m. "Bherota Khoord," 28 houses, 2 shops, 1 well and a tank.
"MIWA	General's gent	" Ребріоо."		44	21	5(1	As above	2 wells	10 shops, sup- plies abundant.	200 houses; encamping ground N. E. of village. At 3 m. 2½ f. "Seloda," 80 houses, 3 shops, 1 well. At 4 m. 7½ f. "Nagora," 75 houses, 1 shop, and 4 wells. At 6 m. "Nowgama," 25 houses, 1 shop, and 1 well.
Sundan "	Governor Ger	"Burnuggur."	11	3%	32	7 1/9	Good cart track; soil	"Chambla" river and several wells,	Abundant	A considerable town, of about 8,000 houses; encamping ground open and extensive, N. of town. At 5 m. 3 f. "Bungreair," 100 houses, 2 shops, and I well. At 7 m. 7 f. "Jallodia," 20 houses, 1 tank. At 9 m. 6\frac{1}{4} f. cross "Chambla" river, 130 yards wide, banks high, bed sandy,
		Total Miles		.03	32	71	1754			fordable a day or so after heavy rain.

No. 44.—ROUTE from "MHOW" CANTONMENT to "BHOPAWUR."

0	1		
(1		
L)]	L	4

Division or De- scription Civil Au- of Terri- thority.		Civil Au-	Names of Places.	Stag	ges.	Dista	nces.	Road and Soil	Water.	Supplies.	Remarks.
	of Terri- tory.	thority.		M.	F.	М.	F.				
SCINDIA.		Governor General's Agent at "Indose.	CANTONMENT CHURCH TO "SAGORE."	11	1 2			For 5 miles road hard and gravelly.	7 wells	Abundant	600 houses; encamping ground W. of village. At 6½ % cross the "Gumbher" river, bed gravelly, banks low, fordable 1 day after heavy rain. At 5 m. 2 f. "Bhurdulla," 29 houses, 1 shop, and water from nulla. At 8 m. "Khundwah." 80 houses, 2 shops, 1 well, and tank; cross a low range of hills between "Bhurdulla," and "Khundwah."
S. u.N		"DERTHAN."	\$	5½	19	7	Cart track, over black soil; country open and cultivated.	1 nuila	Abundant	641 houses; good encamping ground to the W. At 3 m. 6½ f. "Achanah," 45 houses, 2 shops, 1 well, and river "Chumbul." At 3 m. 7 f. cross "Chumbul" river, banks high, bed sandy, fordable 2 days after heavy rain, no boat. At 4 m. ½ f. "Moonanah," 30 houses, 1 shop, and "Chumbul" river. At 5 m. 6 f. "Mangrole," 50 houses, 1 shop, water from nulla and springs.	
	"DEAR."	Su enn en le it o "DHAR,"	"DHAR."	11	51/2		1000	mixed soil; country partly cultivated.	tanks and wells.	a large bazaar-	6,000 houses; good encamping ground. At 4 m. 3\frac{3}{4} f. "Baee Khaira," 31 houses, 2 shops, and 2 wells. At 5 m. 5\frac{1}{4} f. "Kullumkhairee," 40 houses, 1 shop, and 3 wells. At 6 m. 1\frac{3}{4} f. "Outursie," 18 houses, water from "Wagheree" river, and cross a nulla, 80 feet wide, right banks steep, bed sandy.
	Servera.	A if at	"Amjheera."	13	5	45	12	Cart track; country undulating and occa- sionally rocky.		Abundant, from numerous shops	
		Poli	"Bhopawur."	9	3	54	41/2	Tolerably good cart track, over mixed soil; country open and cultivated.	"Mhye" river	Supplies abundant, from 50 shops.	500 houses; encamping ground good. At 4 m. "Mendah," 75 houses, I shop, 3 wells, and "Mhye" river. At 8 m. 7½ f. "Putlowdia." 125 houses, water from "Mhye" river. At 9 m. 1¼ f. cross "Mhye" river, bed sandy, banks low, crossing good, fordable 12 hours after heavy rain-
		- 1	Total Miles			54	41/2				crossing good, fordable 12 nours after neavy rain-

XCIV



No. 45.—ROUTE from "BHOPAWUR" to "BURNUGGUR."

Division or De- scription	Nearest Civil An-	Names of Places.	Sta	ges.	Dista	nces.	Road and Soil.	Water	Supplies.	Remarks.
of Terri- tory	thority.		М.	F.	M .	F.				With a second or control of the second of
Scinding.	Governo General's Agent at "Indore",	"BHOPAWUR" TO	13	52			Cart track, soil mixed	6 wells	Abundant, from 25 shops.	500 house; memping round 8. of till to me Gunon K. of the banks very low, bed sandy, good crossing, fordsle 1 day after heavy rain, no boat. At 5½ f. "Putlowdia," 125 houses. At 3 m. 3 f. "Foolgowdee," 50 houses. At 4 m. 7½ f. "Chichoria," 30 houses. At 9 m. 5 f. "Duntolee," 25 houses. At 11 m. 3½ f. "Bamunkheree," 30 houses.
R JA OF Dain."	Superintendent	"Kaunnun"	14	1]	27	71	Good cart track; soil black; country oper and cultivated.	"Gangec" river	30 shops	255 houses; encamping ground N. E. of village, on the Burnuggur" road. At 2 m. 6 f. "Killayree," 100 houses, 4 shops, and 5 wells. At 7 m. "Mottee Kurode," 300 houses, 15 shops, and 2 wells. At 9 m. 7½ f. "Duttay Garra," 45 houses. At 12 m. 6 f. "Khundee Garra," 50 houses, 2 shops, and cross "Gangee" river close to "Kannwun," bed sandy, banks low, 30 yards wide, good crossing, fordable a day after heavy rain,
Seredia. Marwa."	Gove nor General's A ent at				43		before.	s "Chambla" rive and several wells	r Abundant, fron . numerous shops	About 8,000 houses; encamping ground good open and extensive, N. of town. At 2 m. Ruttodee, 12 houses. At 5 m. ½ f. "Ruttoria, 60 houses, 3 shops, and 3 wells. At 8 m. ½ f. "Baloda," 150 houses, 7 shops, and 2 wells. At 11 m. 3½ f. "Amlah," 200 houses, 10 shops, and wells.
	1	Total Miles	.	1	43	0	1/2			



No. 46 .- ROUTE from "INDORE" to "DEYPALPOOR."

Division or De- scription	Nearest Civil Au-	Names of Places.	Stages. Distances.		ances.	Road and Soil.	Water.	Supplies.	Remarcs.	
of Terri- tory.	thority.		M.	F.	М.	F.				
HOLKAR, "MARWA."	Gorernor General's Agent at "Indore."	"Indore" Residence to "Hattode."	11	5 🖥			Good made road to the end of city, thence a cart track over black soil; country fertile and open		Abundant, 15 shops.	500 houses; good and extensive encamping ground. At 1 m. 6 f. cross "Khan" river, bridged, thence the road passes through the town of "Indore" and crosses "Pillia" nulla close to it. At 5 m. 1 f. "Bagerda," 25 houses, and 2 wells. At 6 m. 6 ½ f. "Burra Bagerda," 50 houses, I shop, and 3 wells. At 8 m. 5 ¾ f. "Bodania," 30 houses, and 3 wells.
		"DEYPALPOOR."			24		As above	Several wells and I large tank.	Abundaut, 56 shops.	793 houses; good encamping ground N. of village. At 2 m. 1½ f. "Toolkurradia," 30 houses, and "Gumbheer" river. At 3 m. 1½ f. "Beeja," 24 houses, and "Gumbheer" river; "Gumbheer" river is fordable a day or so after rain. At 6 m. 3 f. "Agra," 40 houses, 1 shop, and 2 wells. At 9 m. 2 f. "Moorkhaira," 80 houses, 3 shops, and 3 wells.
	25 18	Carried over			24	53				



No. 47.-ROUTE from "RUTLAM" to "MEHIDPOOR," via "KACHRODE."

Division or De- scription	Nearest Civil Au-	Names of Places.	Stag	es. Distance.		nce.	Road and Soil.	Water.	Supplies.	Remarks.	
of Terri- tory.	thority.	A STATE OF	М.	F.	М.	F.					
Schndia "Malwa"	Political Agent at "Augur."	"RUTLAM" TO "MUL- WASSA."	7	6			Cart track, over black soil; country open for 5 or 6 miles, after- wards thin serub jun- gle.		8 shops	108 houses; encamping ground S. of village. At 4 m. \(\frac{1}{n} \) f. "Bajinkheree," 32 houses, 2 wells. At 4 m. 6 f. "Chota Jhudwassa," 60 houses, 5 wells, 1 shop. At 6 m. 1 f. "Burra Jhudwassa," 80 houses, 10 wells, 4 shops. At 7 m. \(\frac{1}{n} \) f. cross "Khoodail" river, 35 yards wide, bed muddy, banks difficult for carts, fordable 1 day after heavy rain.	
		"KACHRODE."	9	25	17	03	Cart track; mixed soil.	From tanks and wells.	65 shops	400 houses; encamping ground E. of village. At 2 m. 7 f. "Kunwassa," 90 houses, 7 wells, 6 shops; cross several difficult nullas in this stage. At 5 m-1 f. "Bhoowassa," 40 houses, 1 well, 1 tank, 2 shops.	
		"BUNBUNA"	12	0;	29	I	Cart track; mixed soil.	From 10 wells and nulla.	6 shops	180 house; good cneamping ground S. of village. At 3 m. 4½ f. pass "Goodawun," 52 houses, 1 shop, 21 wells. At 5 m. 2 f. "Oomurna," 30 houses, 4 wells, 1 tauk, and a nulla. At 6 m. 1 f. "Oomurnee," 40 houses, 4 wells. At 7 m. 5 f. cross "Chumbul" river, 130 yards wide, bed heavy and rocky, banks difficult, fordable 5 days after heavy rain. At 8 m. 7 f. "Paldia," 75 houses. 10 wells. 1 tank, 1 nulla, 6 shops.	
Holkar.		" MEHIDPOOR." Total Miles			41		Cart track; black soil		s, 195 shops, sup - plies plentiful		



No. 48 .- ROUTE from "KACHROD" to "OOJEIN," vid "OONEIL."

Divi- or Do- scription	Nearest Civil Au-	Names of Places.	Stages. Distances.			ances.	Road and Soil.	Water	Supplies.	Remarks.
of Terri- tory.	thority.		м.	F.	М.	F.				
WA."	ur.?	"Kachrod" to "Perfloda."	10	5			Cart track; black soil.	From 2 wells and "Chumbul" ri- ver.	6 shops	150 houses; cucamping ground E. of village At 4 m. 74 f. cross "Bagrie" river, 15 yards wide, bed sandy, banks easy, fordable 4 hours after heavy rain. At 5 m. 64 f. "Bheekunpoora," 86 houses, 10 wells, 3 shops. At 8 m. 1 f. "Julwall," 25 houses, 1 well, 1 shop. At 9 m. 3 f. cross "Ghumbul" river, 260 yards wide, bed heavy, and fordable 8 days after heavy rain.
MALWA."	at '' Angur''	"OONEIL."	8	61	19	31	Cart track; mixed soil.	From 11 wells and tank.	20 shops, with bazaar.	260 houses; encamping ground W. of village. At 3 m 1 f. "Nagjeree," 34 houses, 10 wells. At 8 m. 5 f. cross a nulla, difficult for carts
T.A.	Political Agen	"Roee"	7	33	26	74	Ditto	From 5 wells and 2 tanks.	6 shops	114 houses; a weekly bazaar; encamping ground E. of village. At 4 m. 3 f. cross "Grunbheer" river, 60 yards wide, bed saudy, difficult for carts, fordable 4 days after heavy rain. At 4 m. 4 f. "Goodah." 30 houses, 1 shop, water from "Gumbheer" river; several slight ascents and descents in this stage.
		"Oojein City"	9	5	36	43	Ditto	From "Seepra" river and wells.	Plentiful	A large city. At 8 m. 4 f. "Goonssa," 35 houses, 2 shops. At 9 m. 3 f. cross "Seepra" river, 200 yards wide, bed sandy, banks casy, fordable
		Total Miles			36	43				4 days after heavy rain.

No. 49.—ROUTE from "BURNUGGUR" to "OOJEIN."

Division or De-	Nearest Civil Au-	Names of Places.	Stages.		Distances.		Road and Soil.	Water.	Supplies-	Renabas.	
of Terri- tory.	thority		M.	F.	М.	F.					
170	Govran Gneral Agenta	"Burnuggur" to	11	64			Cart track, over mixed soil.	From 5 wells and nuilas.	10 shops and a weekly bazaar.	112 houses. At 5 f. cross "Chambla" river, banks high, bed sandy, fordable a day or two after heavy rain. At 2 m. 3½ f. "Jallaria." 25 houses, 4 wells, 1 shop. At 5 m. "Ootwass," 40 houses, 2 wells, 1 nulla. At 10 m. 6 f. cross "Chumbul" river.	
Scr. DIA. "MALW	Political Agen a 'Augur,"	"Oojein" City	15		26	6 }	As above	Abundant	Abundant	100 yards wide, bed rocky and stony, banks easy fordable 2 days after heavy rain.	
		Total Miles			26	61				heavy rain. At 7 m. 34 f. "Nulwa," 70 house: 1 well. 1 nulla. At 9 m. 5 f. "Chundoo Khairee, 71 houses, 2 wells, 2 shops. At 14 7 f. cros "Seepra" river, low hanks, bed sandy, 125 yard wide, fordable 4 or 5 days after heavy rain.	



No: 50.—ROUTE from "RAJODE" to "BURNUGGUR."

Division or De- scription	Nearest Civil Au-	Names of Places.	Stages.		Distances.		Road and Soil.	Water.	Supplies.	Remarks.
of Terri- tory.	thority.		M.	F.	М.	P.				
"Внап.	Pottical Superinten- dent at	"RAJODE" TO "BUD-	12	43			Cart track; soil mixed; country undulating and covered with low jungle.	wells and several	Abundant, from 60 shops	825 houses; encamping ground N. E. of village near a tank. At 4 m. 5 f. "Delchee," 15 huts, and cross a small nulla. At 9 m. cross "Wagheeree" river, bed sandy, 100 yards wide, banks very low, fordable a day or so after heavy rain.
Ser da. "Malwa."	So e n r ken rel ken C	"Burnuggur." Total Miles,		31	22	01/4	Good cart track, over black soil: country open and cultivated.			A considerable town; good and extensive encamping ground N. E. of town, near "Chambla" river. At 4 m. 1 "Pachukwass," 30 houses, and 1 well.



No. 51.—ROUTE from "ASHTA" to "BURNUGGUR," via "MAITWARRA" "SONKUTCH," "BHOWRASA," "DEWASS," and "SAMEER."

0	

Division or De- scription of Terri-	Nearcst Civil Au- thority,	NAMES OF PLACES.	Stag	zes.	Dista	ances.	Road and Soil.	Water.	Supplies.	Remarks.	
tory.	chority.		М.	F.	M.	F.	•			AVEAU A PAGE	
"DHOPAL."	Political Agent at	"Aseta" 10 "Mait-	īō	51		A B	Soil mixed; country and co-vered with low jungle.	river, and a	2 shops, supplies from "Jawer"	sandy, 57 yards broad, fordable 4 days after her rain. At 2 m. f. Chachersee," 40 hou and river "Parbuttee." At 2 m. 2½ f. cros nulla, with steep banks, bed muddy, 20 yards bro At 6 m. 5½ f. cross a low range of hills, easenf, low jungle. At 9 m. 3½ f. "Jheelail 35 houses, 1 shop, 1 tank and "Doodee" ri ½ f. to the right. At 10 m. 1½ f. cross nulla, bed rocky and gravelly, 28 yards water for 6 months. At 10 f. "Bhav	
SCINDIA. MALWA	Covernar Gen ral's Agent a ''Indo e.'	" Sonkutch."	9	6	25	34	Soil mixed; country hilly and jungly; cart track	Abundant, from numerous wells, and river "Kalee Sind."	ov snops and	water for 6 months. At 10 = 6\frac{1}{4}, "Bhawoo Kheree," 30 houses, 2 wells, 2 tanks, and "Doo dee" river. At 11 m. 2\frac{1}{2} f. cross "Doodee" river, bed gravelly, 26 yards wide. At 15 m 4\frac{1}{4} f. cross "Newuj" river, steep banks, bed rocky and muddy, 33 yards wide, water all the year fordable 2 days after heavy rain. 500 houses; encamping ground to the E. of town At 2 m. 1\frac{1}{4} f. "Saimlee Baree," 25 houses, 1 tank and a nulla. At 3 m. 1\frac{1}{4} f. pass a low range of hills, thick jungle. At 4 m. 5\frac{1}{2} f. "Dowlurgon"	
	9	Carried over			25	314				or "Goblee," 60 honsas, no shops, 6 wells and nulla. At 5 m. 4 f. cross a nulla, high banks, ber muddy, 25 yards wide,dry soon after heavy rain. A 6 m. "Aggaira," 60 houses, 2 shops, 4 wells, an a nulla. At 6 m. 4 f. cross a nulla, bed muddy water always in it, 23 yards wide. At 6 m. 6 f. "Peelwanee," 3 huts and a nulla. At 8 m. "Sonkutchee," 8 huts and a nulla, 2 f. to the right.	

c.

CT	0	
DL	SI	-

cii

Digision profic-	Nearest Civil An-	Names of Stages.	Stag	ges.	Dista	ances,	Road and Soil.	Water.	Supplies.	REMARKS.
on of flori-	thority.		M.	F.	M.	P.				
		Brought over			25	34				
Soindia.	a"Inore"	"Bnowrasa"	9	31	34	61/2	Soil mixed; country hilly and jungly; road, good cart track		Abundant, from 75 shops and bazaar	925 houses, and 1 Gurree; encamping ground to the E. and W. of the town. At 1½ f. cross "Kalee Sind" river. high banks, bed sandy and rocky, 133 yards wide, no boat, fordable in October. At 3 m. 7½ f. "Faora." 30 houses, 15 wells, 1 tank and springs. At 5 m. 2 f. cross "Lodared" river, steep banks, bed sandy, 158 yards wide, no boat, fordable a day or so after heavy rain.
" DEWASS	Go en o General's Age	"DEWASS."	9	6 3	-14	5	Soil mixed; country partially open; road, a good cart track.		Abundant	A large town with a travellers' bungalow; encamping ground good. At 2 m. 5½ f. "Jamgode," 150 houses, 2 shops, 2 tanks and 40 wells, about 2 f. to the left. At 5 m. ½ f. "Khutumba," 58 houses, 2 shops, and 13 wells.
Но кав. "Магта"	Governo	"Mukora."	8	24	52	7 4	Cart track, over black soil; country open and cultivated.		i shop, scanty from neighbour- ing villages.	45 houses; encamping ground E. of village. At $4m \cdot 2\frac{1}{2}f$. "Chungna." 82 houses, I shop, 2 wells, and a nulla. At $8m \cdot 1\frac{1}{4}f$ cross "Seepra" river, 160 yards wide, bed sandy, banks easy, water all the year, no boat, fordable 3 days after heavy rain.
2	e c	"Sameer"	7	13	60	03	Road and soil as above.	Abundant, from "Kam" river and numerous wells.	ahops.	400 houses; good encamping ground N. E. of village. At 5 m. 6% f. cross "Kaun" river, 60 yards wide, bed rocky, banks easy, water all the year, no boat, fordable 3 days after heavy rain
SCINDIA.	Political Agen	"Гиттеневар"	10	33	70	45	Cart track, over mixed soil; country open.	Abundant, from nulla and 4 wells		280 houses; good encamping ground W. of village. At 3 m · 3 f. "Puncholla," 60 houses, 2 wells. At 3 m · 7½ f. "Malla Kheree," 35 houses, and 4 wells. At 5 m · 7 f. "Balria," 25 houses, and 3 wells.

SCINEIA. "MALTA.

"Dungwarra"	9	7 3	80	4	Cart track, over black soil; country cultiva- ted, and partly jungle.	wells.	4 shops
"Burnuggur"	10	3 3 4	90	72	Cnrt track, over mixed soil; country cultiva- ted.		
Total Miles			90	73			
The second of the second							

150 houses; encamping ground N. of village. At 1m.7½ f. "Hamer Khairee," 85 houses, 3 shops, and 8 wells. At 2 m. 6½ f. "Tokwass," 50 houses, 1 shop, 5 wells, and a nulla. At 4 m. 5 f. eross "Gumbheer" river, bed sandy, banks high, 130 yards wide, no hoat, fordable 4 days after heavy rain. At 5 m. 4½ f. "Ghurotta," 250 houses, 8 shops, and 8 wells.

7,090 houses; good encamping ground N. of town. At 2\frac{1}{3}f. cross "Chumbul river, 100 yards wide, bed rocky and sandy, banks easy, no boat, fordable several days after heavy rain. At 1 ... 7\frac{1}{2}f. "Nawulpoor, 40 houses, and 4 wells. At 5 m. 2\frac{1}{3}f. "Ootwass," 60 houses, 1 shop, and 4 wells. At 9 m. 7\frac{1}{3}f. cross "Chambla" river, 135 yards wide, bed sandy, banks easy, fordable 4 days after heavy rain.

cill



No. 52 .-- ROUTE from "RAGOOGURH" to "OOJEIN," via "DEWASS."



The same		A Company of the Comp									
Division or De- scription	Nearest Civil Au-	Names of Places.	Stag	ges.	Dista	Road and Soil.	Water.	Supplies.	Remarks.		
ef Terri- tory.	thority.		M.	F.	М.	F.					
RAJ OF "DEWAS"	gent at "Indore,"	" Ragoogurh" то	11	63	4.		Black soil; country open; road, a good can track.	Abundant, from 46 wells and 2 tanks.	Moderate	410 houses; encamping ground to the W. of village. At 5 m. \(\frac{1}{3}\) f. cross a high range of hills by an easy ghaut, thick low jungle. At 7 m. \(\frac{1}{3}\) f. "Puttaree," 192 houses, 12 shops, water from "Roodurwuntee" river and wells. At 7 m. \(\frac{2}{3}\) f. cross "Roodurwuntee" river, bed muddy, and banks easy, water for 7 months, 24 vards wide, fordable 12 hours after heavy rain. At 8 m. 1 f. "Manpoor," 7 huts, water from 2 wells and tanks.	
RAJ	Covernor G neral a Ago	"Dewass"	11	1	22	7*	Cart track; soil mixed.	Abundant, from numerous wells and a tank.	Abundant	A large town, and travellers' bungalow; encamping ground near travellers' bungalow. At 3 m. 1½ f. "Napakneree," 20 huts and 2 wells. At 4 m. cross "Lodaree" river, 20 yards wide, bed gravelly and muddy, banks easy, fordable 8 hours after heavy rain. At 6 m. 7 f. "Kettakheree," 20 houses, 12 wells. At 8 m. 1½ f. "Rajuda," 175 houses, 3 wells.	
" MA WA.		Norwul.'	12	2	35	2	Cart track, over black soil: country culti- vated.	2 wells and 1 tank	3 shops, limited	. 200 houses; encamping ground to the S. W. of till S. At 5 m. \(\frac{3}{4}\) f. "Seegooda," 66 houses, 7 shops, water from nulla and springs. At 0 = 4\frac{1}{4}\) f. "Bangur," 50 houses, about 3 f. to the right, 1 shop, 1 well, and nulla. At 9 m. 2\frac{1}{4}\) f. "Palkhunda," 60 houses, 3 shops, 2 wells and a tank.	
SCINDIA	Politica Agent at	"ODJEIN" ("DEWASS."	11	4	46	6	Ditto	Abundant	Abundant	"Duttana," 65 houses, 2 shops, 4 wells, and a nulla. At 4 m. 1 f. "Muttana," 95 houses, 5 shops, 2 wells, and nulla. At 5 m. 8 f. "Chun-	
		Total Miles			46	6				desrah," 28 houses, 2 wells, and a tank.	



No. 53.-ROUTE from "SHAJAPOOR" to "OOJEIN," vid "TURRANA."

Division or De- scription	Nearest Civil Au- thority.	NAMES OF PLACES.	Sta	ges.	Distances.		Road and Soil.	Water. Su	Supplies.	Remarks.
of Terri- tory.	thority.		M.	F.	М.	F.				The state of the s
Hor gar.	Augur.	"SHAJAPOOR" TO "DULLODREE."	10	5	- Charleman process of Victoria		"Agra" and "Bombay" as far sa "Nynawud," and thence cart track.	100	4 shops	and 17 wells. At 5 m. 5\frac{1}{4} f. "Lukoonda" river,
	Аден я "			01				10B-	Ashons	fordable in October. At 6 m. 7 f. "Bunjaree," 32 houses, and 6 wells. At 8 m. 4 f. "Gougee" river, 20 yards wide, bed stony, fordable 3 hours after heavy rain. 100 houses; encamping ground E. of village. At
RAJA OF	Political	"Roodiarra"	15	(2}	25	7	; Cart track; soil black	. 12 wells	4 snops	1 m. 4½ f. ascend easy ghaut. At 3 m. 4½ f. "Kuruj," 100 houses, 2 shops, and 20 wells. At 6 m. 6 f. "Turrana," 1,888 houses, 30 shops, and 40 wells. At 9 m. ½ f. "Chota Kallee Sind" river, 172 yards wide, bed rocky, banks low, fordshle a day or so after rain. At 13 m. 4½ f. "Purmulkhujooree," 5 huts, and a well. At 14 m. 3½ f. "Seendornee," 25 houses, 1 shop, and 3 wells. At 15 m. ½ f. "Burkheree," 20 houses, and a well.
SCINDIA	Go emo General's Agent a	" Oojein."	11	4	37	3	Cart track	l well at "Na nakerie."	a- Abundant	





No. 54.—ROUTE from "SHAJAPOOR" to "MEHIDPOOR."

	T 17		_		-					
Division or De- scription of Terri-	Nearest Civil Au- thority,	Names of Places.	Sta	ges.	Disi	ances.	Road and Soil.	Water,	Supplies.	Renares.
tory,	enuity,		М.,	F.	М.	F.				
"Marwa."	Augur. Governor General's Agent	"Shajapoon" to "Nander"	16	C			Cart road, through hills covered with Jungle; mixed soil.	Water from 3 wells.	4 shops	250 houses; good encamping ground S. of village, near a nulla. At 4 f. Geerwur' 2 f. to the right of road, 126 houses, 16 wells. At 3 m. 6 f. "Jadwee," 45 houses, 3 wells, and cross the "Lukhoonda" river, 118 yards wide, bed stony, banks eary, fordable 3 days after heavy rain. At 5 m. 1± f. "Kurdee," 125 houses, 2 shops, 3 wells, and a tank. At 6 m. 6½ f. "Lallakheree," 60 houses, 4 wells, and a tank. At 8 m. 2 f. ascend a low range of hills, thick low jungle. At 10 m. 5½ f. an easy descent, thick low jungle. At 11 m. 2½ f. "Kupellee," 150 houses, 2 shops, 8 wells on the top of the "Dhurumia)" ghant,
Носкак	Political Agent at	"Sukureherke."		422	31	21/4	Good cart track; black oil co arry open and cultivated.	From 7 wells	6 shops	ascent casy. 102 houses; good encamping ground N. E. of village. At 2 m. \(\frac{1}{8}\)f. "Pucholla," 53 houses, 4 wells, and 1 tank. At 4 m. 2\(\frac{1}{2}\)f. "Roopakheree," 50 houses, 6 wells. At 6 m. cross "Chota Kalee Sind" river, 1 f. wide, bed stony, banks difficult, fordable in October, no boat. At 8 m. \(\frac{1}{2}\)f. "Tokral," 105 houses, 1 shop, and 6 wells. At 11 m. \(\frac{1}{2}\)f. "Jangria," 21 houses, 4 wells, and nulla. At 12 m. \(\frac{1}{4}\)f. "Uckia," 25 houses, 1 shop, and 2 wells.
		" MEHIDFOOR." Total Miles		63	43	1	Good cart track, over black soil; country open-	Abundaut, from 39 wells and "Seepra" river.	Abundant, from 195 shops and large bazaar.	2.543 houses; good encamping ground. At 2 m. 5½ f. "Pareekhera," 30 houses, 7 wells. At 5 m. 5½ f. "Juwasia," 1 f. left of road, 53 houses, 1 shop and 7 wells. At 7 m. 4 f. "Dhablee," 30 houses, and 3 wells. At 10 m. "Kajeekheree," 18 houses, and 4 wells.



No. 55.-ROUTE from "SHAJAPOOR" to "SONKUTCH," via BAIRCHA," "AMONA" and "CHOTA TONK"

Division or De- scription	Nearest Civil Au-	Names of Places.	Sta	ges.	Dis	tance.	Road and Soil.	Water.	Supplies.	Remarks.
of Terri- tory.	thority.		М.	F.	M.	F.				
Scindia, "Maewa,"	eral Agent a "Indor"	"Shajapoor to "Bair- cea."	10	13			Soil mixed; country hilly, with thin low jungle; cart track.	Abundant, from 38 wells and 2 tanks.	2 shops; scanty from neigh- bouring vil- lages,	125 houses; encamping ground to the S of village. At 1 m. $7\frac{1}{2}$ f. cross a nulla, bed gravelly, 21 yards wide. At 3 m. $4\frac{1}{3}$ f. "Deellode," 105 houses, 3 shops, 7 wells, and 2 tanks. At 3 m. $4\frac{3}{3}$ f. cross a nulla, bed gravelly, 30 yards wide. At 4 m. $5\frac{1}{4}$ f. "Dhara Khairee," 42 houses, 10 wells, 2 tanks, and river "Teelur" 2 f. to the left. At 6 m. $2\frac{1}{3}$ f. "Beeklakhriee," 100 houses, 4 shops, 8 wells. 1 tank, and river "Teelur." At 6 m. $3\frac{1}{4}$ f. "Saitkhairee" 75 houses, 8 wells. At 8 m. $2\frac{1}{3}$ f. "Teelawud," 200 houses, 1 shop, 21 wells, and river "Teelur." At 9 m. $5\frac{1}{3}$ f. cross "Teelur" river, 23 yards wide, high banks, bed sandy and gravelly, fordable 1 day after heavy rain.
SEIN	Governor General's Agent	"CHOTA TONK"		73	25	12	Soil mixed; country open; road, good cart track.	Abundant, from 25 wells and 5 tanks.	Abundant, from 9 shops and small bazaar.	426 houses; encamping ground E. of village. At

Division De- cription of Terri- tory.	Nearest Civil Au- thority.	Names of Places.	Stag	(68. F.	Dîsta M-	r.	Boad and Soil.	Water.	Euppiles.	Remarks.
Scindla. "Malwa,"	Governor General's Agent at " Indore."	Brought over "Sonekutch"	12	63		14	Soil mixed; country open, thin low jungle occasionally; road, good cart track	numerous wells	50 shops and	600 houses, memping ground to the E. of town At 2 = -4 f decent a low rang of adds, thin low jungle. At 4 m. 14 " Jecrwai." 50 houses, 18 wells, 2 f. to the right. At 4 m. 5 f. cross "Kharce" nulla, 20 yards wide, high banks, bed sandy and rocky, fordable 6 hours after heavy rain. At 9 m. 1 f. cross "Loduree" river, 54 yards wide, steep banks, bed sandy, water all the year, fordable 2 days after heavy rain. At 9 m. 2½ f. "Koomaria," 45 houses, 1 shop, 1 well, 3 tanks, and "Loduree" river. At 12 m. 3½ f. "Saveyor. 45 houses, 3 wells, 3 tanks and river "Kalee Sind." At 12 m. 4 f. cross "Kalee Sind" river, 133 yards wide, bed sandy and rocky, fordable in October, no boat.



No. 56 .- ROUTE from "SAURUNGPOOR" to "RAGOOGURH," via "SOONDERSEE" and "SONKUTCH."

Division or De- scription	Nearest Civil Au-	Nanes of Stages.	Sta	ges.	Dista	nces.	Road and Soil.	Water,	Supplies.	Remarks.
of Terri- tory.	thority,		М.	F.	м.	F.				
	Political Agent at "Schore."	"Saurungpoor" to "Bolayee."	13	14			Country open; thin low jungle in parts; road, rough earttrack			327 houses; cucamping ground to the N. of village near a tank. At 1 m. 3 cross "Kakair" nulls, bed rocky, 33 yards wide. At 4 m. 3 f. cross "Damree" nulla, muddy bed and high banks. At 5 m. 7 f. "Murdana," 150 houses, 1 shop, 20 wells and 5 tanks. At 6 m. ½ f. cross a nulla, bed muddy, 21 yards wide. At 9 m. 4½ f. "Goolana," 215 houses, 2 shops, 21 wells, and 3 tanks.
"Main"a."	Police	"Soondersee"	8,	64	21	71/2	Country partially co- vered with thick low jungle, road as above-	and river "Kallee	Abundant, 12 shops and small bazaar.	548 houses; encamping ground to the N. E. of village. At 2 f. cross a nulla, high banks, bed gravelly, 18 yards wide. At 5 m. 1 f. "Seemlee," 75 houses, 3 shops and 2 wells, and a nulla. At 6 m. 2 f. cross a nulla, steep banks, bed gravelly, 36 yards wide.
Scindia. "Main	ra's Agent	"EKLAIRA"	10	612	32	6	Soil mixed; country covered with thick low jungle; good cart track.		3 shops, scanty.	
	Greynor General's A	"Sonkutch"	14	312	47	1	Country covered with thick low jungle; cart track.	Abundant, from wells and "Kallee Sind" river.	n Ahundant, fron 50 shops and bazaar.	5 wells, and 3 tanks. At 4 m of f. "Chowbara," 250 houses, 6 shops, 11 wells, and 3 tanks. At 7 m. 4\frac{3}{4} f. "Aynabad," 75 houses, 4 wells, and 3 tanks. At 10 m. 1\frac{1}{4} f. "Beesakheree," 50 houses, 9 wells, and 3 tanks. At 11 m. 1 f. cross "Loduree" river, high banks, bed sandy, 50 yards wide, fordable a day or so after heavy rain. At 11 m. 2 f. "Koomaria," 45 houses, 1 shop, 1 well, river "Loduree," and 3 tanks.
	-	Carried over			47	1				At 14 m. 3 f. "Savair," 45 houses, 4 wells, 3 tanks, and "Kallee Sind" river-

GI	
VI	å

CM

Division	Newest Civil	Names of Places.	Sta.	ges.	Dista	Road and Soil.	Water,	Supplies.	Remarks.
Rada o "Dewass" "Malwa	Governor General's Agent at " Lodore."	Brought over "Bhurota" "Ragoogurh" Total Miles,	13	43 65	72	Soil mixed; country open; road, good cart track.	and 2 tanks, Abundant, 13 wells.	shops.	410 houses; encamping ground to the W. of village. At 2 m. 7\frac{3}{6} f cross a low range of hills, thick low jungle. At 4 m. 6\frac{1}{6} f Poly 100 houses, 7 shops, 6 wells, and 5 tanks. At 5 m. 6\frac{1}{6} f. cross a nulla, bed muddy, 58 yards wide. At 8 m. 2\frac{1}{6} f. pass a low range of hills, thin low jungle. 105 houses; encamping ground near travellers' bungalow. At 4 m. 4 f. cross Roodurwuntee river, bed muddy, 24 yards wide, fordable 12 hours after heavy ram. At 4 m. 5\frac{1}{6} f' Puttaree. 192 houses, 1 ghurree, 12 shops, 4 wells, and river. At 6 m. 6\frac{1}{6} f cross a range of hills, ascent easy, thick low jungle.



No. 57 .- ROUTE from "HATKA PEEPLIA" to SOOJAWULPOOR, viá SONKUTCH.

190	-											
scription Ci of Terri- th		Nearest Civil Au- thority.	NAMES OF PLACES.	Stag	gos.	Dista	ances.	Poad and Soil.	Water.	Supplies,	Remarks,	
	tory.	anorrey.		М.	F.	M.	F.			- Aprilan	ALEXA DES.	
	Scindia "Malua".	Political Agen at "Schore," Governor General's Agent	"HATKA PREPLIA" TO "SONAUTCH."	15		26		Soil mixed; country hilly and jungly; road practicable for carts with difficulty. Soil mixed; country hilly an jungly; road practicable for carts with difficulty.	numerous wells, and river "Kalles Sind." Abundant from 25	shops and Ba- zaar.	A large town, 600 houses; encamping ground to the E. of town. At 1 m. 7 f. cross a nulla 43 yards wide, bed rocky. At 2 m. 5½ f. cross "Saindia" nulla, 100 yards wide, bigh banks, bed rocky and gravelly, fordable a day or so after heavy rain. At 5 m. 3½ f. Mankoond," a large village, 200 houses, 3 shops, 1 well, and a nulla. At 7 m. 2½ f. "Ponasa," 55 houses, and 16 wells. At 8 m. 4 f. "Ghuttia," 72 houses, 8 wells, and 1 tank. At 9 m. 4 f. cross "Gangee" river, 39 yards wide, high banks, bed sandy and gravelly, fordable 1 day after heavy rain. At 14 m. 3½ f. cross a nulla, 50 yards wide, high banks, and bed muddy. At 15 m. 1½ f. "Gunjpoora," 178 houses, 4 shops, 2 wells, 1 tank, and river "Kallee Sind." At 15 m. 4½ f. cross "Kallee Sind." river, 96 yards wide, high banks, bed rocky, fordable in October, no boat. 115 houses; encamping ground to the E. of village. At 1 m. 6½ f. "Doodlace," 40 houses, 8 wells, 1 tank, and a nulla. At 2 m. ½ f. cross a nulla, high banks, bed muddy, 28 yards wide. At 4 m. 1½ f. steep ascent of a range of hills, thick low jungle. At 4 m. 2½ f. steep descent of the same range. At 5 m. 6½ f. "Tanlode," 236 houses, 12 shops, 15 wells, 2 tanks and 2 nullas. At 6 m. 2 f. cross a nulla, 22 yards wide, bed muddy. At 7 m. steep ascent of a range of hills, thick low	
		Po	"BUREA POLYE"	12	44	39	21	Black soil; country open; cart track.	Abunda , from 49 wells, 19 tanks.	Aboudant, 7	Jungle on the ghaut. 1,025 houses. At 2 m. 6 f. "Jollaee," 40 houses, 6 wells, and 4 tanks. At 4 m. ½ f. "Moondla," 53 houses, 18 wells, and 2 tanks. At 6 m. 6 f. "Lukoomree," 80 houses, 12 wells, and 3 tanks.	
			Carried over	1.0	• ‹	39	22				At 8 m. 3½ f. cross nulla, 16 yards wide, high banks, and bed muddy. At 8 m. 7½ f. "Burra Pugrawud," 125 houses, 1 shop, 5 wells, 5 tanks, and a nulla.	

102

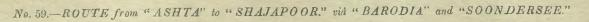
Division De- scription of Terri-		Nearcet Civil Au-	Names op Places.	Stages.		es. Distances.		Road and Soil.	Water.	Supplies.	Remarks.
A-	of Terri- tory.	thority.		M.	F.	M.	F.			A. I	
			Brought over			39	21/2				
	3	Se or "	"CHOTA POLYE"	6	75	46	21	Cart track; soil mixed; country generally open.	Abundant, from 3 wells and tanks	3 shops, scanty.	249 houses; encamping ground W. of village. At 2 m. 4 f "Burra Mortah," 180 houses, 2 shops, 35 wells and 9 tanks.
	Schola "Malwa"	Political Agen at ' Se	"SOOJAWULPOOR",	12	214	58	418	Soil black; country open and undulating; road as above.			A small town, 2.900 houses; encamping ground S. of town. At 1 m. 7\frac{3}{3} f "Neewalia, 85 houses, 1 well, 6 tanks, and a nulla 1\frac{1}{2} f. to the right. At 3 m. 5\frac{1}{2} f. "Ranuce Barode," 100 houses, 4 shops, 2 wells, 2 tanks, and a nulla. At 6 m. \frac{3}{2} f. "Foollain," 60 houses, 1 shop, 1 well, 2 tanks, nulla and springs. At 10 m. 5\frac{3}{2} f. cross "Newuj" river, by "Rano Gunj" ghant, 83 yards wide, high banks, bed sandy, fordable in October, no boat. At 12 m. \frac{3}{2} f. cross "Ihumdhar" river, 51 yards wide, low banks, bed sandy, fordable a day or so after heavy rain.
			Total Miles			58	41/2				fordable a day of so after heavy thin-

cxii)



No. 58.-ROUTE from "AUGUR" to "SHAJAPOOR," via "KANUR."

Division or De- scription	Nearest Civil Au-	Names of Places.	Sta	ges.	Dista	nces.	Road and Soil.	Water.	Supplies.	Remarks.
of Terri- tory.	thority.		M.	F.	М.	F.				
Marw	Angur.	"Augur" to "Kanur."	10	6			Cart track, through hills and thin jungle.		15 shops	600 houses; encamping ground W. of village. At 2 m 3\frac{3}{4} f. "Purssookhairee," 75 houses, and 2 wells. At 3 m. 6 f. "Koondda," 26 houses, and 3 wells. At 5 m. 5 f. "Pairea," 150 houses, 1 shop, and 25 wells. At 8 m. 3\frac{3}{4} f. a low easy range of hills, thin jungle on the ghaut. At 9 m. an easy descent.
Scindia	gent at " A	"Dooparra"	9	5 <u>1</u>	20	34	Ditto	From 17 wells	10 shops,.	1,350 houses, about 6 f to the right of road; encamping ground E. of town. At 5 m. 3\frac{3}{4} f. "Chandgaum," 75 houses, 1 shop, and 12 wells.
SCI	Political Ag	" Shajapoor"	9	43	30	0	Black soil; cart road	From "Teelur" river and 161 wells.	400 shops	3,502 houses, travellers' bungalow; encamping ground S. E. of town. At 1 m. 6½ f. "Kulwarra," 30 houses, and 8 wells. At 4 m. 2 f. cross "Lukoonda" river, 193 yards wide, bed stony, banks easy, fordable in October. At 6 m. 7 f. "Byrra," 50 houses, and 3 wells. At 8 m. 4½ f. cross "Teelur" river, 61 yards wide, bed sandy, banks easy, fordable in October, and recross the river at "Shajapoor."
173,20		Total Miles	•		30	0			100	the tivet at Shajapout.



~	
CI	
DI	1

9	Division or De- acription	Nearest Civil Au-	Names of Places.	Stag	ges.	Dista	inces.	Road and Soil.	Water.	Supplies.	Kenares.
	of Terri- tory.	thority.		M.	F.	N.	F.				
			"Ashta" to "Barodia."	12	б			Soil mixed; country open, cart road.	and river "Ne- wuj."	shops	450 houses; encamping ground to the S. of village, near the river. At \$4\frac{1}{2}f\$ cross "Parbuttee" river, 124 yards wide, low banks, bed rocky and sandy, fordable in October, no hout. At \$2 m. \$4\frac{1}{2}f\$. "Dabree," 65 houses, I shop, 4 tanks, nulla and springs. At 7 m. \$4\frac{1}{2}f\$. "Tectoria," 50 houses, and 17 wells. At 10 m. \$3\frac{1}{2}f\$. "Khamkhera," 212 houses, 3 shops, 7 wells, and 4 tanks. At 12 m. \$4\frac{1}{2}f\$. "Cross "Newnj" river, 93 yards wide, high banks, bed sandy, fordable 2 or 3 days after heavy rain.
	SCINDIA "MALWA	Politica gen a 'S hore	"Soondersee"	14	13	26	7 3	Soil gravelly; country undulating and co- vered with thick low jungle; road as above.	and river "Kal-	Abundaut, 12 shops, and bazaar,	548 houses; encamping ground to the N. E. of
		Poli	" Ѕнајаропн"	16	4	13	3 4	Soil mixed; country hilly with thin low jungle; road cart track.	wells, I tank, and		3,402 houses, 1 travellers' bungalow; encamping
-			Total Miles		1:	43	3				heavy rain, no boat.

CXI



No. 60.—ROUTE from "SEHORE" to "SHAJAPOOR," vid "SOOJAWULPOOR."



			110. 00. 100		_ ,	0.14	70.2	322 0 1021 10 701			
2 cir	Division or De- scription	Menrest Civil Au-	NAMES OF PLACES.	Stag	ţes.	Dista	nces.	Road and Soil.	Water.	Supplies.	Remarks.
	of Terri- tory.	thority.		м.	F.	М.	F.				Sea Aller Sea
		Agen at "Schore."	"Sehore" to "Ulnea."	15	21/4			Good cart track; black soil; country culti- vated.		1 shop	75 houses; good encamping ground W. of village. At 5 m. 5\frac{3}{2}f. "Bucktul," 30 houses, 1 well, and a small tank. At 8 m. \frac{3}{4}f. "Moondla," 50 houses, 1 well, and nulla. At 9 m. 3\frac{1}{2}f. cross the "Parbuttee" river, 80 yards broad, high banks, bed stony, fordable a day or so after rain, a boat in the rains. At 9 m. 5\frac{1}{4}f. "Peeplia Nuggur," 125 houses, 8 shops, water from "Parbuttee" river. At 12 m. 7\frac{1}{4}f. "Purtabpoora," 40 houses, water from wells.
	Kall Z. A	 Political Agen	"Soojawelpoor"	13	ā	28	7 1	Dieto	Abundant, from wells and "Jum-dur" river.	Abundant	A large village; good encamping ground N. E. of it. At 2 m. 1 f. "Kalla Peeplia." 100 houses, 1 shop and wells. At 4 m. 43 f. "Pankhairre," 50 houses, water from wells and nulla. At 6 m. 34 f. "Bheelkhaira," 100 houses, I shop, and wells.
The state of the s	S. I. DIA.	4.2 et	"Bnensrode",	11	6	40	б	Good cart track; hlack soil; country culti- vated.		4 shops	130 houses, encamping ground N. W. of village. At 1½ f. cross "Jumutor" river, low banks, bed sandy, 51 yards wide, fordable 1 day after heavy rain. At 1 m. 4½ f. cross "Newuj" river, 80 yards wide, bed stony, and banks steep, fordable a day or so after rain. At 6 m. ½ f. "Foolain," 60 houses, and cross a nulla. At 7 m. 6½ f. "Akotia," 125 houses, 8 shops, and water from nulla.
		Political Agent	"Shajapoor"	17	63	58	A STATE OF THE STA	As above; soil mixed	Abundant	Abundant	402 houses; a travellers' bungalow, encamping ground E. and W. of town. At 5 m. \(\frac{1}{2} f\). "Goolana," 255 houses, 2 shops, and 18 wells. At 7 m. 3 f. cross "Kalee Sind" river, 140 yards wide, bed rocky, banks steep, fordable in October. At 7 m. 4\(\frac{3}{2} f\). "Neechina," 100 houses, water from river and 2 tanks. At 9 m. 2\(\frac{1}{2} f\). "Neephina." 30 houses, and 8 wells. At 10 m. 3\(\frac{1}{4} f\). "Pucholla," 25 houses, and wells. At 12 m. 412 m. Bhumoree," 20 houses, and wells. At 15 m.
	100		Total Miles			58	44				4½ f. "Burwall," 40 houses, and wells.



SL

No. 61 .- ROUTE from "SOOJAWULPOOR" to "SARUNGPOOR," via "MUNGLAJ."

* Invision or De- scription	Nearest Civil Au-	Names of Stages.	Stages.		Distances.		Read and Sull.	Water.	Suprlies.	Remarks.
of Terri- tory.	thornty.		M.	f.	M	F.				
SCINDLE	tat ' Shorr,'	"Soulawulfoor" to "Lhamkhaira."	10	5			Soil black; country open; good cart track	10 wells and 3 tank.	I shop, limited	50 houses; cheamping ground N. of village. At 3 m. 23 f cross "Newq" river, high banks, bed sandy, 133 yards wide, fordable in October. 6 m. 14 f cross "Khuldia" nulls, high banks, bed muddy and gravelly, 60 yards wide. At 7 m. 63 f. "Rudwalla," 150 houses, 2 shops, 13 wells, and 5 tanks.
OFENAS,	Political Agen	"Sarungpoor" Total Miles			19		above; some thin jungle; road as above.	wells and niver	Abundant, from 139 shops and bazaar.	1.206 houses; encamping ground to the N. and W. of town, travellers' bungalow. At 2 m. 7 f. "Munglaj," 124 houses, 28 wells, and 2 tanks. At 6 m. 7 f. cross "Foelpoor" nulla, with low banks, bed muddy, 42 yards wide.



No. 62.-ROUTE from "SARUNGPOOR" to "NURSINGURH," via "TULLAIN"

Division or De- scription	Nearest Civil Au-	NAMES OF PLACES.	Staş	ges.	Dist	ances.	Road and Soil.	Water,	Supplies.	Remarks.	
of Terri- tory.	thority.		М.	F.	M.	F.					
Rote or		"SARUNGPOOR" TO	16	7 1			First 2 miles made road, thence good cart track; country cultivated, and soil black.	river, and wells.	Abundant	A large village; good encamping ground W. of village. At 3 m. 6 f. "Kakria," 15 houses. At 6 m. 7 f. "Padana," 300 houses, 6 shops. At 10 m. 4 f. "Asharehta," 60 houses, 2 shops. At 15 m. 6 f. cross "Newuj" river, 90 yards wide, banks high, bed stony, a boat in the rains, fordable	
RAY OF "NURBERED OF WALLEY."	Phinel Agentst? Schore."	"Hunwettia"	14	0	31	73	Good cart track; country cultivated; soil black.		Moderate	in October. 120 houses; good encamping ground N. E. of village. At $2\frac{1}{2}$ f cross the "logal" river, close to "Tullain," banks easy, bed muddy, fordable a day or so after heavy rain. At 2 m. $7\frac{1}{2}$ f. "Bummoree," 70 houses, and wells. At 8 m. $6\frac{1}{4}$ f. "Georadia," 45 houses, I well. At 12 m. $\frac{1}{4}$ f. "Dhabla," 100 houses, 3 shops, and water from "loodee" river. At 13 m. $1\frac{1}{4}$ f. cross "Doodee" river, 30 yards wide, bed muddy, banks easy, fordable 1 day after heavy rain.	
Fewig		"Nersingurh" Total Miles			44		Good cart track, coun try cultivated: soil mixed,		Abundant	A large village with a hill fort; confined encamping ground on the S. E., near a tank., At 2 m, 4½ f. "Lussooldia," 70 houses, water from "Sookur" river and wells. At 2 m. 7½ f. cross "Sookur" river, 20 yards wide, banks and bed muddy. At 3 m. 6¾ f. "Moombasa," 125 houses, 2 shops, wells and river, the road runs from this to "Nursingurh" over rocky country.	





No. 63 -ROUTE from "AUGUR" to "SARUNGPOOR," vid "KANUR" and "BURRAGAUM."

Division or De- scription	Nearest Civil Au-	Names of Places.	Sta	Ses-	Dista	an ces.	Road and Soil.	Water.	Supplies.	Rumaurs.
of Terri-	thority.		M.	P.	M.	P.				
"Malwa"	a "Augur."	"Augur" to "Kanur."	10	6			Mixed soil; eart track; cross a range of hills hetween "Palm" and "Kamue," ascent and descent easy.	a nulla.	lā shops	500 houses; encamping ground W. of village. At 2 m. 3\frac{3}{4} f. "Purssockheree," 75 houses, and 2 wells. At 3 m. 6 f. "Koondda. 26 houses, and 3 d. At 5 m. 3 f. "Palera," 150 houses, 1 shop, and 25 wells. At 9 m. 1\frac{1}{4} f. Neinakhairee," 50 houses, and 10 wells.
Servore	Parice Agen	"BURRAGAUM"	10	7	21	ð	Black soil; cart track.	From wells and tank.	25 shops	552 houses; encamping ground N. of village. At 1 m. 6 f. "Borkheree," 12 houses, and 3 wells. At 3 m. cross "Lukoonder" vicer, 323 yards wide, hed stony, banks easy, fordable in October, no boat. At 4 m. 2 f. "Tawka," 32 houses, and 7 wells. At 7 m. "Pal Deoree, 102 houses, 1 shop, and 13 wells.
R OF "D MEE,"	Political Agent a	"Sarungpoor" Total Miles			37		Black soil; low jungle; eart road.	From "Kalec Sind" river, and 57 wells.	139 shops	1,206 houses, and travellers' bungalow; encamping ground N. and W. of town. At 2 m. 6\frac{3}{4} f. "Maliharee," 52 houses, and 7 wells. At 4 m. 6\frac{1}{4}. "Monn," 77 houses, 11 shops, and 13 wells. At 9 m. 1 f. "Korjoo," 126 houses, 2 shops, and 17 wells. At 10 m. 7\frac{3}{4} f. "Mondoda," 176 houses, 3 shops, and 15 wells. At 15 m. 2\frac{1}{4} f. Jevnuggur," 25 houses, 2 wells, and water from "Kalee Sind" river, cross the "Kalee Sind" river (by a canseway) 1\frac{1}{4} f. wide, banks easy, fordable in October, a boat in the rains.





No. 64.—ROUTE from " CHAPEYRA" to " SARUNGPOOR," via " BURRAGAUM."

Division or De-	Nearest Civil Au-	Names of Places.	Stages Distances.				Read and Soil.	Water.	Supplies.	Remarks.
of Terri- ; tory.	thority.		М.	F.	M.	F.				
NURS NORR	Political Agent at Schote"	5 "CHAPEYRA" TO	17	74	4		Black soil; cart road		25 shops	552 houses; encamping ground N. of village. At
C NDIA ÍALWA	P lit cal	"Burragaum."			10 10 No.			tank.		12 m. 2 f. cross Kalee Sind" river, 265 yards wide, bed stony, banks easy, fordable in October.
R o "D NSS," " ILLEWA."	Politic I Sen t	"Sarungpoor"	16	01	34		Black soil, and jungle road as above.	From "Kaler Sind" river, and 57 wells.	139 skops	1,206 houses, travellers' hungalow; encamping ground N. and W. of village. At 2 m. 63 f. "Malliharree," 52 houses, and 7 wells. At 4 m. 64 f. "Mona," 77 houses, 11 shops, and 13 wells. At 9 m. 14 f. "Kurjoo," 126 houses, 2 shops, and 17 wells. At 10 m. 74 f. "Mundoda," 176 houses, 3 shops, and 15 wells. At 15 m. 24 f. "Jeynuggur," 25 houses, 2 wells, and water from "Kalee Sind" river. At 15 m. 64 f. cross "Kalee Sind" river, bed sandy and stony, banks easy, fordable in October, a boat in the rains.
		Total Miles	4,4		34	-				and a second and a second as the same



No. 65 .- ROUTE from "ALOTE" to "AUGUR," via "BURROD."

-	page 1								
Division or De- scription	Nearest Civil Au-	Names of Places.	Stage	s. Dia	tances.	Road and Soil.	Water.	Supplies.	Panter.
of Terri- tory	thority.		М.	F. M.	F.				
HOLEAN	A.gur.	"ALOTE" TO "MEKA" OR "MUSER."	11	34		Mixed soil , cart read	From Chots Kalee Sad" river and 16 wells.	3 shops ≛	At 4 m. 2½ f. cross "Seepra" river, 3 f. wide, bed stony, hauks easy, fordable in October At 4 m. 5½ f. "Bhojiakhairee," 126 houses, 1 shop, and 5 weils. At 5 m. 3½ f. cross a low range of hills, ascent difficult, thick low jungle. At 6 m. 6 f. conmence easy descent. At 7 m. 2½ f. "Kullsia," 125 houses, 1 shop, and 25 wells.
	'Political Agent a A	"Burnod."	9	01 20	33	Black soil; cart road	From wells, and nulla.	33 shops	1,030 houses; encamping ground N. W of village, near "Khaja Taikry." At \mathfrak{d}_2^1 f. cross "Chota Kalee Sind" river, 332 yards wide, hed stony, banks easy, fordable in October, no boat. At 2 m. 14 f. "Rampoora," 106 houses, 3 shops, and 12 wells.
SCINDIA.	10.1	"Augua"				Mixed soil; cart track	From wells and tanks.	1 220 shops	British Cantonment. At 5 m. 1 f. cross "Kussat river, 63 yards wide, bed sandy, banks easy, fordable 12 hours after heavy rain. At 7 m. "Goradias" 40 houses and 6 wells. At 8 m. 1½ f. "Jamlee," 102 houses, and 10 wells. At 9 m. 1½ f. ascend a low range of kills, thin jungle. At 11 m. 2½ f. "Jhotta," 73 houses and 3 wells. At 12 m. 2½ f. "Malleekhairee," 40 houses, 9 wells, and a rulla.



No. 66 .- ROUTE from "ASHTA" to "TULLAIN" vid "SOOJAWULPOOR."

-					_						
Division or De- scription	Nearest Civil Au-	Names of Places.	Stag	es.	Distances.		Road and Soil	Water.	Supplies.	Remarks.	
of Terri- tory.	therity.		М.	F.	M,	P.					
Second 1 B co c	Schare,"	"Ashta" to "Myana- 2008."	11	43			Good cart track; soil mixed; country open, with thin jungle occa- sionally-	wells.	10 shops	509 houses; good encamping ground E. of village; cross the "Parbuttee" river between "Ashta" and "Alleepoor," banks easy, hed stony, 80 yards broad, fordable a day or so after rain, no boat. At 2 m. 4f f "Daloree," 75 houses, I shop, water from tank. At 9 m. 4 f. "Koomdawud," 75 houses, water from wells and a nulla.	
Scinici.	Political Agen at	"SOOJAWULFOOR"	17	4	29	0	As above	Abundant, from		A large village; good encamping ground on the At 3 m. 1 f. Aurrundia," 50 houses, water from wells and rullas. At 8 m. 2½ f. "Dallah," 425 houses, 2 shops, water from wells and rullas. At 12 m. 6½ f. "Suttendy," 25 houses, water from wells. At 14 m. 3½ f. "Kessonee," 75 houses, water from wells; cross "Jumdur" river between "Messpoorah" and "Soojawulpoor."	
ILAO NEIN GUIEL		"Tuliain"	11	2	40	21	Good cart road; soil black; country open and cultivated.	Abundant	Abundant	A large village; encamping ground good and open.	
100	1200	Total Miles		1	40	2					



No. 67.-ROUTE from "ASHTA" to "BURSUD," via "NURSINGURH."

						-				
Division / or De- scription	Negrest Civil Au-	NAMES OF PLACES.	Stag	(ea.	Dist	ances.	Rosa and Soil.	Water.	Supplies	Remarks.
of Terri-	thority.		M.	2.	M	γ.	H			
Scribia.		"Аѕнта" го "Ваін- ѕева."	15	11/2	**	De la	Good cart track; soil black; country culti- vated.		10 shops,	200 houses: good encamping ground N. of village; cross "Parbuttee" river near "Ashta, bed stony, banks low, 80 yards wide. fordable a day or so after rain. At 6 m. 3 f. "Chachakheree," 26 houses, 3 shops. At 10 m. ½ f. "Neepania," 200 houses, 3 shops, and wells. At 11 m. 5 f. "Pochanair," 100 houses, 2 shops, and wells.
	Schore	"Khokera"	17	54	32	73	Road and country as before.	Wells and nullas.	10 shops	250 houses; good encamping ground S. W. of village. At 4 m. 2\frac{1}{2} f. "Manulakheree, 45 houses, 1 shop, and wells. At 6 m. 5\frac{1}{2} f. "Jabree," 30 houses. At 8 m. 4 f. "Alnia," 75 houses, 1 shop, and wells. At 15 m. 2 f. "Burra Bysawa," 40 houses, and severai wells.
я	Political Aren	"Jammoonia"	14	01	46	7-3	Good cart road; soil mixed.	Water from wells.	2 shops	100 houses; good encamping ground W. of village. At 2 m. 7½ f. "Kurdond," 500 houses, 15 shops, and 2 wells. At 7 m. 6 f. "Koorawud," 500 houses, supplies and water abundant. At 9 m. 3 f. "Lussondia," 60 houses, 1 shop, wells and a
RAJA OR "NUTSIN DRH"	Politi	"Nursingurh"	10	16	57	1	Ditto ,	Abundant, from wells and tanks.	Abundant	A large village with a hill fort; confined encamping ground on the S. Er near a tank. At 4 m. 1 f. "Barudia," 150 houses, 4 shops, and several wells. The road runs over undulating country, covered with thin jungle.
Baja or .		"Oomria"	11	51	68	61	Road occasionally runs over stony ground; country covered with jungle.		None	A small village, 30 houses; good encamping ground S. of village. At 6 m. 7½ f. "Lukhunwass," 60 houses. 2 shops, wells and nulla. At 8 m. 7 f. "Turrance," 40 houses, water from wells. At 10 m. 2 f. "Turrana," 40 houses, and several wells.
	3.5	"SOOTALIA"	11	21	80	03	Good cart track; soil mixed.	Wells and nullas.	Abundant	of village. At 6 m. 1 f. cross "Pootee" river, bed stony, easy banks, 30 yards wide, fordable 1 day
	1	Carried over,		**	80	03				after heavy rain. At 7 m. 73 f. "Mhow," 200 houses, 10 shops-

0	٦.	
13	2	
13	æ	
B.	-4	

ALWA"	Agent	"Ruttodun"	11 1	<u>1</u> , 91	21	Ditto	Wells	1 shop	60 houses; good encamping ground to the S. E. of village. At 1 m. 7 ½ f. "Rhunwuttia," 80 houses, 1 shop, and wells. At 3 m. 6 ½ f. "Racepoora," 40 houses, and several wells. At 3 m. 6 f. "Kannud," 30 houses, and several wells. At 7 m. 4 ¾ f. "Dehree," 40 houses, 1 shop, and wells.
Scinda.	Gov ma G era * t '} or	"Bursup"	8 4	99		Good cart track; soil mixed. At 3 m. 5 f. the Agra road.		15 shops	400 houses, and a travellers' bungalow; good encamping ground close to bungalow. At 3 m. 4 f. Babcha, '40 houses, and several wells, and after leaving 'Babcha,' the old 'Agra' road is joined. At 6 m. 7 f. cross 'Parbuttee' river, 220 yards wide, banks steep, bed stony, one boat here, fordable in October.



No. 68.—ROUTE from "SEHORE to "PACHORE," via "EKLAIRA"

Division or De-	Nearcat		Stages.		Distances.		. Road and Soil.	Water	Supplies.	REMARIA
scription of Terri-	Civil Au- thority.	Names of Places.	M.	7.	M.	P.	Trong and North		- Day paron	
	Sebore.	"Sehore" to "Nash	13	42	12		Good cart track; black soil; country culti- vated.	From wells and a nulla.	8 shops	160 houses; good encamping ground W. of village. At 9 m. 5 f. cross the "Parbuttee" river, 80 yards wide, high banks, bed stony, a boat in the rainy season, fordable a day or so after rain. At 9 m. 5½ f. "Peeplianuggur, 125 houses, 8 shops, water from "Parbuttee" river. At 12 m. 7½ f. "Purtabpoora," 40 houses, water from wells.
CCINDI (MALWA.")	Agert at "	e Eklaira"	15	2	2 3	7	As above	Abundant, from	n 8 shops	200 houses; good encomping ground E. of village. At 3 m. 2\frac{1}{4} f. "Rampoorn," 30 houses, wells, and a rulla. At 8 m. 4\frac{3}{4} f. "Bairawul," 80 houses, 6 shops, water from wells and a small tank. At 12 m. 6 f. "Kumalpoor," 100 houses, 3 shops, and wells.
BGIN	Po itical	"Pacnoss"			1 44		Good cart track; ove mixed soil; countr cultivated.	r Water from "No v wuj" river an weils.	e-Abundant, 30 d shops.	250 houses; good encamping ground S. W. of travellers' bungalow. At 2 m. 3 f. "Naudice," 50 houses, and several wells. At 4 m. 1½ f. "Boochakhairee, 35 houses, I shop, and wells. At 8 m. Rosla, 60 houses, I shop, wells and a nullate 15 m. cross "Ootowlee" river, banks easy, bed stony, 20 yards wide, fordable I day after heavy rain.
		Total Miles		1	44	1 5				abit 4 Mar at j



No. 69 .- ROUTE from "SEHORE" to "BEAOWRA," via "KOORAWUD."

Division or De- scription	Nearest Civil Au-	Names of Places.	Stag	ges.	Dista	mces.	Road and Soil.	Water.	Supplies.	Pemarks.
of Terri- tory.	thority.		H.	F.	M.	F.				
		"Sehore" to "Knund- wa."	12	5 <u>1</u>	4		Good cart track; soil black; country open.	From wells	oʻshopa	300 houses—good encamping ground W. of village. At 6 m. 1½ f. "Bawoda," 40 houses, 1 shop, and 4 wells. At 10 m. 4½ f. "Kutchnaria," 40 houses, and 2 wells.
· · M · w.A."	Se or ."	" Koorawuu''	g	58	22	3	Dite	As above	· 10 shops , .	300 houses; good encamping ground on the N. E. At 3 m. 24 f. cross the "Parbuttce" river. 200 yards wide, bed sandy, banks high, fordable in October, one hoat. At 5 m. 4 f. "Babeha," 35 houses, and water from river. At 7 m. 2 f. "Mehmedpsor," 60 houses, 1 shop, and 3 wells.
"Nor-ingore."	Poli ical A.en. a. Sc	"Bairseria"	14	1	311	7	Ditto	From wells and "Sookur" river.		200 houses; good encamping ground N. W. of village. At 8 m. 1 f. "Jhadra," 150 houses, and 6 wells. At 11 m. 6½ f. "Moowassa," 125 houses, 2 shops, water from wells and river. At 13 m. 7 f. cross "Soukur" river, 25 yards wide, banks easy, bed stony, fordable 1 day after heavy rain.
		"Beaowra"	16	4	53	3	Ditto	Abundant, from "Ajnar" river.	6 shops	A small town; good encamping ground N. of travellers' bungalow, with a Telegraph Office and Post Office. At 4 m. 34 f. "Khanpoora," 40 houses, and 2 wells. At 8 m. 14 f. "Taloorce," 50 houses, and 2 wells. At 10 m. 42 f. "Bai-herab," 50 houses, 1 shop, and 2 wells. At 14 m. 4 f. "Badurpoora," 40 houses, water from "Ajuar" river. At 15 m. 14 f. cross "Ajuar" river, 30 yards wide, easy banks, bed stony.
		Total Miles	1		53	. 3				fordable a day after heavy rain.



No. 70 .- ROUTE from "BHOPAL" to "TULLIAN," vid "DOORAHA."

Division or De- scription	Neurest Civil Au- thority.	Names of Places.	Stages.		Distances.		Road and Soil.	Water-	Šupplics.	Remares.
of Terri- tory.			M.	F.	M.	F.				
ногаг	Agent at "Sehore"	"Внорац" го "Доока- на."	18	2			Cleared road; mixed soil; a few ascents and descents in this stage.	wells and nulla.	Abundant	500 houses; good encamping ground W. of village. At 6 m. 6 f "Mocharuckpoor," 30 houses, 1 shop, nulla and wells. At 9 m. 2½ f. "Purolia," 75 houses, 1 shop, water from nulla and wells.
Dreun of "Phopal."		"Kurdond"	13	2	31	4	Good cart track; soil mixed.	Abundant, from wells.	Abundant, from 15 shops.	1,000 houses; encamping ground confined. At 1 m. 4 f. 4 Shapoora, 200 houses, 8 shops, and wells. At 6 m. 54 f. cross 6 Farwa" nulla, 30 yards broad. At 8 m. 2 f. "Ghat Pullassia," 60 houses, and water from wells. At 8 m. 4 f. cross "Parbuttee" river, 100 yards broad, high banks, bed sandy and stony, I boat kept here, fordable in October. At 9 m. 54 f. "Mehamelpoora," 80 houses, 2 shops, wells and nullas. At 11 m. 5 f. "Gunneshpoora," 30 houses, i shop and wells.
RAJA OF "N RSINGURK."	Pontica	"Tollian"		4	49	0	Good cart track; soil black; country partly open and cultivated		Abundant	A large village; good and open encamping ground W. of it. At 3 m. 2½ f. "Beekawon," 100 houses, 2 wells. At 8 m. 7½ f. "Seekha," 80 heuses, 1 shop, wells and a tank. At 41 m. 7½ f. "Nalice." 80 houses, and several wells. At 17 m. cross "Oogol" river, 40 yards wide, hanks casy, bed muddy, fordable a day or so after heavy rain.

No. 71.—ROUTE from "BHOPAL" to "NURSINGURH."

Division or De- scription of Terri- tory.	Nearest Civil Au- thority.	Names of Places.	Stages.		Distances.		Road and Soil.	Water.	Supplies.	Remarks.
			M.	F.	М.	F.				
6 Marya		"Buopal" to "Shewa-	10	01		• •	Cleared road for 3 miles, afterwards cart track; country cultivated.	From wells	I shop	50 houses; good encamping ground S. E. of village. At 2 m. 5½ f. "Singar Chowree," 35 houses, water from wells. At 6 m. 7 f. "Koorana," 150 houses, 2 shops, water from nullas.
" Внора	t at "S hore,"	"Daveepoora"	12	51	22	่อรู้	Good cart track; soil black; country hilly.			200 houses; good encamping ground S. of village. At 6 m. 3 f. "Tukkia," 50 houses, water from a tank. At 8 m. 6 f. "Hunwatia," 100 houses, 2 shops, and water from wells. At 12 m. 3\frac{3}{4} f. cross a nulls, banks easy, bed muddy, 20 yards wide, fordable 1 day after heavy rain.
RAL O NUMBLE CURIL."	Political Agent	"Nursingurn"		6	40	33	Cart track; in some places rocky; country mostly covered with low jungle.	wells and a nulla.		A large village with a hill fort; confined encamping ground S. E. near a tank. At 1 m. 5 f. cross a nulla, bed muddy, banks casy, 20 yards wide, fordable I day after heavy rain. At 4 m. 4 f. "Chutturpoora," 40 houses, 1 shop, and water from a nulla. At 5 m. 1 f. cross a nulla, banks easy, bed gravelly, 30 yards wide, fordable a day after heavy rain. At 6 m. 6 f. cross the "Parbuttee" river, 200 yards broad, bed stony, hanks high, a boat in the rainy season, fordable in October. At 10 m. 6 f. "Behar," 200 houses, 3 shops, water from wells.
		Total Miles			40	33				o savpoj nasti Melli nello



No. 72.—ROUTE from "NURSINGURH" to "BEAORA."

Division or De- scription of Terri- tory.	Nearest Civil Au-	Names of Places.	Stages.		Distance		Road and Soil.	Water.	Supplies.	Remarks.
			М.	F.	М.	P.				
"NUR INGURE" "MALWA."	Political Agent at "Selore."	"Nursingurh" to "Amlae." "Beaora"	1 1	14	20		Good cart track; soil black; country cultivated. Country and road as above.	river.		40 houses; good encamping ground S. E. of village. At 1 m. 1½ f. the "Gandia" gate. At 6 m. 7 f. "Moteepoora," 40 houses, water from wells. A large village; good encamping ground N. W. of travellers bungalow, a Telegraph Office, and Post Office. At 3 m. 3 f. "Barwa," 125 houses, 1 shop, and "Ajnar" river: cross the "Ajnar" river, easy banks, bed muddy, fordable 1 day after heavy rain. At 6 m. 4 f. recross the "Ajnar" river, fordable as before. At 9 m. 1½ f. cross "Ajnar" river, banks very low, bed stony, 30 yards wide, fordable as above.



No. 73 .- ROUTE from "SERONGE" to "SINDORA," vid "LEHTERI' and "NEYAKII.LA" "(MUXOODUNGURH").

Division	Neares Civil Au- thority.	Names of Places.	Stag	8S.	Distances.		Road and Soil.	Water.	Supplies.	Remarks.
of Terri- tory.			М.	F.	M.	F.				
o Ton		"SERONGE" (EMAM GATE) TO B. "LUSOO- LIE."		04		4.0	Cart track, over mixed soil. partly through low jet	Water from wells and tank.	4 shops, weekly bazaar.	200 houses; encamping ground W. of village. At 1 m. 1 f. cross "Kathun river, banks high, bed sandy, 33 yards wide, forduble 1 or 2 hours after heavy rain. At 1 m. 7 f. cross the "Kathun" river, banks high, bed muddy, 47 yards wide, fordable a few hours after heavy rain. At 5 m. 7 f. pass "Toree Bagrode," 16 houses, 4 wells.
	2)	"Learent"	11	0	22	03	Cart track, over black soil	Abundant	8 shops, scanty.	A WWW (1 197 A)
SCINDIA	Political Agent at "Schor	"Neyakilla"	10	6	32	63	Cart track, over mixed soil; country hilly; thick jungle.		Do	Small town with hill fort; encamping ground S. and W. of village. At 2 m \(\frac{1}{2} \) f. "Mahoon, deserted. At 7 m. 1\(\frac{1}{2} \) f. "Coss "Bhurud" river, 70 yards wide, banks sloping, bed stony, fordable a few hours after heavy rain. At 8 m. \(\frac{1}{2} \) f. "Tajpoor," 2 huts, water from "Bhurud" river. At 9 m. 5\(\frac{1}{2} \) f recross "Bhurud" river, 70 yards wide, banks sloping, bed stony, fordable a few hours after heavy rain.
<u>.</u>	. A	"Ookawud"	7	2	40	0.3	Good cart track, over black soil; country open, partly jungle.			40 houses; encamping ground E. of village. At 1 = 2 f. cross "Bhurud" river, 60 yards wide, right bank high, bed sandy, fordable a few hours after heavy rain. At 3 m. 2 f. "Barode," 50 houses, 2 shops, 5 wells. At 5 m. ½ f. "Durolee," 45 houses, 1 shop, water from 2 wells and nulla.
Begui.	551	"Sindora"	9	0-	4 49	1	Cart road, over mixed soil.	l Abundant, fron wells and nulla.	1 10 shops	275 houses; encamping ground N. E. of village. At 2 m. 6\frac{2}{3}f. "Kherkheree, 15 houses, 1 well. At 3 m. 7\frac{3}{3}f. cross "Tame" river, 100 yards wide, banks easy, bed stony, fordable a day after heavy rain. At 4 m. 3\frac{1}{4}f. "Bosskhera," 10 houses, 2 wells. At 6 m. 4\frac{3}{3}f. "Amlia," 15 houses, 2 wells.
	-	Total Miles			49	1		1		# 11-11-W



No. 74.—ROUTE from "NURSINGURH" to "AGRA-BURKERA," vid "SINDORA" and "KOTRA."

W 32											
Division or De- scription of Terri-	Nearest Civil Aa- thority.	NAMES OF PLACES,	Stages.		Distances.		Road and Soil.	Water.	Supplies.		
tory.			M.	F.	ы.	P.				REMARKS	
RAJA O. GURF.		"NUMBERGURE" TO		112		.,	Good cart track; soil mixed.	6 wells and a nulla.	5 shops, supplies moderate	200 houses, encamping ground good and open to the N. E. of village; country partly open and part thin low jungle.	
HE HIGH-	ehore."	"SINDORA"	7	7 1	15	034	Good cart treek, over hard and gravelly soil.	6 wells, and a nulla for 6 months.	10 shops, supplies moderate.	275 houses : encamning ground N F of in-	
HIS HITHNESS NBOBOK TOVK."	Political Agentat "Se	* Kutra''	11	อ	26	52	Crt to k through hills and jungle,	From wells,	None	4 huts, and a "Ghrre" (in ruins); encamping ground N. W. of village. At 3 m. 3\fmathbf{3}, f. "Khatta-kheree," 15 houses, and wells. At 4 m. 4\fmathbf{4}, f. "Gunuakheree," 20 houses, and wells. At 6 m. 2\fmathbf{1}, f. cross the "Veelatie" nulla. At 7 m. 2\fmathbf{1} cross "Tame" river, 80 yards wide, fordable 3 hours after heavy rain.	
HR HIGHNES SCIND'A, OF	Pol	"Agra-Burkerah" Total Miles	ja	21/4		0	Rough cart track; thin jungle; soil mixed.	"Suggur" river	None	6 https:// and a "Ghurree; encamping ground confined. At 7 f. "Tame" river, 60 yards wide, fordable 2 hours after heavy rain. At 9 m. 2½ f. "Burrogaum, 4 huts, and a nulla. At 12 m. 1f. "Suggur" river, 40 yards wide, good crossing, bed sandy, fordable 2 hours after heavy rain. At 12 m. 1½ f. "Dunwas," 3 huts, water from river. At 13 m. 7½ f. cross a nulla, 30 yards wide, banks high, bed muddy.—thick jungle from last village.	
		A OTHER MAINES, , , ,	**		41	0			1		

No. 75 .- ROUTE from "BURSAD" to "SINDORA," by "NUYAKILLA"

Division De- scription	Restet Civil	Naves of Places.	Sta	ges.	Dist	ances.	Road and Soil.	Water.	Supplies.	Remares.
of Terri-	Authority.		M.	F	M	F.				
ita.	e.	"Bursad" to "Jam- neir."	7	3 1			Cart track, over mixed soil, with thin low jungle.		5 shops	230 houses; encamping ground W. of village. At 3 m. 2 f. "Todrah," 40 houses, 2 shops, 4 wells. Cross "Gocha" river, 150 yards wide, bed stony, banks muddy, fordable a few hours after heavy rains.
SCINDIA	Political gen t	"NUYAKILLA" ("MUXOODUNGURH.") "SINDORA" (See route	9	2	16	5 72	Ditto	Abundant, from wells.	8 shops	300 houses and hill fort, encamping ground to the W. of village. At 1 m. 1½ f. "Dhadonia," 25 houses, 2 wells. At 3 m. ¼ f. "Motteepoor, 25 houses, 2 wells and a nulla. At 3 m. 6½ f. "Donegurh, 30 houses, 2 shops, 2 wells, and a
		Total Miles			32	7-3				weekly bazaar.



No. 76.—ROUTE from "MOGUL SURAYE" to "BURSAD."

Division or De- scription	Nearest Civii Au-	Names of Places.	Stay	ges.	Dista	uces.	Road and Soil,	Water.	Supplies,	Remarks
of Terri- tory.	thority.	The state of the s	M.	F.	M.	F.				**************************************
"Tonk."	Political Agnus	"Mogul Suraye" to "Rampoor."	13	3\$	**	a de la constante de la consta	Cart track, over mixed soil; country open and cultivated.	3 wells	4 shops	200 houses; encamping ground E. of village. At 1 m. 6\frac{3}{4} f. "Pudduria," 25 houses, and 1 well. At 2 m. 5\frac{1}{2} f. "Mowakhera," 35 houses, 2 wells. At 4 m. 4\frac{1}{2} f. "Nearc," 50 houses, 1 shop, and wells. At 5 m. 6\frac{1}{2} f. "Khyrkheree," 40 houses, water from nulls. At 10 m. 2\frac{1}{2} f. "Dheyree," 10 houses, 1 shop, water from "Sind" river. At 10 m. 2\frac{1}{4} f. cross "Sind" river, banks high, bed stony, 80 yards wide, fordable a day after heavy rain; low jungle.
		OGNARSEE	6	Ð <u>₹</u>	20	0 4	As above	4 wells	4 shops	200 houses; encamping ground E. of village. At 4 m. 6 f. "Moondla," 15 houses, and 2 wells.
Scinnia	Political 5-01	BURSAD	13	31	33	4	Hilly, with thick jungle; for 3 m the road is impassable for carts	Abundant, from wells.	10 shops	200 houses; good encamping ground near travellers' bungalow. At 1 m. 44 f. "Ragogurh," 6 huts, 1 well and 1 tank.
0,		Total Miles.			33	4				



GL

No. 77.-ROUTE from "SERONGE" to "BURSUD," vid "ANUNDPOOR" and "GADAIHER."

Division or De-	Nearest Civil Au-	Names of Places.	Stag	Zear i	Dista	nces	Road and Soil.	Water,	Supplies.	Remarks.
of Terri- tory.	thority.		М.	F.	М.	F.				
" ONK."	t at "S no.	"Seronge" (Emam Gate) to "Pugranie."	10	31/2	大学 子 子		Cart track, over mixed soil; partly jungle, and partly open.	Water from 3 wells.	Scanty, I shop.	40 houses; encamping ground E. of village. At 1 m. 1 f. cross "Kaithun" river. 33 yards wide, banks high, bed sandy, fordable I hour after heavy rain. At 1 m. 7 f. recross the "Kaithun" river. 47 yards wide, banks high, bed muddy, fordable an hour after heavy rain. At 5 m. 7 f. "Toree Bagrode," 16 houses, 4 wells.
19	Political A gent	# Вавсна	12	24	22	52	Good cart track, over mixed soil; open coun- try.	5 wells	Scanty, 2 shops.	30 houses; encamping ground E. of village. At 2 m. 6½ f. "Mowakhera," 100 houses, 4 shops, 4 wells. At 6 m. 3 f. "Katcheckhera," 50 houses, 1 shop, and water from "Sind" river. At 6 m. 4 f. cross "Sind" river, 20 yards wide, banks easy, bed muddy, fordable 'hour after heavy rain. At 6 m. 6½ f. "Purolia," 30 houses, water from "Sind" river. At 9 m. ½ f. "Anundpoor," 200 houses, 5 shops, and 2 wells.
SCIN 1A	Political went	"SALOTA"	14	3	37	03	Cart track, over black soil; part hills and jungle.	4 wells	1 shop	35 houses: encamping ground W. of village. At 3 m. 6½ f. "Kurradeo." 25 houses, 1 shop, and 6 wells. At 5 m. 7½ f. "Jursena," 10 houses, 1 well and a tank; thick jungle and hilly country from "Sursena" to "Salota."
	Pol	"Reason"					Cart track, over mixed soil; partly jungle and partly open.	Abundant, from wells.	10 shops	200 houses; encamping ground near travellers' bungalow. At 1 m. 5 f. "Sawdra," 40 houses, 2 shops, and 4 wells.
	2:19	Total Miles	-	-	42	25/3		第二十二十二十二十二十二十二十二十二十二十二十二十二十二十二十二十二十二十二十		



No. 78 - ROTTE from "SERONGE" to "SINDORA," via "JOOKER" and "KOTRA."

Division or De- scription	Nearest Civil Au-	NAMES OF PLACES.	Sta	ges.	Dista	necs.	Road and Soil.	Water.	Supplies.	Remarks.
of Terri- tory,	thority.		М.	F.	М.	F.				
	S hore.	"Seronge" to "Roshia."	7	41			Cart track, over mixed soil; and through low jungle.		2 shops	70 houses; encamping ground N. E. of village. At 1 m. 1 f. cross "Kaithun" river, banks high, bed muddy, 33 yards wide, fordable 1 or 2 hours after heavy rain. At 1 m. 7 f. recross the "Kaithun" river, banks high, bed muddy, 47 yards wide, fordable 1 or 2 hours after heavy rain. At 5 m. 4½ f. "Toree Bagrode." 16 houses, 4 wells.
TONE	Ageut at "	"Jooker"	11	14	18	5 l	As above	2 wells	1 shop	30 houses; encamping ground W. of village. At 2 m. 4\frac{3}{4} f. "Dhurgah," 30 houses, I well. At 4 m. 7\frac{1}{4} f. "Burkhera," 17 houses, I well. At 8 m. I f. "Mooraria," 40 houses, 2 shops, and 2 wells.
	Political	"Kutra"	8	5	38		Cart track, over mixed soil; country covered with jungle.	Water from 2 wells, Kutcha.	None	4 hets and a "Ghurree (in rulus); encamping ground N. W. of village. At 2 m. 3 f. "Burkhera," 4 huts, 1 well. At 5 m. 5\frac{1}{2} f. "Memudpoor," 4 houses, and 1 well. At 7 m. 1 f. "Beejookheree," 5 houses, water from "Tame" river. At 7 m. 2 f. cross "Tame river, 30 yards wide, banks high, muddy and sandy bed, fordable 1 or 2 hours after heavy rain. At 7 m. 3 f. "Kukraj." 2 huts, water from "Tame" river.
	120	(See Route No. 7.3).				- 2				
	1	Total Milea	1.0		38	6]				



No. 79.—ROUTE from "SERONGE" to "NEYAKILLA," vid B. "LUSOOLIA" and "ISSURWASS."

Tryis n or De-	Nearest	NAMES OF PLACES.	Stag	os.	Dista	nces.	Road and Soil.	Water.	Supplies.	Remarks.
scription of Terri-	Civil Au- thority.	Names of I hear	м.	F.	M.	F.				
*.	S hore,	"SERONGE" TO "BUREE" "LUSOOLIA" (See No.	11	0	.,					
"Tonk"	gent at "S" h	73.) "Issurwass"	10	64	21	63	Good cart track, over black soil; country	2 wells	2 snops	40 houses; encamping ground S. E. of village. At 4 m. $3\frac{1}{4}$ f. C. "Lusoolia," 40 houses, and 2 wells. At 6 m. $4\frac{3}{4}$ f. "Soonkher," 32 houses, I shop, and 4 wells.
Scindi	Political Age	"Nevakilla" (Muxoo-	9	1 1/2	31	01	Cart track, over mixed soil; heavy jungle.	Abundant, from wells.	8 shops	200 houses; encamping ground S. W. of village. At 6 m. 1½ f. commence the descent of ghaut, road stony and had, through very thick jungle, crosses a stony river several times in this stage.
		Total Miles			31	01				



GL

No. 80 .- ROUTE from "SERONGE" to "BURSAD," via "ISSURWASS," "MUDAWTTA," and "JAMNAIR."

	Nearest Civit Au-	NAMES OF PLACES.	St	ages.	Dist;	аисяв.	Road and Soil.	Water.	Supplies	The state of the s
d Terri- tory.	thority.		М.	F.	M.	F.		77000	Suppres	Remarks.
	2.	"SERONGE" TO "ISSUR- WASS." (See Route No. 79.)				, m. m.				
Sarabia	Political Agent at "Goonah."	"Bursad." (See Route No. 77.)	7	381	36	23	Cart track from "Issur- wass,' to "Heerapoor," over black soil, and cattle track only from "Heerapoor" to Jur- pace;" country cover- ed with heavy jungle.		5 shops	230 houses; encamping ground W. of village. 1 m. 2\frac{1}{2} f. "Ninewass," 15 houses, 2 wells. 2 m. 7\frac{1}{2} f. "Mudawita." 10 houses, 1 well, as a nulla. At 3 m. 4\frac{1}{4} f. "Heerapoor," 2 hu I well, from hence a cattle track with heavy jung and hills. At 4 = \frac{1}{2} f. "Kotra" (deserted). 7 m. \frac{1}{2} f. commence descent of the hill. At 7 7\frac{1}{4} f. Jurpace," 8 bouses, and sevaral sprin in the nulla. At 9 m. 3 f. "Puchyodia," bouses. 1 well. At 11 f. "Dooger 30 houses, 2 shops, 2 wells. At 12 m. "Motepoor," 25 houses, 2 wells, and a nulla. At 13 7 f. "Dirroom." 25 houses, 2

Division or D -	Neares: Civil Au-	Names of Places	Sta	ges.	Dista	mees.	Road and Soil.	Water.	Supplies.	REGULES.
of Tend-	therity.		M.	ŀ.	M.	F.				
SCINDIA	Political Agent	" MOHOTEE" TO DOXE					Cart track, through hills and thick jungle.	2 wells	2 shops	1 well. At 4 m. \(\frac{1}{4}\) f, join the road to "Muractah" At 5 m. 7 f. "Tukhraoda," 2 bheel huts, and 1 well. At 6 m 0 f. join the road to "Bunjla." At 7 m. 7\(\frac{1}{2}\) f. "Jherpace," 8 huts, and springs in the nulla. At 9 m. 3 f. "Puchgoria," 25 houses, and 1 well.

No. 82 .- ROUTE from "SERONGE" to "RAMPOOR," viá "DEWPOOR."

Division or De- eription	Wearest Civil Au-	Places.	Stag	g es 1	Dista	nces.	Road and Soil.	Water.	Supplies.	Remarks.
of Text-	thorsty.		ðī. !	F.	M.	P.				
"TONK"	Fol tical Agen "Schore.	"SELONGE" (D. GATE) TO tonment).		5 \$	5	53	Cart track, over hard soil; ascend an easy	Water from wells and "Koonde."	2 shops	50 houses, and a small Cantonment (now deserted). At $4\frac{1}{2}f$, cross river, 33 yards, banks high, bed saudy, fordable one or two hours after heavy rain. At 4 m. $1\frac{1}{2}f$. "Budehra," 15 houses, 1 well.
SCINDIA	Polit cal A ent at Goonah."	[©] Rамроок''	15	ă ţ	21	3	Cart track; country	3 wells	4 shops	A large village of 200 houses; encamping ground E. of village. At 9 m. cross "Sind" river, 60 wards wide, banks high, bed sandy, fordable 2 hours after heavy rain.
502	13131	Total Miles		1	21	1 3				



SL

No. 83 .- ROUTE from "RAMPOOR" to "AGRA-BURKHERA," via "ANUNDPOOR" and "LEHTERI."

Division or De- acciption	Nearest Civil An-	Nambs of Places.	Sta	ges.	Dista	inces.	Road and Soil.	Water.	Supplies.	Remarks
of Terri-	thority.		м.	F.	М.	F.				
		"Rampoor" to "Anund- poor."	9	52			Cart track, over mixed soil; country open.	Water from 2 wells.	5 shops and weekly bazaar.	200 houses; encamping ground E. of village. At 3 m. \(\frac{1}{2} f. \) "Model" 10 houses, 2 shops, 4 wells. At 6 m. 2\(\frac{1}{2} f. \) "Ookreekhera," 30 houses, 2 wells and "Sind" riser.
, W.	at "Schote."	"Lehteat"	8	61/2	18	4.1	Da	Abundant, from	8 sliops	200 houses; encamping ground W. of village. At 2 m. 14 f. "Jawtee," 50 houses, 2 shops, 2 wells.
"TONK"	Political Agent	"AGRA-BURKHERA" Total Miles			32		Cart track, over mixed soil partly jungle and partly open country.		None	6 houses and a ghuree; encamping ground confined. At 1 m. \(\frac{1}{2}f\) "Dawootai," o houses, I well. At 2 m. \(\frac{3}{2}f\). "Gooptalaee," 15 houses, I well. At 3 m. \(\frac{7}{4}f\). "Jhocker," 30 houses, I shop, 2 wells. At 6 m. 2 f. "Nainwass," 10 houses, 2 wells. At 9 m. \(\frac{1}{2}f\). Pase "Barogaum," 4 huts, and a nulla. At 9 m. \(\frac{3}{2}f\). cross a nulla, 10 yards wide. At 12 m. \(\frac{1}{2}f\). cross "Suggur" river, 40 yards wide, hanks easy, bed sandy, fordable a day after heavy rain. At 13 m. \(\frac{1}{2}f\). cross a nulla, 30 yards wide, banks high, bed muddy, thick jungle from last village.



No. 84 .-- ROUTE from "OODEYPOOR" to "RAATGURH," via "JHEELLA."

Division or De-	Nearest Civil Az-	NAMES OF PLACES.	Ste	ges.	Dist	tances.	Road and Boll.	Water.	Supplies.	Remarks.
tory.	thority.		M.	P.	M.	F.			pappaga	REMARKS.
SCINDIA OI	Political Agent at "Schore,"	"Soomale."	10	64			Poot path, soil mixed, and stony in some places; country cover- ed with jungle.	water lasts all	None	40 houses; encamping ground W. of village. A 7 m. 1½ f. cross the "Khanway" river, crossine easy, fordable 1 day after heavy rain. At 4 n 4½ f. "Baolee," 41 houses, and 2 wells. At 5 n 6½ f. commence ascent of ghaut, rather difficutor laden cattle. At 6 m. 1½ f. descend the sam range. At 8 m. 4 f. descend another ghau difficult for cattle. At 9 m. 1½ f. "Mowlee, 60 houses, and 3 wells.
Витівн	Collector at "Sangor,"	** JHEELLA**	8	5 1 2	19	3\$	Cart track; suil black; country open and cul- tivated.	8 wells of good water and "Bina" river.	3 sbops, supplies limited.	396 houses; encamping ground N. E. of village. At 5½ f. "Leheraodo," 2 f. left, 19 houses, an a nulla. At 2 m. ½ f. "Moodehna," 50 kouses and a well. At 2 m. 5½ f. cross "Buggroo river, good ford, bed sandy, 33 yards wide, bank high, lordable a day after heavy rain. At 3 m. 3½ f. "Kurrye," 25 houses, and a well. At 4 m. "Kherodo," 32 houses, and 3 wells. At 6 m. 3½ f. "Butyowdo," 96 houses, 2 shops, an 2 wells. At 6 m. 2 f. cross "Bahaa" river be sandy and rocky, 55 yards wide, banks high crossing rather difficult for carts, fordable 2 day after heavy rain.
		"R ATGUER" (Travellers' bungalow.)	5	63	25	2	Good cart track; soil black; country covered with low jungle.	Abundant, from Bina river.	Abundant, from numerous shops-	A small town with hill fort; encamping groun- near travellers' bungalow. At 2 m, 72 f, "Chun
	- 1	Total Miles		7	25	2	co with low jungle.			drapoor," 40 houses, 2 wells, and a tank.



No. 85 .- ROUTE from "OODEYPOOR" to "SEWASS," via "TEONDA" and "BAGRODE."

Division or De- scription	Nearest Civil Au	NAMES OF PLACES.	Sta	ges.	Dist	ances.	Road and Soil.	Water.	Supplies.	Rewares.
of Terri- tory.	thority.		M.	F.	M.	F.				
SCINDIA OF "GWALIOR"	Schore	"Oodeypoor" to "Teonda."	11	7	••		Cart track; soil mixed; country covered with thick jungle.			140 houses; encamping ground N. E. of village. At 2 m. 5 f. "Sahiba," 2 f. left, 31 houses, and 2 wells. At 5 m. 6 f. "Mandree," 22 houses, 1 well, and "Khanway" river. At 6 m. 2½ f. cross "Khanway" river, good ford, bed sandy, 20 yards wide, banks high, fordable 4 hours after heavy rain. At 10 m. 7½ f. "Rassolpoor," 125 houses, 7 shops, 6 wells.
-222	Political / gent a S	" Дамнове"	11	78	23	€ <u>1</u> 2	Cart track; soil black; country open and cultivated.	2 wells, and a nulla for 8 months.	1 shop, supply scanty.	100 houses; encamping ground 8. of village. At 1 m. 1½ f. cross "Bugroo" river, hed muddy, 20 yards wide, banks easy, fordable 4 hours after heavy rain. At 2 m. 4f. "Kheeria," 30 houses, and 2 wells. At 3 m. 7½ f. "Burrodia," 31 houses, and a well. At 6 m. 1½ f. "Bagrode," 238 houses, 12 shops, and 2 wells. At 8 m. 3½ f. "Beejapoor," 26 houses, and a well. At 10 m. 3½ f. cross "Babna" river, bed sanly and rocky, 60 yards wide, banks high, good ford, fordable 3 days after heavy rain.
HER HOUNDER SECUNDER BEGUNDER		"SEWASS."	8	63	32	5	Cart track; soil black; country covered with jungle.		Abundant	A large village; encamping ground S. E. of village. At 1 f. "Dassipoora," 50 houses, and 2 wells. At 6 m. 6 f. "Siltro," 30 houses, and a well. At 8 m. 2 f. cross "Bina" virer, bed sandy, and rocky, 83 yards wide, banks high, crossing good, fordable 2 days after heavy rain.
	10-1	Total Miles			32	5	TO THE STATE OF			
-	-									

×



No. 86 .- ROUTE from "SEWASS" to "BANDROTA," via "JHEELLA."

Division or De- scription	Nearest Civil An-	NAMES OF PLACES.	Stag	ges.	Distar	aces.	Road and Soil.	Water.	Supplies.	HEMARE.
tory	thority.		M.	F.	M.	F.				"The Say that we seem to see her
BRITISII	Collector at	"Sewass' to "Pul-	10-	42			Cart track, over mixed soil; country open, with here and there thick jungle.	ter and a nulla.	None	29 houses; encamping ground W. of village. At 7 f. cross. "Bina" river, hed sandy and rocky, 80 yards wide, banks high, fordable 2 days after heavy rain. At 1 m. 7 f. "Malla," 50 houses and a well. At 2 m. 7½ f. "Bairkheree," 26 houses, 1 well, and "Bina" river. At 5 m. 2 f. "Mhona," 125 houses, 1 shop, and 2 wells. At 7 m. 1½ f. "Khujooria," 180 houses, 1 shop, and 2 wells.
		" JHEELLA"	8	71	19	41	Cart track, with thick jungle.	8 wells and "Bina" river-	3 shops	396 houses; encamping ground N. E. of village. At 6 m. 14 f. "Saimra," 26 houses, and a well.
SS THI EGUM AL	at "Schore."	" Bandrota"	16	-6	36	4		Water from I well	1	173 houses; encamping ground N. E. of village At 3 m. 5½ f. cross "Babna" river, bed rocky and sandy, 60 yards wide, banks high, fordable 4 days after heavy rain. At 6 m 4½ f. cross "Bina" river, bed stony and rocky, crossing rather.
HER HIGH SS TH. SECUM OF " BHO AL"	Political Agent	Wr. 80					*DEMONDR	P - 8EK2	E. 11-0	difficult for carts, 125 yards wide, banks steep fordable in October. At 8 m. 7½ f. "Asolee, 46 houses, and 2 wells. At 9 m. 7½ f. recros "Bina" river, 160 yards wide. At 12 m. 2½ f "Khujooria," 15 houses, and a well.
H.	Po	Total Miles			36	2	1			



GL

No. 87 .- ROUTE from "DEHGAUM" to "SEWASS," via "GHURREE."

Division or De- scription	Nearest Civil Au-	Names of Places,	Stag	ges.	Dista	nces.	Road and Soil.	Water.	Supplies.	Remarks.
of Terri- tory.	thority.		М.	F.	М.	F.				
w S.	ore."	"Dengaum" to	7	5 %			Cleared road; soil mixed; country co- vered with jungle.			320 houses; encamping ground N. E. of village. At 2 m. ½ f. "Moondiakhero," 100 houses, and 2 wells. At 3 m. ascend an easy made ghaut.
HER HIGHESS ECUND R B GU OF " BRO M."	A en at "S 10re.	"Hurdote"	12	04	19	6	Cart track; country open and cultivated; soil black.	7 wells of good water.	3 shops, supplies moderate.	273 houses; encamping ground N. W. of village. At 5 f "Kurria," 65 houses, 3 wells. At 7 m. 3\frac{1}{2}f. "Cheerkhero," 45 houses, and 2 wells. At 10 m. 5\frac{1}{4}f. "Moondra Khejjur," 40 houses, 1 well and a nulla.
80	Polit c	"Sewass"	7	71	27	54	Cart road, over black soil; country open and cultivated	Abundant, from wells and "Bina" river	Abundant	A large village; encamping ground S. E. of village. At 1 m. 1\frac{1}{2} f. cross "Bina" river, bed rocky, 50 yards wide, banks low, fordable 2 days after heavy rain.
		Total Miles			27	5}				Leaf Hom



No. 88.—ROUTE from "SODHURPOOR" to "RAATGHUR," via "SEWAS."

Division or De- scription of Terri-	Nearest Civil Au- thority,	NAMES OF STAGES.	Stag	res.	Dista	nces.	Rouf and Soil.	Water.	Supplies,	RHMARCA
tory.	thorny,		M.	F.	M.	F.				And the second s
HER HICHNE SECUNDER BI GUM OF "BROPLL"	Collector at Political Agent at	"Sewas." 10 "Raatghur"		4	30	41/2	Good cart track; soil black; country covered with jungle and hitry. Cart road, over undulating country; covered with jungle.	wells and "Bina" river. Abundant, from	Abundant, from	A large village; encamping ground S. E. of village At 3 m. 4 f. commence to descend ghaut, which i rather difficult for carts. At 6 m. 4 f f "Mur khera," 275 houses, 3 shops, and 4 wells. A 8 m. 7 f m. Mowakhera," 90 houses, 1 shop 2 wells, and a tank. A small town, with a strong hill fort; encamping ground near travellers' bungalow. At 2 m. 7 f f gross "Soomait," 50 houses, and a well. At 3 m. 6 f f eross "Saimree" river, bed sandy, 50 yards wide banks high, fordable 1 day after heavy rain. At 8 m. 5 f. "Purrasri," 52 houses, 2 wells and a nulla.



GL

No. 89.—ROUTE from "SEWAS" to "SEEHODE," vid "GOONOTA."

Division or De- scription of Terri-	Nearest Civil Au-	NAMES OF PLACES.	Sta	ges.	Dista	ances.	Road and Soil.	Water.	Supplies.	REMARKS.
tory.	thority.		M.	F.	M,	F.	- male to	,	Биррись	ALE MAKAN.
Fre High was S curber he um	S. hore."	"SEWAR" 10 "GOONO-	10	4			Foot-path; soil gravelly; thick jungle.	well of good	None	70 houses; encamping ground S. of village; cros the "Bina" river, bed sandy and rocky, 60 yards wide, banks easy, fordable 2 days after heavy rain. At 4 m. 2\frac{3}{2} f. "Dlumrolee," 52 houses
-	Ågen a .	The same								and a well. At 5 m 6\frac{3}{4} f. "Mohoma Konia," 28 houses, and a well. At 6 m. 7 f. descend ghant, cross the "Babna" river, bed sandy, 4t yards wide, banks easy, fordable one day after heavy rain.
SCINDIO OF	Political	- Seehode'		21	20	71	Foot-path, through hills and thick jungle.	6 wells of good water, and "See- woo river.	Scanty, 2 shops.	39 houses; encamping ground N. of village. A 5 m. 2 f. cross a low range of ghauts, road difficult for laden cattle, being stony. At 8 m. 3½ f. (Coronal cattle).
	-	Total Miles			20	7 4				"Goonakapoora," 30 houses, and 2 wells.

No. 90.—ROUTE from "GARRISPOOR" to "BILWAUNIE" vid "GHERAT GUNJ."

Division or De- scription	Nearest Civil Au-	Names of Stages.	Sta	ges.	Dista	ances.	Road and Soil.	Water.	Supplies.	Remarks.
of Terri- tory.	thority.		M.	F.	M.	F.			1.45	
в Весом	"S. hore."	"Garrispoor" to "Nawab Bassoda."	7	54			Foot-path; country hilly and thick jungle.	Abundant, from several wells.	Moderate, 7 shops.	A large village; encamping ground N. E. of village. At 1 m. 1½ f. ascend a ghaut, rather difficult for cattle. At 2 m. 5 f. descend the ghaut. At 4 m. 1½ f. "Mahamedgurh," 125 houses, 7 shops, and 9 wells. At 6 m. 3½ f. "Burwaye," 49 houses, and 2 wells.
Her Highwes Secundra Begun of "Bropar	Political Agent at "Sel	"GHERAT GUNJ."	14	73	22	5	Cart track; country mostly covered with thick jungle; soil mixed.	wells and "Bina"	Moderate, from 16 shops.	326 houses; encamping ground N. of village. At 1 m. 7\frac{3}{3} f. "Goonowta," 70 houses, and 1 well. At 3 m. 1 f. "Koloowa," 50 houses, and a well. At 4 m. 5\frac{1}{2} f. "Dhegra," 20 houses, and "Babna" river, cross the "Babna" river beyond "Dhegra" 33 yards wide, bed rocky, banks high, fordable 1 day after heavy rain. At 8 m. 4\frac{1}{2} f. "Woord Mhow," 70 houses, 1 shop, and a well. At 14 m. 2 f. cross "Bina" river, bed sandy, 35 yards wide, banks high, fordable 2 days after heavy rain.
		"BILWAUNIE"	5	23	27	74	Cart road; soil black; country open, plain, and well cultivated.	2 wells of good water.	1 shop, supplies scauty.	52 houses; encamping ground N. of village. At 4 m. 4 f. "Bhera," 29 houses, and a well.
		Total Miles			27	7-3				



No. 91.—ROUTE fom "DOORRAHA" to "DHATOORIA" via "BAIRSEEAH"

Division or De- scription	Nearest Civil Au-	NAMES OF PLACES.	Sta	ges.	Dist	ances.	_ Road and Soil Water, Supplies. REMARKS.
of Terri- tory.	thority.	and the later	М,	F.	M.	F.	
SECUNDER BEGUN OF " INOPAL"	(6.7)	"Doorraha" to "Bur- khera"	12	2	4.0		Cart track; country 6 wells of good From 4 shops. "Devipoora." 250 houses; encamping ground E. of village. 4 m. 2 f. "Khaeekhera," 75 houses, 2 wel and a nulla, cross a large nulla close to "Doo raha." At 6 m. 4½ f. "Peepalkhera," 75 houses, 12 wells. At 8 m. 3¼ f. "Devipoora," 2 houses, 5 shops, 3 wells, and a large nulla 9 m. 5¾ f. Munjehdah, 75 houses, and 3 wells. 10 m. 5¼ f. Munjehdah, 75 houses, 2 well road crosses several nullas in this stage without the stage with the stage without the stage without the stage with the sta
Highnes S. cond. a Pro	Politial Agentat "Selog"	* Bairseeab**	12	5 3	24	7 4	difficulty. Cart track; soil black, Several wells and a Abundant and gravelly in parts. tank. A small town and old Cantonment; good a extensive encamping ground E. of town. 3 m. 7 f. "Godia Sunkher," 50 houses a 2 wells. At 5 m. 6 f. "Kutchnaria," 150 house 4 shops, 2 wells, and a tank for 6 months 9 m. 73 f. "Soonaree," 15 houses, and "Bah river, cross the "Baha" river close to "Soon ree," 20 yards wide.
Her He		"DHATOORIA" Total Miles			38	2	Tolerable road; soil "Goomtee" river. 3 shops 150 houses; encamping ground E. of village; contry open and cultivated. At 3 m. ½ f. "Kurria," 50 houses, and 2 wells. At 7 m. 5½ Arrace" and "Burrace," 180 houses, 2 sho 6 wells and a nulla. At 10 m. 5¼ f. cross "Bah river, bed stouy and sandy, banks low, forda 2 days after heavy rain.



No. 92 .- ROUTE from "BHOPAL" to "SINDHORA" via "BAIRSEEAH."

		170				-			700 100 000 000 000 000 000 000 000 000
Division or De- scription	Nearest Civil Au-	Names of Stages.	Stag	es.	Dista	псея.	Road and Soil. W	ator, Supplies.	Remarks.
of Terri- tory.	thority.		M.	F.	M.	F.			
		"BHOPAL" TO "NEE- PANIA."	10	1-12			Cleared road; soil 3 wells black.	2 shops, scanty	. 100 houses; encamping ground extensive, S. of village. At 4 m. 4 f. "Lammakhera," 60 houses, 13 wells, and a nulla. At 7 m. 1 f. "Itkheree," 15 houses, and water from "Bes" river, or "Hallallee," crossing rather troublesome, bottom sheet rock, fordable 12 hours after heavy rain:
SECUNDER BEGUM OF BRUPAL.	S hore.	"Hadrakhera"	7	4	17	51	Road, soil, and country as before. 1 wells, nulls, througen.		country open and cultivated. 150 houses: encamping ground E. of village. At6 m. "Himotee," 100 houses, 1 shop, 1 well, and a nulia; cross a large nulla close to "Harrakhera," bed muddy, right bank steep, stream rans all the year, fordable 6 hours after heavy rains.
DER BEGUN	A n n s	"BAIRSEEAH"	8	31	26	1	Soil mixed; cleared Abund- road- wells	ant, from Abundant and tank	A small town, and old Cantonment; encamping ground good and extensive. At 1 m. 1\frac{1}{2} f. "Saimree," 40 houses, 5 wells, and a nulla. At 3 m. \frac{1}{2} f. "Sonkutch," 15 huts, 1 well, and a nulla.
Her Highness Secun	Political ,	"Gurbah"	12	234	38	314	Cart road; soil mixed; 5 wells, country mostly hilly for 6 with jungle.		200 houses; encamping ground N. E. of village. At 3 m. 12 f. "Dekpoor," 40 houses, water from "Baha" river. At 5 m. 3 f. "Chetahaire," 60 houses, 2 shops, 2 wells, and a nulla for 12 months. At 7 m. 6½ f. "Shahpoor," 8 huts and 2 wells, cross "Baha" river close to "Dekpoor," bed stony, banks low, fordable 1 day after heavy rain.
н		"SINDHORA"			47		Road and country as 6 wells above.	10 shops	275 houses; encamping ground N. E. of village. At 6 m. 5 f. "Burkherree," 20 houses, and 2 wells.
		Total Miles		**	47	53			



9

No. 93 .- ROUTE from "MOOGAHLEEA" to "BHILSA," via "GOONGA" and "KHAMKHERA."

Division or De- scription	Nearest Civil Au-	Names of Places.	Stag	es.	Dist	ances.	Road and Soil.	Water.	Supplies.	Remarks.
of Terri- tery.	therity.		м.	F.	м.	F,				
Времи от Виогац!	Sehore."	" Moogahleea" to	9	3			Cart track, over black soil.	4 wells of good water.	4 shops	150 houses; encamping ground S. of village; country open and cultivated. At 5 m· 1½ f. "Neepania," 40 houses, 1 well and a nulla, cross a nulla close to "Neepania," hed sandy, banks low fordable 6 hours after heavy rain.
	Aru at "	" Powanulla"	13	23	22	53	Country partly open and jungle; soil mixed; good cart track.		2 shops	125 houses; encamping ground confined. At 5 m 4½ "Sookleea," 40 houses, and a well. At 7 m 5½ f. "Hindola," 50 houses, 1 shop, and a nulls for 12 months, cross a nulla close to "Hindola" without difficulty.
SCINDIA	Pod ica	"KHAMKHERA"	7	314	30	1	Road and country as above.	i tank, contains good water.	3 shops	250 houses; encamping ground extensive, near tank. At 5 m. l. f. "Khejra," 30 houses, and a well, country open and cultivated.
98		"BHILSA"	13	01	43	Ιį	Road as above	****		Large town, with good encamping ground and travellers' bungalow.
		Total Miles			43	11				

No. 94 .- ROUTE from "GARISPOOR" to "GURREE" via "SEHODE."

Division scription	Verset Civil Au-	Names of Places.	Sta	ges.	Dista	nces.	Road and Soil.	Water.		Supplies.	Remarks.
of Terri- tory.	thority.		M.	F.	M.	F.					
	Schore	"GARISPOOR" TO "SE- HODE"	9	41			Foot-path from "Gar- ispoor" as far as "Singasee," and cart road from "Singasee" to "Sehode," over black soil.	and wells.	river	Supplies from 2 shops.	40 houses; encamping ground N. of village. At 1 m. 4\frac{1}{2}f. pass "Oolija," 20 houses, water from 4 wells. At 5 m. 6\frac{1}{4}f. pass "Goondaee," 20 houses, water from 3 wells, and nulla.
SCINDIA	Pointed Agent at "	« Gurrer"	12	7	22	31	Foot-path from "Se- hode" to ghaut, cart road from "Manuk- poor" to "Gurree" over mixed soil.		••••	Moderate	A large village; encamping ground to the N. At 3 m. 3½ f. ascend "Manukpoor" ghaut, difficult with rolling stones. At 7 m. 2½ f. pass "Jamonpanee," 30 houses, water from 1 well, and nulla. At 8 m. 6 f. pass "Khumria," 22 houses, water from 1 well, and 1 furlong left of the road. At 10 m. 6 f. pass "Ambapanee," 20 houses, water from 2 wells.
		Total Miles	13		22	3		INEDES.			NAME - TO BE -



No. 95 .- ROUTE from "BHILSA" to "NURWUR," via "KHURWAEE."

Dission or De- scription of Terri-	Nearest Civil Au-	Names of Places.	.Sta	ges-	Dist	ances.	Road and Soil,	Water.	Supplies.	Rewarks.
tory.	thority.		M.	F.	M.	F.				
S INDIA MAHARAJ.	S hore	"BHILSA" TO "KUU-	9	334			Good cart track, over black soil.	Water from 4 wells and a nulla.	None	30 houses; encamping ground N. of village At 6 m. 2½ f. "Kutchwa," 50 houses, water from 4 wells and a nulla.
Вворуг."	Political Agent at	" Nurwur"	9		19	3}	Road and soil as above.	Abundant	6 shops	250 houses; encamping ground N. of village. A 6 f. "Bawlia," 20 houses, water from 2 wells At 3 m, 7\frac{3}{2}f. "Gessabad," 60 houses, water from 3 wells. At 5 m, 6 f. cross "Begmutie" river bed sandy, banks easy, fordable 2 hours after heavy rain. At 5 m. 7\frac{1}{4}f. "Sachain," 250 houses water from 6 wells and a pulla.



No. 96.—ROUTE from "BILWANNIE" to "SEWASS" via "MOORFAR."



Division or De- acription	Nearest Clvil Au-	Names of Places.	Ste	ges.	Dist	inces.	Road and Soil.	Water.	Swaplies.	· Remarks.
of Terri- tory.	thority.		M.	F.	M.	F.				
NESS B G M	Agent one	"Bilwannie" to	10	23			Cart track over undula- ting country, covered with thin jungle.		None 1	60 houses; encamping ground S. of village. At 6 m. 1 f. "Puddarria," 47 houses, and 2 wells. At 7 m. 44 f. "Papra," 140 houses, 2 shops, and 2 wells.
Пви Игони ок ' Ви	Peltica' a	"SEWASS" Total Miles		-	19	2	Road and soil as before, but more open and cultivated; soil black.	wells, tank, and		A large village; encamping ground S. E. of village. At 1 m. $2\frac{1}{4}f$, "Oharia," 15 houses, and a well. At 2 m. $6\frac{1}{2}f$, "Palloo," 40 houses, 1 shop, and 2 wells.

No. 97.—ROUTE from "SEWASS" to "SEERMOW" via "TOOLSIEPORE."

Division or De- scription	Nearcst Civil Au-	Names of Places.	Sta	gea,	Dista	nces.	· Read and Soil.	Water.	Supplies.	Remares.
of Terri- tory.	thority.		M.	F.	М.	F.		*		
HER II. H. E. S. SECU. DER. Beggere I Hoppal."	Political Agent at "Schore."	"SEWASS" TO "KOONDA." "SEERMOW"	8	23			Cart track, over black soil; partly open coun- try and partly jungle. Cart track, over mixed soil; partly open and partly thin jungle.	Abundant		36 houses; encamping ground N. of village. At 1 m. 2 f. cross "Simree" river, 134 feet wide, banks easy, bed sandy, fordable 2 days after heavy rain. At 4 m. 13 f. "Paudajur," 100 houses, 1 well. At 4 m. 43 f. cross "Doodee" river, 50 feet wide, banks easy, bed sandy, fordable a day after heavy rain. At 6 m. 74 f. "Torlacepore," 125 houses, 3 shops, 2 wells. At 8 m. 4 f. "Tiusacowa," 50 houses, 1 well. A large village, of 345 houses; encamping ground to the 8. E.



No. 98.-ROUTE from "SEERMOW" to "RAATGURH" vid "TORAH" and "BURRA CHOKA."

Division or De- scription of Terri-	Nearest Civil Au- thority.	Names of Places.		ges.	Dista	mces.	Road and Soil.	Water.	Supplies.	Remarks
tory.			31.	F.	M.	F.				
S.C. DR. HGENESS O. Broper,	Political Agent at "Schore."	"SKERMOW" TO "BASSODA."	15	7	3.		Cart track, over mixed soil; partly thick jungle.			1½ f. "Degawa," 20 houses, I shop, I well. At 6 m. 5½ f. "Jusertee," 2 f. right of road, 25 houses, I shop, 2 wells. At 10 m. cross river, banks casy, bed stony. At 14 m. 1½ f. "Mendkee," 24 houses, I well. At 14 m. 7 f. descend a ghaut, difficult for carts. At 15 m. 2¾ f. cross
Britisa.	C mmissioner at	"Burra Choka"			25 35	61	Ditto	Water from 2 wells.		"Dussan" river, banks difficult, bed muddy, fordable I day after heavy rain. 50 houses; encamping ground W. of village. At 4 m. 4 f. "Torah," 176 houses, 6 shops, 5 wells. At 8 m. 4 f. descend a ghaut, difficult forcarts. A small town, with a strong hill fort; encamping
	Comm	m . 1	,,	91	35	31	soil, through very thick jungle and hills.		a a	ground near travellers' bungalow. At 1 m. "Kullianpoor," 38 houses, 1 well. At 3 m. 2½ f. "Hora," 56 houses, 1 well.



No. 99 .- ROUTE from "DHUTOORIA" to "GUNJ BASODA," and "SIEW" and "GURLA."

Division or De- scription	Nearest Civil Au-	Names of Places.	Sta	ges.	Dista	necs.	Road and Soil.	Water.	Supplies,	Remarks.
of Terri- tory.	thority.		М.	F.	М.	F.				
	Seh re.'	"Dnutooria" to	10	23	* 1		Cart track, over black soil.	Abundant	From 8 shops	125 houses; encamping ground N. of village. At 4 m. 3 f. pass "Peepuldha," 125 houses, water from wells and nulla. At 8 m. 4 f. pass "Beenuja," 80 houses, water from 4 wells and nulla.
Scindia	Poit Legen a	"Gunj Basoda" Total Miles		014	26	3	Ditto	Ditto	Abundant	A small town; encamping ground on S. side. At 4 m. \(\frac{1}{2}\)f. cross "Bhan" river, banks easy, ford sandy clay, and wide, fordable a day or so after rain. At \(\frac{5}{2}\)m. \(\frac{1}{2}\)f. "Gurla," '140 houses, 1 shop, abundant water. At 8 m. \(\frac{1}{2}\)f. cross "Betwa" river by a ford with sand and rock bottom and large rolling stones, fordable in October. At \(\frac{5}{2}\)m. \(\frac{6}{2}\)f. pass "Gumakur," 140 houses, 2 shops, water from wells and nulla.





No. 100 .- ROUTE from "RAISEEN" to "SHUMSHABAD," vid "BHILSA" and "PEEPULKHEIRA."

Division or De- scription	Nearest Civil Au-	NAMES OF PLACES.	Stag	es.	Distr	inces.	Road and Seil.	Water.	Supplies.	Remarks.
of Terri- tory	thority.		M.	F.	M.	F.				
Broum of "Bhopaid"		"Raiseen" to "Bhil-	14	1 }			Cart track, over mixed soil.	Abundant	Abundant	A large open town; encamping ground near travellers' bungalow, on the E. side. At 5 m. 7½ f. cross "Bawul" river, 33 yards wide, bed muddy, banks high, fordable 1 day after heavy rain. At 9 m. "Alumpoor," 1 f. right of the road, 30 houses, water from 2 wells. At 10 m. 5½ f. "Sotia," 25 houses, 1 shop, water from 2 wells.
	al Ag ni at "Schore,"	"Peppulkhera"	14	11	28	3	Road and soil as above.	Abundant, from 8 wells and tank.	15 shops	125 houses; encamping ground N. of village. At 1 m. 2 f. cross "Betwa" river, 1 f. wide, bed sandy, and rocky, fordable in October, banks easy. At 1 m. 63 f. cross "Bess" river, 160 yards wide, bed sandy and rocky, fordable a day or so after heavy rain. At 4 m. 2 f. "Bagree." 30 houses, 1 well. At 9 m. cross "Soowadra" river, 30 yards wide, bed sandy, banks high, fordable 2 hours after heavy rain.
SCINDIA MAHARAI.	P litical	"Віснія"	8	54	37	03	Cart track, over black soil.	Abundant, from wells and nulla.	5 shops	250 houses; encamping ground S. of village. At 4 m. 33 f. cross "Bhan" river, 100 yards wide, bed saudy, banks high, fordable 3 days after heavy rain.
Scinbi		"Shumshadad"	6	21	43	33	Cart track	Abundant, from "Sopun" nulls	Abundant, from 8 shops	185 houses; encamping ground S. of village. At 4\frac{3}{4} f. cross "Gomte" river, 33 yards wide, hed sandy, banks easy, fordable a day or so after heavy rain. At 6 m. 1\frac{1}{4} f. cross "Sopun" nulla, 15 yards wide, hed sandy, banks easy, fordable a day or so after heavy rain.
- 4		Total Miles	**		43	3 2				Of 50 after heavy fain.



No. 101.—ROUTE from "RAISEEN" to GUNJ BASODA," vid "AUDIA."

Division or De- scription	Nearest Civil Au-	Names of Places.	Sta	ges.	Dista	nces.	Road and Soil.	Water.	Supplies.	Remarks.
of Terri- tory.	thority.		M.	* F.	M.	F.				
		"RAISEEN" TO "BHIL- SA" (See Route No. 100.)		1 1/3						
Вкесм ог "Виогл."	Political Agen at " schore.	Audia".,	14	74	29	02	Cart track, over black soil.	Abundant, from 4 wells, and a nulla		60 houses; encamping ground E. of village. At 7 m. 3\frac{1}{2} f. cross "Newou" river, 160 yards wide, bed sandy, banks easy, fordable 4 days after heavy rain. At 8 m. 5\frac{3}{2} f. "Soomair" 30 houses, 2 shops, 2 wells, had "Gurkutoo" river. At 9 m. 2\frac{1}{4} f. cross "Gurkutoo" river, 25 yards wide, hed sandy, and banks easy, fordable a few hours after heavy rain. At 11 m. 5\frac{1}{4} f. "Goolab Gunj," 50 houses, water from 2 wells and unlla. At 12 m. 5\frac{1}{4} f. "Yerun," 30 houses, water from 3 wells and a nulla.
	P4	"Gunj Basoda"	9	0	38	0	Country road, and soil as above.	Abundant	Abundant	A small town; encamping ground S. of village. At 4 m. 1 f. "Bhudassa," 30 houses, water from 3 wells and a nulla. At 7 m. 4 f. "Puchma,"
		Total Miles			38	0	EN BESTERNING	· · · · · · · ·	NAME OF TAXABLE	60 houses, water from 2 wells and nulla.



No. 102 .- ROUTE from "BHILSA" to "GURREE," via "AMEDPOOR."

Division r D scription of Territory.	Numreet Civil Authority.	Names of Places-	Sta M.	ges.	Dista	mces.	Road and Soil.	Water.	Supplies.	Remarks.
The same of	n.	"BHILSA" TO "AMED-	13	31			Cart track, over black	Water from wells "Oendia" river.	Supplies from 10 shops.	150 houses; encamping ground N. of village. At 6 m. 24 f. pars "Kuchwa." 60 houses, water from 4 wells and nulla. At 10 m. 74 f. cross "Newou" river, 40 vards broad, bed sandy, banks easy, fordable a day or so after heavy rain.
Seindla	Political Agen a	"Gurree"	10	21/4	23	53	Road as above; mixed soil.	Abundant	Moderate	bed sandy, banks difficult, fordable 6 hours after heavy rain. At 3 m. 21 f. pass "Khejra," 25 houses, water from 4 wells and nulla. At 3 m. 64 f. pass "Chandpoor," 30 houses, water from 5 wells and nulla. At 4 m. 7½ f. cross "Oondia' river, 65 yards broad, bed sandy, banks easy, fordable 4 hours after heavy rain. At 7 m. 1¼ f. ascend a difficult ghaut.
		Total Miles		14	23	53				



No. 103.—ROUTE from "GUNJ BASODA" to "GARISPOOR," vid "DUFFRAEE."

Division or De- scription	Nearest Civil Au-	Names of Places.	Sta	ges.	Distu	nces.	Road and Soil.	Water.	Supplies.	Remarks.
of Terri- tory.	thority.		M.	P.	М.	F.				
	Schor	"Gunj Basoda" to "Burkhera."	8	0			Cart track, over black soil.	Water from 2 wells and "Kewton" river.	None	30 houses; encamping ground N. of village. At 3½ f. pass "Palasree" river, 10 yards broad, bed sandy, banks easy, fordable 2 hours after heavy rain. At 3 m. 6. f. pass "Moondra," 30 housea, water from 2 wells and nulla. At 7 m. 1½ f. pass "Bussuria," 40 houses, water from 2 wells and nulla. At 7 m. 3 f. cross "Belee" river, 20 feet broad, bed muddy, banks high, fordable 3 hours after heavy rain.
SCINDSA	Political Agent at "	" Garispoor" Total Miles	9		17	43	Cart track, over mixed soil,	Abundant	Abundant	352 bouses; encamping ground near travellers' bungalow. At 1 m. 6½ f. cross "Kewton" river, 85 fect broad, bed sandy, banks high, fordable 2 hours after heavy rain. At 2 m. 6 f. pass "Bedwarra," 25 houses, water from wells and "Kewton" river. At 4 m. 7 f. pass "Dellakheree," 25 houses, water from 3 wells and a nulla and tank. At 5 m. 2½ f. pass "Goolawree," 1½ f. left of the road 40 houses, 1 shop, water from 6 wells and tank.



No. 104.-ROUTE from "RAISEEN" to "GURREE," vid "NURWUR."

-	1									The state of the s
Division or De- scription or Terri- tory.	Nearest	NAMPS OF PLACES,	Sta	ges.	Dist.	ances.	Road und Soil.	Water.	Supplies.	Rewarks
BEGUN O. "BHOFAL."	ical Ag n at "Schore,"	"RAISEEN" TO "NUB- WI"." GURREE		21	26	0}	Cleared cart road, over mixed soil, from "Ras- seen" to "Narwur." Country cart road, over mixed soil.	and tank-	6 shops	50 houses, water from 2 wells and nulla. At \(\frac{1}{2}\)\epsilon pass casy ghaut. At 10 m. \(3\frac{1}{2}\)\epsilon pass \(\frac{1}{2}\)\epsilon houses, water from 4 wells and tank. A large village; encamping ground to the N. At \(3\)\(m, 1\)\end{and} and at \(5\)\(m, 3\)\epsilon\(\frac{1}{2}\)\epsilon\(\frac{1}{2}\)\end{and} to m. \(3\)\epsilon\(\frac{1}{2}\)\end{and} to m. \(3\)\epsilon\(\frac{1}{2}\)\end{and} to some vivers, banks
	Politic	Total Miles			26	01	Organia di		•	and bed easy, fordable a few hours after rain. At 9 m. 5 f. ascend an easy ghaut.

Als 105 DOITED dam a DECRIT FIRE AN A.

No. 105 .-- ROUTE from "PEEPULKHERA" to "GUNJ BASODA," vid "GURLA."

Division or De- scription	Nearest Civil Au-	NAMES OF PLACES.	Sta	ges.	Dista	nces.	Boad and Soil.	Water.	Supplies.	Remarks.
of Terri- tory.	thority.		M.	F.	M.	F.				ALAM ANI
Scindla.	at " S. ore."	"PEEPULKHERA" TO "GURLA."	11	4		. •	Cart track, over black soil.	Water from 6 wells and tank.	Moderate supplies from 2 shops.	140 houses; encamping ground N. E. of village At pass "Bewchee," 30 houses, water fron 4 wells and nulla. At 3 m. f. pass "Amda nuggur," 140 houses, water from 6 wells and nulla. At 6 m. 6 f. pass "Doparria," 50 houses water from "Bhaw" river. At 8 m. 5 f. pas "Hunotia," 160 houses, 2 shops, water from wells and "Bhaw" river.
	Political Agen	"Gunj Basoda"	10	33	21	74	Cart track, over mixed soil.	Abundant	Abundant	A large town; encamping ground S. of town. A 3 m. 2 f. pass "Betwa" river, bed heavy an rocky, with rolling stones, banks easy, fordable i October. At 5 m. 6 f. pass "Gumakur," 14 houses, 2 shops, water from S wells and nulla.
		Total Miles			21	73				



No. 106 .- ROUTE from "BUNDRAOTA" to "GUNJ BASODA," vid "SIMAHEE" and "OODEYPOOR."

		And the Party of t			31					
Division or De- scription of Terri- tory.	Nearest Civil Au- thority.	Names of Places.	Sta	ges.	Dista M.	nces.	Road and Soil.	Water.	Supplies.	Humangs.
SCINDIA.	gent at "Schore."	"BUNDRAOTA" TO "OODEYFOOR."	16	0\$			Soil mixed ; road, a cart track.	Abundant	Bazaar, 5 shops.	A large village (now partly in ruins); encamping ground to the E. and W. sides of village. At 7½ f. cross "Raintee" river, rocky ford, fordable one hour after rain,—pass several villages in this march. At 9 m. 2½ f. "Burra Goodawal," 50 houses, 2 wells. At 13 m. 4½ f. cross "Khanhay" river by a sandy ford, banks high, fordable 1 day after heavy rain.
	Politica A	"Gunj Basoda" Total Miles			25	1.3	Mixed soil; good car track, with thick low jungle in places.	Ditto	Abundant	Small town; encamping ground to the N. S. and W. sides of town. At 1 m. 1½ f. cross "Karotun river, banks high bed sandy, 66 yards wide, fordable 2 days after heavy rain. At 2 m. 1½ f. pass "Soonaree," 50 houses, and 3 wells.



No. 107.—ROUTE from "KORWAEE" to "OODEYOOR."

or De Nearest		Sta	gca	Dista	ances.	Road and Soil.	Water.	Supplies.	
of Terri- tory.		M.	F.	М.	F.	1		e appace.	Remarks.
Scindla	"KOORWAIE" TO "OODEVPOOR." Total Miles		7	15	7	Mixed soil; rough cart	Abundant	Bazaar, 5 shops.	A large village (now partly in ruins); encamping ground to the E. and W. sides of village. At 9 m. 5½ f. "Secuota," 40 houses, and nulla about 4 f. to the right. At 10 m. 7½ f. pass "Koolhar," 150 houses, 3 shops, 2 wells. At 13 m. 1½ f. cross "Khanbay" river, banks high, bed sandy and rocky, 61 yards wide, fordable 1 day after heavy rain. At 13 m. 1½ f. pass "Jheeleepoor," 60 houses, 3 wells.

clxi



No. 108 .- ROUTE from "GUNJ BASODA" to "RAATGURH," vid "TEONDA."

Division	Meanst		Sta	iges.	Dista	nces.		Water.	Supplies.	Remarks.
of Terri- tory	Civil Au- thority.	Names of Places.	M.	F.	31.	F.	Road and Soil.	Water.	Supplies.	
OC N DI	Agent at "Schore."	"GUNJ BASODA" TO	9 11	01			Cart track, over mixed soil; country covered with thick jungle and hilly.	well and "Sin"	scanty.	56 houses; encamping ground E. of illac At 5 m. 3½ f. "Kukrowdo" 50 houses, and 2 wells. At 6 1½ f. cross "Kewtun ing, bed sandy, banks high, 36 vards wide, fordable a day after heavy rain. At 8 m. 2½ f. cross the "Sin" river, crossing good, bed sandy, 30 yards wide hanks low, fordable a day after heavy rain.
	Political Ag	"TEONDA"	. 7	6	18	7:	Road as before	Abundant, from well and a tank	4 shops	140 houses, encamping ground N. E. of ville. At * m. 6 f. "Guttchra, Doors, and a well. At 4 m. 1½ f. "Sagonee," 2 f. right. At 6 m. 71 f. "Russoolpoor," 124 houses, 7 shops, 6 wells and 3 tanks.
Вянти	C mmissione at "S u cr."	"RAATGURH"	. 14	2	3 33	2	Cart track; soil black country partly open.		Abundant, from several shops.	A small town, with a strong hill fort; encamping ground near travellers' buugalow. At 6, f. cross "Bugroo" river, good crossing, stream dry in the hot weather, bed saudy, banks high, 30 yards wide, fordable 3 hours after heavy rain. At 4 m. 4½ f. "Semra," 39 houses, and 2 wells, cross "Babna" river close to "Gurra," bed sandy and rocky, crossing good, 55 yards wide, banks high, fordable 2 days after heavy rain.
		Total Miles			33	2				



No. 100 .- ROUTE from "BANDRAOTA" to "GARRISPOOR," via "PUTTAREE" and "TEONDA."

Division or De- scription of Terri-	Nearest Civil Au-	NAMES OF PLACES.	Sta	ges.	Dist	ances.	Road and Soil.	Water.	Supplies.	Remarks.
or rein-	thortt		M.	F.	M.	F.				ALC. MAKAB.
Hra Henne Secunder Broum of	Seliore."	PUTTAREE.	9		••	*	Cart track; soil black; country covered with low jungle in some places.	water and 2 tanks.	10 sliops	325 houses; encamping ground W. of village. At 7½ f. cross "Renter" nulla, bed rocky and banks high. At 1 m. 4½ Kukrowiee," 23 houses, and a well. At 2 m. 4½ f. "Seemarghaon," 25 houses, and 3 wells. At 4 m. "Bug goda." At 7 m. 2 f. "Chupparo," 50 houses, and 4 wells.
SCITULA	ol gen at	"TEONDA"			18	12	Cart track; soil black: country open and cultivated.	7 wells of good water and a tank.	Moderate, 4 shops	140 houses: encamping ground N. E. of village. At 3\frac{1}{4}f. "Burro," 50 houses, and 2 wells. At 4 m. 2\frac{3}{4}f. "Soomair," 40 houses, 2 wells and a nulla. At 5 m. 7\frac{1}{4}f. "Bagrode," 25 houses, and a well.
	Political	" Garrispoor" : Total Miles			30	13	Cart track; soil mixed; country covered with thick jungle.	Abundant, from wells and tanks.	Abundant, from 15 shops.	A large village; encamping ground near travellers' bungalow. At 5 m. 1\frac{3}{2} f. cross "Sin" river, bed rocky, 30 yards wide, banks high, good ford, fordable 1 day after heavy rain. At 8 m. 6\frac{1}{4} f. "Unwye," 57 houses, 2 shops, 1 well and a tank.



No. 110 .- ROUTE from "AGRA-BURKHERA" to "SERONGE," vid "TONKRA" and "ROOSIA."

Division or De- scription	Nearest Civil Au-	NAMES OF PLACES.	Sta	Sea.	Dist	ances.	Road and Soil.	Waler.	Supplies.	Remarks.
of Terri-	thority.	•	М.	P.	М.	F.				
5.	at Schore	"AGRA-BURKHERA" TO "ROOSIA."	11	27	49	-	Cart track; country mostly thick jungle.	2 wells	2 shops	70 houses; encamping ground to the N. E. A. $2\frac{1}{4}f$ cross "Sugud" river, banks easy, bed gravelly. 88 yards wide, fordable 1 day after heavy rain At 3 m. 61 f. "Tonkra," 39 houses, 4 shops, and 1 well. At 4 m. 63 f. "Sojnah," 31 houses, 2 wells. At 6 m. 3 f. "Burkhera," 17 houses, 1 well.
Tonk	1 44	"SERONGE" Total Miles			18	612	above, with thin low jungle; country un- dulating.	numerous wells.		Town; encamping ground to the N. E. unde mangoe trees. At 1 m. 72 f. pass "Toree Bug grode," 16 houses, 4 wells. At 5 m. 5½ f. cros "Kaithun" river, banks high, bed sandy, 4 yards wide, fordable 2 hours after heavy rain At 6 m. 3½ f. recross the "Kaithun" river bank easy, bed sandy, 33 yards wide, fordable a few hours after heavy rain.

No. 111.—ROUTE from "SERONGE" to "JEERAPOOR," via "EEMLANEE" and "SUTPARA."

scription Civi	Nearest Civil Au- thority.	Names of Places.	Stages.		ges. Distances.		Road and soil.	Water,	Supplies.	
			М.	F.	M.	F.				Remarks.
TONK."	n at ' Seh	"SERONGE" TO "EM-	8		15	12	Tolerable cart track; country open and undulating. Mixed oil; road above; country or ed with thick low jungle.	1 well and river		100 houses; encamping ground to the S. W. At 2 m. 7; pass well and pageda. At 5 m. 5 f. cross "Nursin" river, banks easy, bed muddy. 26 yards wide, and a flying bridge in the rains. 13 houses; encamping ground to the W., but confined. At 2 m. 0 f. pass "Khowat," 30 houses, and 1 well. At 6 m. 2 f. pass "Sutpara," 53 houses, 4 shops, and 5 wells.



No. 112.—ROUTE from "GUNJ BASODA" to "SERONGE," via "HURGUNAKHEREE."

or De- cription of Terri-	Nearest Civil Au- thority.	Names of Places.	Stag	res.	Dista	nces.	Rord and Soil.	Water.	Supplies.	Remarks.
tory.	thoras,		М.	F.	м.	F.)	RPMARKS.
Scinnia	"S hore	"Guns Basoda" to "Hurgunakheree."	- 8	53		•	Back track, with thick low jungle.	4 wells	Scanty	30 houses; encamping ground to the N. At; pass pagods and well. At 1 m. 71 f. c. "Betwa" river, banks high, bed rocky and sar 287 yards wide, one boat in the rains. At 5 a 4 pass "Furrode," 40 houses, 1 shop, 2 wells; a brauches off from this village to "Mullahargur
ž.	Agen .,	"Венека"	8	21	17	01	Black soil; good cart; track; country open	3 wells	Scanty, 2 shops.	94 houses; encamping ground good to the Willage. At 1 m. 7 f. pass a well. At 2 m. pass "Asutt," 28 houses, a well and a shop 1 to the right. At 4 m. 5 ² f. pass "Mehmoo
"Tork"	Political									75 houses, 2 wells. At 5 m. 4 f pass "Ooghi 90 houses, 2 shops, 2 wells. At 6 m. 33 f c "Nurain" river, banks easy, bed gravelly, 30 y. wide, fordable a few hours after heavy rain.
		Seronge	6	73 5	23	7±	Colerable cart track, over the oil op n d undulating.	Abundant	Abundant, from Bazaar	Considerable town; encamping ground to the N At 1 m. 3½ f. pass a well. At 3 = 6½ f. 1 "Amadhana," 30 houses, 3 wells. At 4 7½ f. cross "Juwaree" river, banks easy, gravelly, 23 yards wide, fordable a few hours a
		Total Miles		. 2	23	73				heavy rain.

No. 113.—ROUTE from "GUNJ BASODA" to "MULLAHARGURH," via "BEESUNPOOR" and "BHOWRASA."

scription Civil	Nearest	Names of Places,	Ste	Stages.		spees.	Road and Soil.	Water.	Supplies.	Remarks.
	thosity.		М.	F.	M.	F.		77 (810.28	pehhtres.	REMARKS.
	hore."	"Basoda" to "Bresun- poor."	15	0		**	Tolerable cart track, over black soil, with thick low jungle-	2 wells and "Nurain" river.	2 shops	50 houses; encamping ground to the N. W. o village. At 7 f. pass well and pagoda A 1 m. 7½ f. cross "Betwa" river by "Gunj Ghaut, banks heavy, bed rocky and sandy, 287 yard wide, fordable some days after heavy rain, on boat in the rams. At 5 m. 4½ f. pass "Jarrode," 40 houses, 1 shop, 2 wells and a nulla. At 7 m. 3 f. pass "Rajdoo," 50 houses, 1 shop, 2 wells At 7 m. 4½ f. pass "Billadhana," 40 houses
Service	Politica Agent at "-h	"Buowrasa"	7	74	22	71	Tolerable eart track, over black soil; thick word jung e on both sides of the road, the greater part of the way.	"Betwa."	Moderate,	4 wells. At 11 m. 1 f. pass "Museedpoor, 24 houses, 2 shops, 1 well. A large village (now chiefly in ruins), 200 houses encamping ground to the S. of village. At 1 cross "Nurain" river, right bank high, had sandy 110 yards wide, fordable 2 days after heavy rait 1 m. 7 f. pass "Rosun Peepuria." 35 houses and river "Nurain."
8		Total Miles		- 14	33	5	Black and mixed soil; tolerably good cart roil; country open plain.		Moderate bazaar, with 5 shops.	A large village (now in ruins) and a "Gurhee encamping ground to the E. At 2 m. 7\frac{3}{2} f. cro "Bunnee" river, banks high, bed rocky and sand 55 yards wide, fordable 2 days after heavy rai At 4 m. 4\frac{1}{2} f. pass "Nawookoond," 40 house i well. At 6 m. 7\frac{1}{2} f. cross a large nulla, band easy, bed muddy, 14 yards wide, fordable an hou or two after heavy rain. At 8 m. 7\frac{1}{2} f. pas "Dadoora," 20 houses, 2 wells.





No. 114.—ROUTE from "SERONGE" to "BHABSONE," via "BHOWROSA."

-			-	-		/				
Division or De-	Nearest Civil Au-	NAMES OF PLACES	Stages		True:	ances-	Road and Soil,	Water.	Supplies.	Remarks.
of lerrity.	thority.		М.	P.	М.	F.				
Tonk"	Seho	"Seronge" to "Khoo- Jah."	14	0			Tolerably good cart track, over mixed soil; country open.		Moderate, 8 shops.	75 houses; encamping ground to the E. of village. At 2 m. 7 to pass 'Bugrodah,' 200 houses, 2 shops, and a well. At 8 m. 6 to pass "Schulpoor," 50 houses, 3 shops, 1 well. At 12 m. 3 to pass "Koolwah." 40 houses, 1 shop, 2 wells.
BRITISH "SCINDIA" "TONK."	t I ol icai	"Bnowrosma",	7	. 4 <u>‡</u>	21	4½	As above	2 wells, and river "Betwa-"	Moderate, 3 shops.	A large village (now in ruins), 200 houses; encamping ground to the S. of village. At 3 m. 1½ f. "Madokheree," 30 houses, 1 well, 2 f. to the left. At 4 m. 5¼ f. pass well of good water.
Baitish	Politica' Agent Saugo	"Bhabsone" Total Miles		54		2	About 2 m. of the road impracticable for carts; country open.		Scanty	8 huts; encamping ground to the N. W., but confined. At 2 m. 5 f. cross "Betwa river by "Peepuree" ghaut, banks heavy, bed rocky, ford good, 276 yards wide, and a boat at "Mahadew" ghaut in the rains. At 4 m. 3\frac{3}{2} f. pass "Buraitah," 60 houses, 2 wells, about 4 f. to the right. At 8 m. 3\frac{1}{2} f. cross "Raintee" river, banks high, bed rocky, 83 yards wide, fordable a day after heavy rain. At 10 m. 5\frac{1}{2} f. pass "Yairun," 125 houses, 3 shops, and river "Bina."



No. 115 .- ROUTE from "SERONGE" to "MULLAHARGURH," via "DEYPUNAKHERA."

Division or 1)e- scription	Nearest Civil Au-	NAMES OF PLACES.	Stag	Stages.		es. Distances.		nces.	Road and Soil,	Water.	Supplies.	Remarks.
of Term- th	thority.		м.	F.	м.	F.						
" Tonk,"	at "Snore"	"SERONGE" TO "DEY- PUNAKHERA."	12	43		:	Soil black; cart track; country open.	2 wells	10 shops	175 houses; encamping ground to the N. E. At 6 m. 0 ½ f. pass "Chatsholee," 75 houses, 1 shop, 1 well. and river "Kaithun," cross "Kaithun" river, right bank high, bed sandy, fordable a few hours after heavy rain. At 7 m. 1 ½ f. "Mhowakhera," 50 houses, and a nulla. At 8 m. 4 ½ f. pass "Nuggur," 75 houses, 2 shops, 4 wells. At 8 m. 6 ½ f. cross "Baigmuttee" river, right bank high, bed sandy, 32 yards wide, fordable a few hours after heavy rain.		
SCENDIA	Political Agent	"Вимоопіа" (Снаит).	8	71	21	41	Soil black; rough cart track; country covered with thick low jungle.		Scanty	60 houses; encamping ground to the N. E. At 2 f. cross "Baigmuttee" river, banks easy, bed sandy, 48 yards wide, fordable a few hours after rain. At 4 m. 1 f. "Daingra," 50 houses, 1 well 1 f. to the left. At 5 m. 0 f. pass "Kurria," 75 houses, 3 shops, 1 well. At 8 m. 6 f. cross "Kaithuu" river, banks high, bed sandy aud rocky, 66 yards wide, fordable several days after rain.		
		"MULLAHARGURH"	8	1,	29	2.3	Soil black; cart track; country partly cover- with thick low		Bazaar, 5 shops	A large village (now in ruins), and a Gurhee; encamping ground to the E. At 2 m. 64 f. pass "Luptora," 40 houses, I well.		
-		Total Miles	P4-		2,9	54			LANGE OF THE PARTY	Seposis, 30 monaco, 1 west.		



No. 116.—ROUTE from "MOGUL SURAYE" to "MULLAHARGURH," via "DEYPUNAKHERA." and GHAUT "BUMOORIA."

Division or Do- scription	Nearest Civil Au-	Names of Places.	Stages.		Distances.		Road and Soil.	Water.	Supplies.	Remarks.
of Terri- tory.	thority.	MARRO OF THEOREM	M.	P.	м.	P.				
er onk	"Schore."	"Mogue Suraye" to "Devpunakhera."	13	91			Cart track; passes throug hills, over mixed soil; country covered with thick law jungle.		10 shops	175 houses; encamping ground to the N. E. At 1 m. 5\frac{1}{4} f. cross low range of hills; thin low jungle on the ghaut. At 2 m. 5 f. pass "Bhookree, 20 houses and springs. At 6 m. 3\frac{1}{4} f. pass "Peykolee," 30 houses, 1 shop, 1 well. At 8 m. 2\frac{1}{4} f. pass "Gurainta;" 200 houses, 7 shops, 4 wells and river "Baigmuttee." At 12 m. pass well of good water.
Servoia	Political Agent at 1841	GHAUT "BUMOORIA"	8	71	22	24	Soil black; rough car trick; country covered with thick low jungle	1	Scanty	sandy, 48 yards wide, fordable some hours after heavy rain. At 4 m. 1½ f. pass "Daingra," 50 houses, 1 well, 1 f. to the left. At 5 m. ½ f. pass "Kurruya," 75 houses, 3 shops, 1 well. At 8 m. 6½ f. cross "Kaithun" river, banks heavy, bed sandy and rocky, 66 yards wide, fordable several days after rain.
		"MULLAHARGHUR"	8	1	30	3	Cart track, over black soil; country partly covered with thick lovering in give part open an	y w	5 shops and ba zaar.	A large village (now in ruins) and "Gurhee;" encamping ground to the E. At 2 m. 6½ f. pass "Luptorab." 40 houses, 1 well. At 3 m. 6½ f. pass "Bheeana," 25 houses, 1 well.
		Total Miles	1		30	3				



No. 117-ROUTE from "OODEYPOOR" to "SERONGE," and "KURWAYE," "OOGHUR," and "DHEYREE."

Division or Description of Territory.	Nearest Civil Au-	Names of Places.	Stages.		Distances.		. Road and Soil	Water.	Supplies.	Remanns.
	thority.		М.	F,	M.	F.				
"KODRWAEL"	h re.	"Oodeypoor" to "Kurwaye."	7	54			Soil mixed; cart track, through thick low jungle.	4 wells	9 shops	A large village and "Gurree;" encamping ground to the S. At 6\frac{1}{2} f. cross "Kaiotun" river, banks high, hed saudy, fordable 2 days after heavy rain, 78 yards wide. At 2 m. 2\frac{1}{4} f. pass "Bhatnee," 100 houses, 3 shops, 2 wells about 2\frac{1}{2} f. to the left. At 5 m. 3 f. cross "Betwa" river by the "Raj" ghaut, banks high, bed sandy, 200 yards wide, fordable 15 days after heavy rain.
	Political Agen at "Schore."	"DHEYREE"	13	4	21	14	Soil mixed; road as above, partly through thick low jungle.		2 shops	
"CONE."	a.	"Seronge"	6	71	28	01	Cart track, over black soil; country open and undulating.		Abundant, from bazaar.	A considerable town; encamping ground to the N. E. At 3 m. 6 f. pass "Amadhana," 30 houses, 3 wells. At 4 m. 74 f. cross "Guwarce" river, banks easy, bed gravelly, 23 yards wide, fordable a few hours after heavy rain.



GL

BOMBAY:

PRINTED AT THE EDUCATION SOCIETY'S PRESS, BYCUELA.



